


# Vastukala Consultants (I) Pvt. Ltd.

# Valuation Report of the Immovable Property



#### **Details of the property under consideration:**

Name of Owner: Mr. Sudesh Suresh Bhatkar & Mrs. Neeta Sudesh Bhatkar

Residential Flat No. 612, 6th Floor, "The Prabha Vinayak Co-Op. Hsg. Soc. Ltd.", Plot No. 1095, TPS IV, New Prabhadevi Road, Village - Lower Parel Division, Taluka - Mumbai, District - Mumbai Main, PIN - 400 025, State - Maharashtra, Country - India.

Latitude Longitude: 19°0'48.5"N 72°49'39.0"E

## **Intended User:**

## **Cosmos Bank**

**Dadar Branch** 

Horizon Bldg.,1st Floor, Ranade Road & Gokhale Road, Dadar (West), Mumbai -400 028, State - Maharashtra, Country - India.



#### Our Pan India Presence at:

Nanded Mumbai

Aurangabad
Pune

Thane Nashik

Ahmedabad Opelhi NCR

Rajkot


💡 Raipur Jaipur

#### Regd. Office

B1-001, U/B Floor, BOOMERANG, Chandivali Farm Road, Powai, Andheri East, Mumbai: 400072, (M.S), India

🚩 mumbai@vastukala.co.in

+91 2247495919





## Vastukala Consultants (I) Pvt. Ltd.

Page 2 of 20

Vastu/Mumbai/03/2025/014945/2311075 18/16-272-PRBS

Date: 18.03.2025

## **VALUATION OPINION REPORT**

This is to certify that the property bearing Residential Flat No. 612, 6<sup>th</sup> Floor, **"The Prabha Vinayak Co-Op. Hsg. Soc. Ltd."**, Plot No. 1095, TPS IV, New Prabhadevi Road, Village - Lower Parel Division, Taluka - Mumbai, District - Mumbai Main, PIN - 400 025, State - Maharashtra, Country - India belongs to **Mr. Sudesh Suresh Bhatkar & Mrs. Neeta Sudesh Bhatkar**.

Boundaries of the property

North : Krypton Tower

South : Sapna Apartment

East : New Prabhadevi Road

West : Riddhi's Piano & Keyboard School

Considering various parameters recorded, existing economic scenario, and the information that is available with reference to the development of neighbourhood and method selected for valuation, we are of the opinion that, the property premises can be assessed for this particular purpose at ₹ 83,45,880.00 (Rupees Eighty Three Lakhs Forty Five Thousands Eight Hundred And Eighty Only).

The valuation of the property is based on the documents produced by the concern. Legal aspects have not been taken into considerations while preparing this report.

Hence certified

For VASTUKALA CONSULTANTS (I) PVT. LTD.

Director Auth. Sign.



#### Manoj Chalikwar

Govt. Reg. Valuer Chartered Engineer (India) Reg. No. IBBI/RV/07/2018/10366

Cosmos Bank Empanelment No.: HO/Credit/87/2022-23

💡 Aurangabad 🛛 🦓 Pune

Encl.: Valuation report



#### Our Pan India Presence at:

NandedMumbai

♥ Thane♥ Nashik

🖓 Ahmedabad 💡 Delhi NCR

RajkotIndore

Raipur Jaipur

#### Regd. Office

B1-001, U/B Floor, BOOMERANG, Chandivali Farm Road, Powai, Andheri East, **Mumbai**: 400072, (M.S), India

+91 2247495919

mumbai@vastukala.co.in

www.vastukala.co.in

Residential Flat No. 612, 6<sup>th</sup> Floor, **"The Prabha Vinayak Co-Op. Hsg. Soc. Ltd."**, Plot No. 1095, TPS IV, New Prabhadevi Road, Village - Lower Parel Division, Taluka - Mumbai, District - Mumbai Main, PIN - 400 025, State - Maharashtra, Country -

<u>India</u>

Form 0-1

(See Rule 8 D)

REPORT OF VALUATION OF IMMOVABLE PROPERTY (OTHER THAN AGRICULTURAL LANDS, PLANTATIONS, FORESTS, MINES AND QUARRIES)

#### **GENERAL**:

1	Purpose for which the valuation is made	To assess Fair Market Value as on 18.03.2025 for Bank Loan Purpose.
1	Date of inspection	17.03.2025
3	Name of the owner / owners	Mr. Sudesh Suresh Bhatkar & Mrs. Neeta Sudesh Bhatkar
4	If the property is under joint ownership / co-ownership, share of each such owner. Are the shares undivided?	Joint Ownership Details of ownership share is not available
5	Brief description of the property	Address: Residential Flat No. 612, 6 <sup>th</sup> Floor, "The Prabha Vinayak Co-Op. Hsg. Soc. Ltd.", Plot No. 1095, TPS IV, New Prabhadevi Road, Village - Lower Parel Division, Taluka - Mumbai, District - Mumbai Main, PIN - 400 025, State - Maharashtra, Country - India.  Contact Person: Mrs. Neeta Sudesh Bhatkar (Owner) Contact No. 7506500550
6	Location, Street, ward no	New Prabhadevi Road Village - Lower Parel Division, District - Mumbai Main
7	Survey / Plot No. of land	CTS No - 1083 of Village - Lower Parel Division, Plot No - 1095, TPS IV
8	Is the property situated in residential/ commercial/ mixed area/ Residential area?	Residential Area
9	Classification of locality-high class/ middle class/poor class	Middle Class
10	Proximity to civic amenities like schools, Hospitals, Units, market, cinemas etc.	All the amenities are available in the vicinity
11	Means and proximity to surface communication by which the locality is served	Served by Buses, Taxies, Auto and Private Cars
	LAND	





12	Area of Unit supported by documentary proof. Shape, dimension and physical features	Carpet Area in Sq. Ft. = 478.42 (Area as per Site measurement) Carpet Area in Sq. Ft. = 225.00 (Area As Per Agreement for sale)  Built Up Area in Sq. Ft. = 270.00 (Carpet Area + 20%)
13	Roads, Streets or lanes on which the land is abutting	Village - Lower Parel Division, Taluka - Mumbai, District - Mumbai Main, Pin - PIN - 400 025
14	If freehold or leasehold land	Free Hold.
15	If leasehold, the name of Lessor/lessee, nature of lease, date of commencement and termination of lease and terms of renewal of lease.  (i) Initial Premium  (ii) Ground Rent payable per annum  (iii) Unearned increased payable to the Lessor in the event of sale or transfer	N.A.
16	Is there any restriction covenant in regard to use of land? If so, attach a copy of the covenant.	As per documents
17	Are there any agreements of easements? If so, attach a copy of the covenant	Information not available
18	Does the land fall in an area included in any Town Planning Scheme or any Development Plan of Government or any statutory body? If so, give Particulars.	Information not available
19	Has any contribution been made towards development or is any demand for such contribution still outstanding?	Information not available
20	Has the whole or part of the land been notified for acquisition by government or any statutory body? Give date of the notification.	No
	Attach a dimensioned site plan	N.A.
	IMPROVEMENTS	
22	Attach plans and elevations of all structures standing on the land and a lay-out plan.	Information not available
23	Furnish technical details of the building on a separate sheet (The Annexure to this form may be used)	Attached
24	Is the building owner occupied/ tenanted/ both?	Owner Occupied - Mr. Sudesh Suresh Bhatkar & Mrs. Neeta Sudesh Bhatkar
	If the property owner occupied, specify portion and extent of area under owner-occupation	Fully Owner Occupied





25		s the Floor Space Index permissible and tage actually utilized?	Floor Space Index permissible - As per MCGM norms Percentage actually utilized – Details not available
26	RENTS	S	
	(i)	Names of tenants/ lessees/ licensees, etc	Owner Occupied - Mr. Sudesh Suresh Bhatkar & Mrs. Neeta Sudesh Bhatkar
	(ii)	Portions in their occupation	Fully Owner Occupied
	(iii)	Monthly or annual rent/compensation/license fee, etc. paid by each	17,800.00 (Expected rental income per month)
	(iv)	Gross amount received for the whole property	N.A.
27		y of the occupants related to, or close to ss associates of the owner?	Information not available
28	fixtures ranges	rate amount being recovered for the use of s, like fans, geysers, refrigerators, cooking , built-in wardrobes, etc. or for services s? If so, give details	N. A.
29		etails of the water and electricity charges, If any, orne by the owner	N. A.
30		e tenant to bear the whole or part of the cost and maintenance? Give particulars	N. A.
31		is installed, who is to bear the cost of nance and operation- owner or tenant?	N. A.
32		mp is installed, who is to bear the cost of nance and operation- owner or tenant?	N. A.
33	lighting	as to bear the cost of electricity charges for of common space like entrance hall, stairs, je, compound, etc. owner or tenant?	N. A.
34		s the amount of property tax? Who is to bear it? etails with documentary proof	Information not available
35		ouilding insured? If so, give the policy no., t for which it is insured and the annual premium	Information not available
36		dispute between landlord and tenant regarding nding in a court of rent?	N. A.
37		y standard rent been fixed for the premises any law relating to the control of rent?	N. A.
26	SALES	3	
37	locality addres	stances of sales of immovable property in the on a separate sheet, indicating the Name and s of the property, registration No., sale price and land sold.	As per sub registrar of assurance records
38	Land ra	ate adopted in this valuation	N. A. as the property under consideration is a Residential in a building. The rate is considered as composite rate.



Since 1989





An ISO 9001: 2015 Certified Company

39	If sale instances are not available or not relied up on, the basis of arriving at the land rate	N. A.			
40	COST OF CONSTRUCTION				
41	Year of commencement of construction and year of completion	Year of Completion – 2007 (As per occupancy certificate)			
42	What was the method of construction, by contract/By employing Labour directly/ both?	N. A.			
43	For items of work done on contract, produce copies of agreements	N. A.			
44	For items of work done by engaging Labour directly, give basic rates of materials and Labour supported by documentary proof.	N. A.			
	Remark: As per site inspection, Residential Flat Nos. 611 & 612 is internally amalgamated. For the purpose of valuation have considered Area of Flat No. 612 as per documents. The said valuation is only for Flat No. 612.				

#### **PART II- VALUATION**

#### **GENERAL**:

Under the instruction of Cosmos Bank, Dadar Branch Branch to assess Fair Market Value as on 18.03.2025 for Residential Flat No. 612, 6<sup>th</sup> Floor, **"The Prabha Vinayak Co-Op. Hsg. Soc. Ltd."**, Plot No. 1095, TPS IV, New Prabhadevi Road, Village - Lower Parel Division, Taluka - Mumbai, District - Mumbai Main, PIN - 400 025, State - Maharashtra, Country - India belongs to **Mr. Sudesh Suresh Bhatkar & Mrs. Neeta Sudesh Bhatkar**.

#### We are in receipt of the following documents:

	Copy of Agreement for sale No.8547 / 2017 Dated 15.11.2017 between Mr. Rajendra Namdeo Adhatrao & Mrs. Nisha Rajendra Adhatrao (The Seller) And Mr. Sudesh Suresh Bhatkar & Mrs. Neeta Sudesh Bhatkar (The Purchasers).
2)	Copy of Occupancy Certificate No.EB / 8877 / GS / A Dated 16.04.2007 issued by Municipal Corporation of Greater Mumbai.

#### Location

The said building is located at bearing Plot No - 1095, TPS IV inVillage - Lower Parel Division, Taluka - Mumbai, District - Mumbai Main, PIN - 400 025. The property falls in Residential Zone. It is at a traveling distance 1.3 Km. from Prabhadevi Railway Station.

#### Building

The building under reference is having Stilt + 7 Upper Floors. It is a R.C.C. Framed Structure with 9" thick external walls and 6" Thk. Brick Masonery walls. The external condition of building is Good. The building is used for Residential purpose. 6th Floor is having 13 Residential Flat. The building is having 2 lifts.

#### **Residential Flat:**



Since 1989





The Residential Flat under reference is situated on the 6<sup>th</sup> Floor The composition of Residential Flat is 1 Bedroom + Living Room + Kitchen + Passage + WC + Bathroom.As per site inspection, Residential Flat Nos. 611 & 612 is internally amalgamated. For the purpose of valuation, we have considered Area of Flat No. 612 as per documents. The said valuation is only for Flat No. 612. This Residential Flat is Vitrified Tile Flooring, Teak Wood Door frame with Solid flush door, Aluminium Sliding Windows with window grills, Concealed plumbing with C.P. fittings. Electrical wiring with concealed etc.

#### Valuation as on 18th March 2025

The Carpet Area of the Residential Flat	:	225.00 Sq. Ft.

#### **Deduct Depreciation:**

Year of Construction of the building	:	2007 (As per occupancy certificate)
Expected total life of building	j	60 Years
Age of the building as on 2024	• •	18 Years
Cost of Construction		270.00 Sq. Ft. X ₹ 2,800.00 = ₹ 7,56,000.00
Depreciation {(100 - 10) X (18 / 60)}		27.00%
Amount of depreciation	• •	₹ 2,04,120.00
Guideline rate obtained from the Stamp Duty Ready Reckoner for new property	:	₹ 4,83,315/- per Sq. M. i.e. ₹ 44,901/- per Sq. Ft.
Guideline rate (after depreciate)		₹ 4,35,432/- per Sq. M. i.e. ₹ 40,453/- per Sq. Ft.
Value of property	V	225.00 Sq. Ft. X ₹ 38,000 = ₹85,50,000
Total Value of property as on 18th March 2025	\	₹85,50,000.00

(Area of property x market rate of developed land & Residential premises as on 2025 - 2026 published in The Indian Valuer's Directory and Reference Book for purpose of valuation. – Depreciation)

Fair value of the property as on 18th March 2025	V:	₹ 85,50,000.00 - ₹ 2,04,120.00 = ₹ 83,45,880.00
Total Value of the property	:	₹ 83,45,880.00
The realizable value of the property	:	₹75,11,292.00
Distress value of the property	:	₹66,76,704.00
Insurable value of the property (270.00 X 2,800.00)	:	₹7,56,000.00
Guideline value of the property (270.00 X 40453.00)		₹1,09,22,310.00

Taking into consideration above said facts, we can evaluate the value of Valuation Report of Residential Flat No. 612, 6<sup>th</sup> Floor, **"The Prabha Vinayak Co-Op. Hsg. Soc. Ltd."**, Plot No. 1095, TPS IV, New Prabhadevi Road, Village - Lower Parel Division, Taluka - Mumbai, District - Mumbai Main, PIN - 400 025, State - Maharashtra, Country - India for this particular purpose at ₹ 83,45,880.00 (Rupees Eighty Three Lakhs Forty Five Thousands Eight Hundred And Eighty Only) as on 18th March 2025

#### **NOTES**

1. I, Manoj Chalikwar with my experience and ability to judgment I am of the considered opinion that the fair market value



Vastukala Consultants (I) Pvt. Ltd.

Valuers & Appraisers
Architects & St.
St. Communication of the Communica

of the property as on 18th March 2025 is ₹ 83,45,880.00 (Rupees Eighty Three Lakhs Forty Five Thousands Eight Hundred And Eighty Only) Value varies with time and purpose and hence this value should not be referred for any purpose other than mentioned in this report.

- 2. This valuation is done on the basis of information, which the valuer has obtained by information provided by the client about the premises and location of the surrounding area and also prevailing rates in the surrounding area, and further subject to document as mentioned in valuation report.
- 3. This valuer should not be held responsible for authentication of documents, clear title and other such related matters. For that purpose Latest Legal Opinion should be sought.







#### **PART III- VALUATION**

#### I, hereby declare that

- a. The information furnished in part I is true and correct to the best of my knowledge and belief;
- b. I have no direct or indirect interest in the property valued:

#### **ANNEXURE TO FORM 0-1**

#### **Technical details**

#### **Main Building**

1	No. of floor	s and height of each floor	:	Stilt + 7 Upper Floors			
2	Plinth area floor wise as per IS 3361-1966		:	N.A. as the said property is a Residential Flat Situated on 6 <sup>th</sup> Floor			
3	Year of cor	nstruction	:	2007 (As per occupancy certificate)			
4	Estimated f	future life	:	2 Years Subject to proper, preventive periodic maintenance structural repairs  C.C. Framed Structure  C.C. Foundation  Il external walls are 9" thick and partition walls are 6" Thk.			
5	Type of cor frame/ stee	nstruction- load bearing walls/RCC	:\	R.C.C. Framed Structure			
6	Type of fou	ndations	V	R.C.C. Foundation			
7	Walls			All external walls are 9" thick and partition walls are 6" The Brick Masonery.			
8	Partitions			6" Thk. Brick Masonery.			
9	Doors and Windows		7	Teak Wood Door frame with Solid flush door, Aluminium Sliding Windows with window grills, .			
10	Flooring		:	Vitrified Tile Flooring.			
11	Finishing			Cement Plastering + POP Finish.			
12	Roofing an	d terracing		liding Windows with window grills, . itrified Tile Flooring. ement Plastering + POP Finish C. C. Slab.			
13	Special architectural or decorative features, if any			No			
14	(i)	Internal wiring – surface or conduit	:	Concealed plumbing with C.P. fittings. Electrical wiring with			
		Class of fittings: Superior/Ordinary/ Poor.		concealed			





## **Technical details**

## **Main Building**

15	Sanitary i	nstallations	:	As per Requirement
	(i)	No. of water closets		
	(ii)	No. of lavatory basins		
	(iii)	No. of urinals		
	(iv)	No. of sink		
16	Class of fittings: Superior colored / superior white/ordinary.		:	Ordinary
17	Compound wall Height and length Type of construction		:	All external walls are 9" thick and partition walls are 6" thick
18	No. of lifts and capacity		:	2 Lifts TM
19	Underground sump – capacity and type of construction		:	RCC Tank
20	Over-hea Location, Type of c		:	RCC Tank on Terrace
21	Pumps- n	o. and their horse power		May be provided as per requirement
22		d paving within the compound ate area and type of paving	:	Chequred tiles in open spaces, etc.
23	_	disposal – whereas connected to public septic tanks provided, no. and capacity		Connected to Municipal Sewerage System





# **Actual Site Photographs**













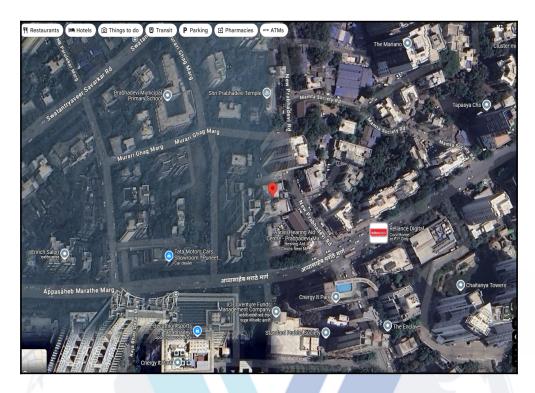




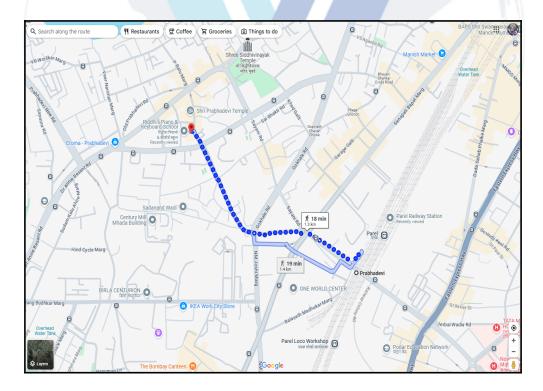




# **Route Map of the property**



Note: Red Place mark shows the exact location of the property



Longitude Latitude: 19°0'48.5"N 72°49'39.0"E

Note: The Blue line shows the route to site distance from nearest Railway Station (Prabhadevi - 1.3 Km.).



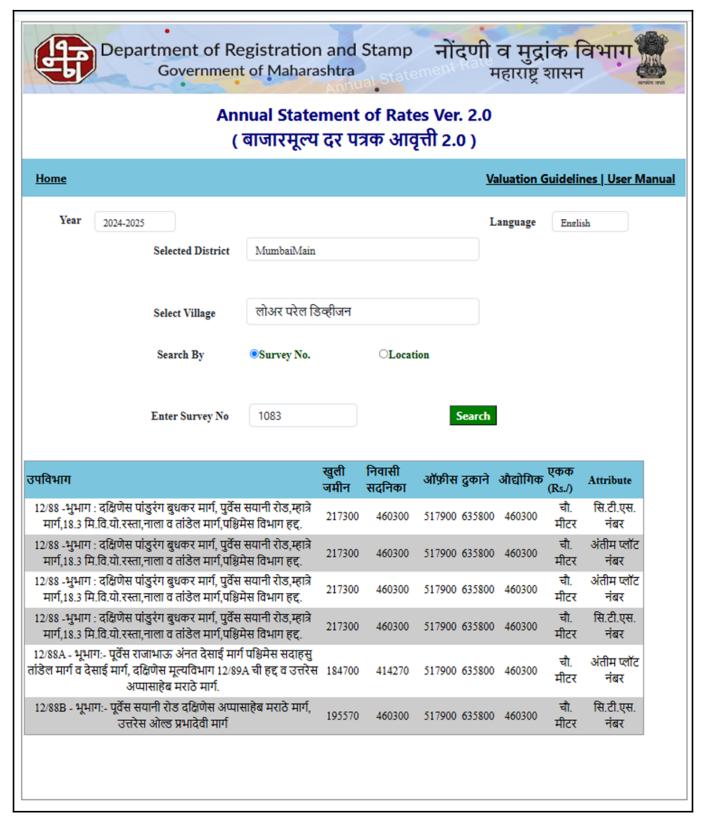
Valuers & Appraisers

Architects & Marchitects & Charlest Engineers (1)

Lander's Engineer (1)

MH2010 PVCLTM

## **Ready Reckoner Rate**



Stamp Duty Ready Reckoner Market Value Rate for Flat	460300			
Increase by 5% on Flat Located on 6 <sup>th</sup> Floor	23015			
Stamp Duty Ready Reckoner Market Value Rate (After Increase/Decrease) (A)	4,83,315.00	Sq. Mtr.	44,901.00	Sq. Ft.



Since 1989



Valuers & Appraisers
Valuers & Engineers (i)
Chartered Engineers (i)
Chartered Engineers (i)
Chartered Engineers (i)
Chartered Engineers (ii)
Chartered Engineers (iii)
Charte

Stamp Duty Ready Reckoner Market value Rate for Land (B)	217300			
The difference between land rate and building rate(A-B=C)	266,015.00			
Percentage after Depreciation as per table(D)	18%			
Rate to be adopted after considering depreciation [B + (C X D)]	4,35,432.00	Sq. Mtr.	40,453.00	Sq. Ft.

## **Multi-Storied building with Lift**

For residential premises / commercial unit / office on above floor in multistoried building, the rate mentioned in the ready reckoner will be increased as under:

	Location of Flat / Commercial Unit in the building	Rate	
a)	On Ground to 4 Floors	No increase for all floors from ground to 4 floors	
b)	5 Floors to 10 Floors	Increase by 5% on units located between 5 to 10 floors	
c)	11 Floors to 20 Floors	Increase by 10% on units located between 11 to 20 floors	
d)	21 Floors to 30 Floors	Increase by 15% on units located between 21 to 30 floors	
e)	31 Floors and above	Increase by 20% on units located on 31 and above floors	

**Depreciation Percentage Table** 

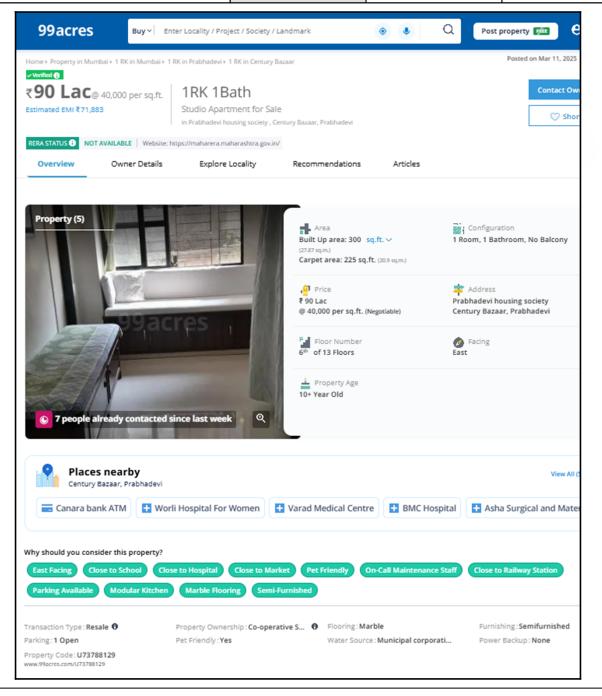
Completed Age of Building in Years	Value in percent after depreciation		
/16	R.C.C Structure / other Pukka Structure	Cessed Building, Half or Semi-Pukka Structure & Kaccha Structure.	
0 to 2 Years	100%	100%	
Above 2 & up to 5 Years	95%	95%	
Above 5 Years	depreciation is to be considered. However	After initial 5 year for every year 1.5% depreciation is to be considered. However maximum deduction available as per this shall be 85% of Market Value rate	





## **Price Indicators**

Property	Residential Flat		
Source	https://www.99acres.com/		
Floor	-		
	Carpet	Built Up	Saleable
Area	225.00	270.00	324.00
Percentage	-	20%	20%
Rate Per Sq. Ft.	₹40,000.00	₹33,333.00	₹27,778.00

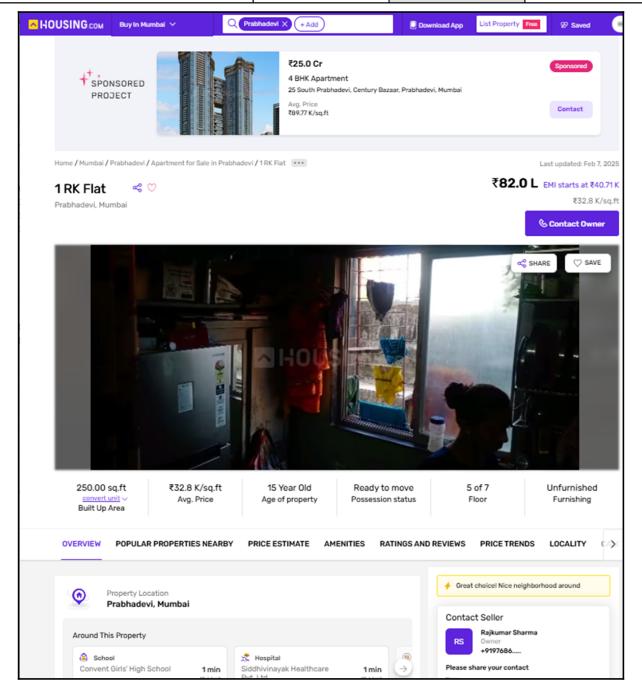






## **Price Indicators**

Property	Residential Flat		
Source	Housing.Com		
Floor	-		
	Carpet	Built Up	Saleable
Area	208.33	250.00	300.00
Percentage	-	20%	20%
Rate Per Sq. Ft.	₹39,361.00	₹32,800.00	₹27,333.00







# **Sale Instances**

Property	Residential Flat		
Source	Index no.2		
Floor	-		
	Carpet	Built Up	Saleable
Area	250.00	300.00	360.00
Percentage	-	20%	20%
Rate Per Sq. Ft.	₹36,232.00	₹30,193.00	₹25,161.00

22456450 08-11-2024

Note:-Generated Through eSearch Module,For original report please contact concern SRO office. सूची क्र.2

दुय्यम निवंधक : सह दु. नि. मुंबई शहर 3 दस्त क्रमीक : 22456/2024

नोदणी : Regn:63m

गावाचे नाव: लो्अर परेल

(1)विलेखाचा प्रकार	सेल सर्टिफिकेट
(2)मोबदला	8560000
(3) बाजारभाव(भानेपटटयाच्या बाबतितपटटाकार आकारणी देतो की पटटेदार ते नमुद्र करावे)	9357754.72
(४) भू-मापन,पोटहिस्सा व घरक्रमांक(असल्पास)	1) पालिकेचे नाव:मुंबई मनपाइतर वर्णन :, इतर माहिती: सदनिका क्र. 206,दुसरा मजला,प्रभात को - ऑप हाउसिंग सोसायटी लि.,प्लॉट नं. 930,ऑफ सायनी रोड,रवींद्र नाट्य मंदिर,लोअर परेल विभाग,प्रभादेवी,मुंबई,क्षेत्रफळ 250 चौरस फुट कारपेट क्षेत्र(म्हण्झेच 300 चौरस फुट बिल्टअप क्षेत्र)( ( Plot Number : 930 ; ) )
(5) क्षेत्रफळ	250 चौ.फूट
(६) आकारणी किंवा जुडी देण्यात असेल तेव्हा.	
(7) दस्तऐवज करुन देणा-या/तिहून ठेवणा-या पक्षकाराचे नाव किंवा दिवाणी न्यायालयाचा हुकुमनामा किंवा आदेश असल्यास, प्रतिवादिचे नाव व पत्ता.	1): नाव:-एल आय सी हाउसिंग फायनान्स तिमिटेठ तर्फे अधिकृत अधिकारी श्री. मनीष पुष्पराज शर्मा वय:-49 पत्ता:-प्लॉट ने: -, माळा ने: -, इमारतीचे नाव: -, ब्लॉक ने: -, रोठ ने: 131, मेकर टॉवर - एफ परिसर, 13 वा मजला, कफ परेठ, मुंबई, महाराष्ट्र, महाराष्ट्र, मुंबई. पिन कोठ:-400005 पॅन ने:- AAACL1799C
(८) दस्तऐवज करुन घेणा-या पक्षकाराचे व किंवा दिवाणी न्यायालयाचा हुकुमनामा किंवा आदेश असल्पास,प्रतिवादिचे नाव व पत्ता	1): नाव:-कैखुश्ररु शाम इराणी वय:-57; पत्ता:-प्लॉट ने: -, माळा ने: -, इमारतीचे नाव: -, ब्लॉक ने: -, रोठ ने: बी - 4, पालमलॅंड बिल्डिंग, नवजबाई कॉन्ट्रॅक्टर बाग मोरी रोड, माहीम पश्चिम, मुंबई, महाराष्ट्र, मुंबई. पिन कोड:-400016 पॅन ने:-AAPPI4204B
(९) दस्तऐवज करुन दिल्याचा दिनांक	05/11/2024
(10)दस्त नोदणी केल्याचा दिनाक	05/11/2024
(11) अनुक्रमांक,खंड व पृष्ठ	22456/2024
(12)बाजारभावाप्रमाणे मुद्रांक शुल्क	467900
(13)बाजारभावाप्रमाणे नोदणी मुल्क	30000
(14) शेरा	
मुल्यांकनासाठी विचारात घेतलेला तपशील:-:	
मुद्रीक शुक्त आकारताना निवडतेता अनुच्छेद :- :	(i) within the limits of any Municipal Corporation or any Cantonment area annexed to it.





# **Sale Instances**

Property	Residential Flat		
Source	Index no.2		
Floor	-		
	Carpet	Built Up	Saleable
Area	179.17	215.00	258.00
Percentage	-	20%	20%
Rate Per Sq. Ft.	₹35,664.00	₹29,721.00	₹24,767.00

5-08-2024 ote:-Generated Through eSearch Module,For riginal report please contact concern SRO flice.		दस्त क्रमोक : 16186/2024 नोदणी : Regn:63m	
	गावाचे नाव: लो्अर परेल		
(1)विलेखाचा प्रकार	ਜ਼ੇਗ ਤੀਤ		
(2)मोबदला	6000000		
<ul><li>(3) बाजारभाव(भावेपटटयाच्या बाबतितपटटाकार आकारणी देतो की पटटेदार ते नमुद्र करावे)</li></ul>	5944509.54		
(4) भू-मापन,पोटहिस्सा व घरक्रमांक(असत्पास)	1) पालिकेचे नाव:मुंबई मनपाइतर वर्णन :, इतर माहिती: सदिनका क्र. अ-6,दुसरा मजला,'अ' विंग,जयंत अपार्टमेंट्स,वरळी जयंत व्हिला सी. एच. एस. एल.,लुकास इंडीया तिमिटेड समोर,अप्पासाहेब मराठे मार्ग,प्रभादेवी,मुंबई - 400025. क्षेत्रफळ - 215 चौरस फुट बांधिव. अंतिम भुखंड क्रमांक - 1125,टी. पी. एस 4,माहिम आणि कॅडस्ट्रल सर्व्हें क्रमांक - 1/1100,लोअर परळ महसुल विभाग,मुंबई शहर जिल्हा आणि इतर माहिती दस्तात नमुद केल्याप्रमाणे.((C.T.S. Number: 1/1100; Final Plot Number: 1125, TPS - IV of Mahim Division;))		
(5) क्षेत्रफळ	19.98 चौ.मीटर		
(६) आकारणी किंवा जुडी देण्यात असेल तेव्हा.			
(७) दस्तऐवज करुन देणा-या/तिहून ठेवणा-या पक्षकाराचे नाव किवा दिवाणी न्यायातयाचा हुकुमनामा किवा आदेश असल्यास,प्रतिवादिचे नाव व पत्ता.	1): नाव:-प्यारेताल श्रीधर कीर वय:-62 पत्ता:-प्लॉट नं: सदनिका क्र. अ-6 , माळा नं: द्वसरा मजता , इमारतीचे नाव: अ - विंग, जर्यत अपार्टमेट्स, वरळी जर्यत व्हिता सी. एच. एस. एत., व्लॉक नं: तुकास इंडीया तिमिटेड समोर, प्रभादेवी, मुंबई , रोड नं: अप्यासाहेब मराठे मार्ग, महाराष्ट्र, मुम्बई. पिन कोड:-400025 पॅन नं:-AYBPK1940N		
(8)दस्तऐवज करुन घेणा-या पक्षकाराचे व किंवा दिवाणी न्यायालयाचा हुकुमनामा किंवा आदेश असल्यास,प्रतिवादिचे नाव व पत्ता	1): नाव:-प्रोकेश सूर्यकांत पेडणेकर वय:-40; पत्ता:-प्लॉट ने: सदिनका क्र. अ-12, माळा ने: तिसरा मजला , इमारतीचे नाव: अ - विग, जयंत अपार्टमेट्स, वरळी जयंत व्हिला सी. एच. एस. एल. , ब्लॉक ने: तुकास हंडीया तिमिटेड समोर, प्रभादेवी, मुंबई , रोड ने: अप्पासाहेब मराठे मार्ग, महाराष्ट्र, मुम्बई. पिन कोड:-400025 पॅन ने:-AMFPP1675F		
(९) दस्तऐवज करुन दिल्याचा दिनोक	30/07/2024		
(10)दस्त नोदणी केल्याचा दिनांक	30/07/2024		
(11) अनुक्रमांक,खंड व पृष्ठ	16186/2024		
(12)बाजारभावाप्रमाणे मुद्रांक शुल्क	360000		
(१३)बाजारभावाप्रमाणे नोंदणी मुक्क	30000		
(14)शेरा			
मुल्पांकनासाठी विचारात घेतलेला तपशील:-:			
मुद्राक शुक्क आकारताना निवडलेला अनुच्छेद :- : (i) within the limits of any Municipal Corporation or any Cantonr annexed to it.		pal Corporation or any Cantonment area	





### **DEFINITION OF VALUE FOR THIS SPECIFIC PURPOSE**

This exercise is to assess Fair Market Value of the property under reference as on 18th March 2025

The term Value is defined as:

"The most probable price, as of a specified date, in cash, terms equivalent to cash, or in other precisely revealed terms for which the specified property rights would sell after reasonable exposure in a competitive market under all conditions requisite to a fair sale, with the buyer and seller each acting prudently knowledgeably and for self interest assuming that neither is under undue duress".

Fundamental assumptions and conditions presumed in this definition are:

- 1. Buyer and seller are motivated by self-interest.
- 2. Buyer and seller are well informed and are acting prudently.
- 3. The property is exposed for a reasonable time on the open market.
- 4. Payment is made in cash or equivalent or in specified financing terms.

### **UNDER LYING ASSUMPTIONS**

- 1. We assume no responsibility for matters of legal nature affecting the property appraised or the title thereto, nor do we render our opinion as to the title, which is assumed to be good and marketable.
- 2. The property is valued as though under responsible ownership.
- 3. It is assumed that there are no hidden or unapparent conditions of the subsoil or structure that would render it more or less valuable. No responsibility is assumed for such conditions or for engineering that might be required to discover such factors.
- 4. There is no direct/ indirect interest in the property valued.
- 5. The rates for valuation of the property are in accordance with the Govt. approved rates and prevailing market rates.





An ISO 9001: 2015 Certified Company

### <u>DECLARATION OF PROFESSIONAL FEES CHARGED</u>

We hereby declare that, our professional fees are not contingent upon the valuation findings. However, if the statute AND/OR clients demands that, the fees should be charged on the percentage of assessed value then, with the full knowledge of the AND/OR end user, it is being charged accordingly.

### **VALUATION OF THE PROPERTY PREMISES**

Considering various parameters recorded herein above, existing economic scenario, and the information that is available with reference to the development of neighborhood and method selected for valuation, we are of the opinion that, the property premises can be assessed and valued for banking purpose as on day for ₹ 83,45,880.00 (Rupees Eighty Three Lakhs Forty Five Thousands Eight Hundred And Eighty Only).

For VASTUKALA CONSULTANTS (I) PVT. LTD.





