

# Vastukala Consultants (I) Pvt. Ltd.

# Valuation Report of the Immovable Property



### **Details of the property under consideration:**

Name of Owner: Mr. Rupesh Rajaram Chache & Sulochana Rajaram Chache

Residential Flat No. 306, 3<sup>rd</sup> Floor, Building No 1, Wing - B, **"Sai Galaxy"**, Sai Galaxy Building No. 1 Co-Op. Hsg. Soc. Ltd., Near kopar Station, Behind Balaji Garden, Kopar, Village - Ayare, Taluka - Kalyan, District - Thane, Dombivli (East), PIN Code - 421 201, State - Maharashtra, India.

Latitude Longitude: 19°12'41.1"N 73°4'44.8"E

## **Intended User:**

Cosmos Bank Ghodbandar Road

Shop No. 4, Cosmos Heritage, Tikujini Wadi, Off Ghodbandar Road, Manpada, Thane West 400 610



Thane: 101, 1st Floor, Beth Shalom, Near Civil Hospital, Thane (W) - 400601, (M.S),INDIA Email :thane@vastukala.co.in | Tel : 80978 82976 / 90216 05621

#### Our Pan India Presence at:

Nanded
 ↑ Thane
 ↑ Ahmedabad
 ↑ Delhi NCR
 ↑ Mumbai
 ↑ Nashik
 ↑ Rajkot
 ↑ Raipur
 ↑ Aurangabad
 ↑ Pune
 ↑ Indore
 ↑ Jaipur

#### Regd. Office

B1-001, U/B Floor, BOOMERANG, Chandivali Farm Road, Powai, Andheri East, **Mumbai**:-400072, (M.S), India

+91 2247495919

mumbai@vastukala.co.in
www.vastukala.co.in



# Vastukala Consultants (I) Pvt. Ltd.

Page 2 of 20

Vastu/Thane/03/2025/014679/2310972 11/6-169-PSRJ

Date: 11.03.2025

### **VALUATION OPINION REPORT**

This is to certify that the property bearing Residential Flat No. 306, 3<sup>rd</sup> Floor, Building No 1, Wing - B, **"Sai Galaxy"**, Sai Galaxy Building No. 1 Co-Op. Hsg. Soc. Ltd., Near kopar Station, Behind Balaji Garden, Kopar, Village - Ayare, Taluka - Kalyan, District - Thane, Dombivli (East), PIN Code - 421 201, State - Maharashtra, India belongs to **Mr. Rupesh Rajaram Chache & Sulochana Rajaram Chache**.

Boundaries of the property

North : Chawl / Internal Road

South : Wing - A

East : Chawl

West : Wing - D

Considering various parameters recorded, existing economic scenario, and the information that is available with reference to the development of neighbourhood and method selected for valuation, we are of the opinion that, the property premises can be assessed for this particular purpose at ₹ 35,76,500.00 (Rupees Thirty Five Lakhs Seventy Six Thousands Five Hundred Only).

The valuation of the property is based on the documents produced by the concern. Legal aspects have not been taken into considerations while preparing this report.

Hence certified

For VASTUKALA CONSULTANTS (I) PVT. LTD.

Director Auth. Sign.



#### Manoj Chalikwar

Govt. Reg. Valuer Chartered Engineer (India) Reg. No. IBBI/RV/07/2018/10366

Cosmos Bank Empanelment No.: HO/Credit/87/2022-23

Encl.: Valuation report



Thane: 101, 1st Floor, Beth Shalom, Near Civil Hospital, Thane (W) - 400601, (M.S),INDIA Email :thane@vastukala.co.in | Tel : 80978 82976 / 90216 05621

#### Our Pan India Presence at:

#### Regd. Office

B1-001, U/B Floor, BOOMERANG, Chandivali Farm Road, Powai, Andheri East, **Mumbai**:-400072, (M.S), India

+91 2247495919

mumbai@vastukala.co.in
www.vastukala.co.in

Residential Flat No. 306, 3<sup>rd</sup> Floor, Building No 1, Wing - B, **"Sai Galaxy"**, Sai Galaxy Building No. 1 Co-Op. Hsg. Soc. Ltd., Near kopar Station, Behind Balaji Garden, Kopar, Village - Ayare, Taluka - Kalyan, District - Thane, Dombivli (East), PIN Code - 421 201, State - Maharashtra, India

Form 0-1

(See Rule 8 D)

REPORT OF VALUATION OF IMMOVABLE PROPERTY (OTHER THAN AGRICULTURAL LANDS, PLANTATIONS, FORESTS, MINES AND QUARRIES)

#### **GENERAL**:

1	Purpose for which the valuation is made	To assess Fair Market Value as on 11.03.2025 for Housing Loan Purpose.		
1	Date of inspection	05.03.2025		
3	Name of the owner / owners	Mr. Rupesh Rajaram Chache & Sulochana Rajaram Chache		
4	If the property is under joint ownership / co-ownership, share of each such owner. Are the shares undivided?	Joint Ownership Details of ownership share is not available		
5	Brief description of the property	Address: Residential Flat No. 306, 3 <sup>rd</sup> Floor, Building No 1, Wing - B, "Sai Galaxy", Sai Galaxy Building No. 1 Co-Op. Hsg. Soc. Ltd., Near kopar Station, Behind Balaji Garden, Kopar, Village - Ayare, Taluka - Kalyan, District - Thane, Dombivli (East), PIN Code - 421 201, State - Maharashtra, India.  Contact Person: Mr. Rupesh Rajaram Chache (Owner) Contact No. 7700066447		
6	Location, Street, ward no	Village - Ayare, District - Thane		
7	Survey / Plot No. of land	Village - Ayare New Survey No - 29/5 Part		
8	Is the property situated in residential/ commercial/ mixed area/ Residential area?	Residential Area		
9	Classification of locality-high class/ middle class/poor class	Middle Class		
10	Proximity to civic amenities like schools, Hospitals, Units, market, cinemas etc.	All the amenities are available in the vicinity		
11	Means and proximity to surface communication by which the locality is served	Served by Buses, Taxies, Auto and Private Cars		
	LAND			
12	Area of Unit supported by documentary proof. Shape, dimension and physical features	Carpet Area in Sq. Ft. = 347.00 (Area as per Site measurement) Built Up Area in Sq. Ft. = 460.00 (Area As Per Agreement for sale)		





13	Roads, Streets or lanes on which the land is abutting	Village - Ayare, Taluka - Kalyan, District - Thane, Pin - PIN Code - 421 201
14	If freehold or leasehold land	Free Hold.
15	If leasehold, the name of Lessor/lessee, nature of lease, date of commencement and termination of lease and terms of renewal of lease.  (i) Initial Premium  (ii) Ground Rent payable per annum  (iii) Unearned increased payable to the Lessor in the event of sale or transfer	N.A.
16	Is there any restriction covenant in regard to use of land? If so, attach a copy of the covenant.	As per documents
17	Are there any agreements of easements? If so, attach a copy of the covenant	Information not available
18	Does the land fall in an area included in any Town Planning Scheme or any Development Plan of Government or any statutory body? If so, give Particulars.	Information not available
19	Has any contribution been made towards development or is any demand for such contribution still outstanding?	Information not available
20	Has the whole or part of the land been notified for acquisition by government or any statutory body? Give date of the notification.	No
	Attach a dimensioned site plan	N.A.
	IMPROVEMENTS	
22	Attach plans and elevations of all structures standing on the land and a lay-out plan.	Information not available
23	Furnish technical details of the building on a separate sheet (The Annexure to this form may be used)	Attached
24	Is the building owner occupied/ tenanted/ both?	Owner Occupied - Mr. Rupesh Rajaram Chache & Sulochana Rajaram Chache
	If the property owner occupied, specify portion and extent of area under owner-occupation	Fully Owner Occupied
25	What is the Floor Space Index permissible and Percentage actually utilized?	Floor Space Index permissible - As per KDMC norms Percentage actually utilized – Details not available
26	RENTS	
	(i) Names of tenants/ lessees/ licensees, etc	Owner Occupied - Mr. Rupesh Rajaram Chache &
		Sulochana Rajaram Chache



Since 1989





(iii)	Monthly or annual rent/compensation/license fee, etc. paid by each	7,700.00 (Expected rental income per month)	
(iv)	Gross amount received for the whole property	N.A.	
Are any of the occupants related to, or close to business associates of the owner?		Information not available	
Is separate amount being recovered for the use of fixtures, like fans, geysers, refrigerators, cooking ranges, built-in wardrobes, etc. or for services charges? If so, give details		N. A.	
	·	N. A.	
		N. A.	
		N. A.	
		N. A.	
Who has to bear the cost of electricity charges for lighting of common space like entrance hall, stairs, passage, compound, etc. owner or tenant?		N. A.	
What is the amount of property tax? Who is to bear it? Give details with documentary proof		Information not available	
Is the building insured? If so, give the policy no., amount for which it is insured and the annual premium		Information not available	
,		N. A.	
		N. A.	
SALES			
Give instances of sales of immovable property in the locality on a separate sheet, indicating the Name and address of the property, registration No., sale price and area of land sold.		As per sub registrar of assurance records	
Land rate adopted in this valuation		N. A. as the property under consideration is a Residential in a building. The rate is considered as composite rate.	
	•	N. A.	
COST	OF CONSTRUCTION		
Year of commencement of construction and year of completion		Year of Completion – 2019 (As Per Part Occupancy Certificate)	
	(iv)  Are any business ranges, charges ranges,	fee, etc. paid by each  (iv) Gross amount received for the whole property  Are any of the occupants related to, or close to business associates of the owner?  Is separate amount being recovered for the use of fixtures, like fans, geysers, refrigerators, cooking ranges, built-in wardrobes, etc. or for services charges? If so, give details  Give details of the water and electricity charges, If any, to be borne by the owner  Has the tenant to bear the whole or part of the cost repairs and maintenance? Give particulars  If a lift is installed, who is to bear the cost of maintenance and operation- owner or tenant?  If a pump is installed, who is to bear the cost of maintenance and operation- owner or tenant?  Who has to bear the cost of electricity charges for lighting of common space like entrance hall, stairs, passage, compound, etc. owner or tenant?  What is the amount of property tax? Who is to bear it? Give details with documentary proof  Is the building insured? If so, give the policy no., amount for which it is insured and the annual premium  Is any dispute between landlord and tenant regarding rent pending in a court of rent?  Has any standard rent been fixed for the premises under any law relating to the control of rent?  SALES  Give instances of sales of immovable property in the locality on a separate sheet, indicating the Name and address of the property, registration No., sale price and area of land sold.  Land rate adopted in this valuation  If sale instances are not available or not relied up on, the basis of arriving at the land rate  COST OF CONSTRUCTION  Year of commencement of construction and year of	



Valuers & Appraisers
Architects & Interior Designers (I)
FV Consultants
Lander's Engineer
Why 2010 PTCS

42	What was the method of construction, by contract/By employing Labour directly/ both?	N. A.
For items of work done on contract, produce copies of agreements		N. A.
44	For items of work done by engaging Labour directly, give basic rates of materials and Labour supported by documentary proof.	N. A.
	Remark:	

#### PART II- VALUATION

#### **GENERAL**:

Under the instruction of Cosmos Bank, Ghodbandar Road Branch to assess Fair Market Value as on 11.03.2025 for Residential Flat No. 306, 3rd Floor, Building No 1, Wing - B, "Sai Galaxy", Sai Galaxy Building No. 1 Co-Op. Hsg. Soc. Ltd., Near kopar Station, Behind Balaji Garden, Kopar, Village - Ayare, Taluka - Kalyan, District - Thane, Dombivli (East), PIN Code - 421 201, State - Maharashtra, India belongs to Mr. Rupesh Rajaram Chache & Sulochana Rajaram Chache.

### We are in receipt of the following documents:

1)	Copy of Agreement for sale No.10384/2019 Dated 19.09.2019 between M/s. Sai Developers(The Developers) And Mr. Rupesh Rajaram Chache & Sulochana Rajaram Chache(The purchaser).
2)	Copy of Commencement Certificate No.KDMC / NRV / BP / DOV / 2017 - 2018 / 125 / 347 Dated 27.11.2017 issued by Kalyan Dombivli Municipal Corporation.
3)	Copy of Letter Of Possession Document No. Dated 25.01.2022issued by Sai Developers .
4)	Copy of Part Occupancy Certificate No.KDMC / NRV / CC / DV / 2018 - 2019 / 89 Dated 15.10.2019 issued by Kalyan Dombivli Municipal Corporation.
5)	Copy of Property Tax Bill Document No.23470 Dated 27.04.2024 And Mr. Rupesh Rajaram Chache(The purchaser) issued by Kalyan Dombivli Municipal Corporation.

#### Location

The said building is located at Village - Ayare, Taluka - Kalyan, District - Thane, PIN Code - 421 201. The property falls in Residential Zone. It is at a traveling distance 260 M from Kopar Railway Station.

#### Building

The building under reference is having Part Ground + Part Stilt + 7 Upper Floors. It is a R.C.C. Framed Structure with 9" thick external walls and 6" Thk. Brick Masonery walls. The external condition of building is Good. The building is used for Residential purpose. 3rd Floor is having 6 Residential Flat. The building is having 1 lift.

#### **Residential Flat:**

The Residential Flat under reference is situated on the 3<sup>rd</sup> Floor The composition of Residential Flat is 1 Bedroom + Living Room + Kitchen + Bathroom + WC + 2 Passage. This Residential Flat is Vitrified Tile Flooring, Teak Wood Door frame with Solid door with safety door, Powder coated Aluminum sliding windows, Concealed plumbing with C.P. fittings. Electrical wiring with concealed etc.



An ISO 9001: 2015 Certified Company

#### Valuation as on 11th March 2025

The Built Up Area of the Residential Flat	:	460.00 Sq. Ft.
---	---	----------------

### **Deduct Depreciation:**

Year of Construction of the building	:	2019 (As Per Part Occupancy Certificate)
Expected total life of building	:	60 Years
Age of the building as on 2024	:	6 Years
Cost of Construction	:	460.00 Sq. Ft. X ₹ 2,500.00 = ₹ 11,50,000.00
Depreciation {(100 - 10) X (6 / 60)}	:	9.00%
Amount of depreciation	ķ	₹ 1,03,500.00
Guideline rate obtained from the Stamp Duty Ready Reckoner for new property	•	₹ 66,000/- per Sq. M. i.e. ₹ 6,132/- per Sq. Ft.
Guideline rate (after depreciate)	:	₹ 63,336/- per Sq. M. i.e. ₹ 5,884/- per Sq. Ft.
Value of property	:	460.00 Sq. Ft. X ₹ 8,000 = ₹36,80,000
Total Value of property as on 11th March 2025		₹36,80,000.00

(Area of property x market rate of developed land & Residential premises as on 2025 - 2026 published in The Indian Valuer's Directory and Reference Book for purpose of valuation. – Depreciation)

Fair value of the property as on 11th March 2025	À	₹ 36,80,000.00 - ₹ 1,03,500.00 = ₹ 35,76,500.00
Total Value of the property	ŀ	₹ 35,76,500.00
The realizable value of the property	:	₹32,18,850.00
Distress value of the property	;	₹28,61,200.00
Insurable value of the property (460.00 X 2,500.00)	:	₹11,50,000.00
Guideline value of the property (460.00 X 5884.00)	:	₹27,06,640.00

Taking into consideration above said facts, we can evaluate the value of Valuation Report of Residential Flat No. 306, 3<sup>rd</sup> Floor, Building No 1, Wing - B, "Sai Galaxy", Sai Galaxy Building No. 1 Co-Op. Hsg. Soc. Ltd., Near kopar Station, Behind Balaji Garden, Kopar, Village - Ayare, Taluka - Kalyan, District - Thane, Dombivli (East), PIN Code - 421 201, State - Maharashtra, India for this particular purpose at ₹ 35,76,500.00 (Rupees Thirty Five Lakhs Seventy Six Thousands Five Hundred Only) as on 11th March 2025

#### NOTES

- 1. I, Manoj Chalikwar with my experience and ability to judgment I am of the considered opinion that the fair market value of the property as on 11th March 2025 is ₹ 35,76,500.00 (Rupees Thirty Five Lakhs Seventy Six Thousands Five Hundred Only) Value varies with time and purpose and hence this value should not be referred for any purpose other than mentioned in this report.
- 2. This valuation is done on the basis of information, which the valuer has obtained by information provided by the client



Since 1989





- about the premises and location of the surrounding area and also prevailing rates in the surrounding area, and further subject to document as mentioned in valuation report.
- 3. This valuer should not be held responsible for authentication of documents, clear title and other such related matters. For that purpose Latest Legal Opinion should be sought.







#### **PART III- VALUATION**

### I, hereby declare that

- a. The information furnished in part I is true and correct to the best of my knowledge and belief;
- b. I have no direct or indirect interest in the property valued:

#### **ANNEXURE TO FORM 0-1**

#### **Technical details**

### **Main Building**

1	No. of floo	rs and height of each floor	:	Part Ground + Part Stilt + 7 Upper Floors
2	Plinth area floor wise as per IS 3361-1966		:	N.A. as the said property is a Residential Flat Situated on 3 <sup>rd</sup> Floor
3	Year of co	nstruction	:	2019 (As Per Part Occupancy Certificate)
4	Estimated	future life	:	54 Years Subject to proper, preventive periodic maintenance & structural repairs
5	Type of co	enstruction- load bearing walls/RCC el frame		R.C.C. Framed Structure
6	Type of fo	undations	V	R.C.C. Foundation
7	Walls			All external walls are 9" thick and partition walls are 6" Thk. Brick Masonery.
8	Partitions			6" Thk. Brick Masonery.
9	Doors and Windows		7	Teak Wood Door frame with Solid door with safety door, Powder coated Aluminum sliding windows, .
10	Flooring		:	Vitrified Tile Flooring.
11	Finishing			Cement Plastering with POP false Celling.
12	Roofing and terracing			R. C. C. Slab.
13	Special architectural or decorative features, if any		- :	No
14	(i) Internal wiring – surface or conduit			Concealed plumbing with C.P. fittings. Electrical wiring with
	(ii)	Class of fittings: Superior/Ordinary/ Poor.		concealed



### **Technical details**

## **Main Building**

15	Sanitary installations		:	As per Requirement
	(i)	No. of water closets		
	(ii)	No. of lavatory basins		
	(iii)	No. of urinals		
	(iv)	No. of sink		
16	Class of fittings: Superior colored / superior white/ordinary.		:	Ordinary
17	Compound wall Height and length Type of construction		:	6'.0" High, R.C.C. column with B. B. masonry wall
18	No. of lifts and capacity		:	1Lift (TM)
19	Underground sump – capacity and type of construction		:	RCC Tank
20	Over-head tank Location, capacity Type of construction		:	RCC Tank on Terrace
21	Pumps- no. and their horse power			May be provided as per requirement
22	Roads and paving within the compound approximate area and type of paving		į	Chequred tiles in open spaces, etc.
23	Sewage disposal – whereas connected to public sewers, if septic tanks provided, no. and capacity		:	Connected to Municipal Sewerage System





# **Actual Site Photographs**











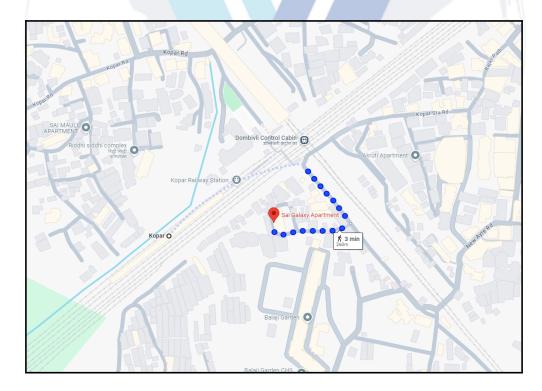




# **Route Map of the property**



Note: Red Place mark shows the exact location of the property



Longitude Latitude: 19°12'41.1"N 73°4'44.8"E

Note: The Blue line shows the route to site distance from nearest Railway Station (Kopar - 260 M).



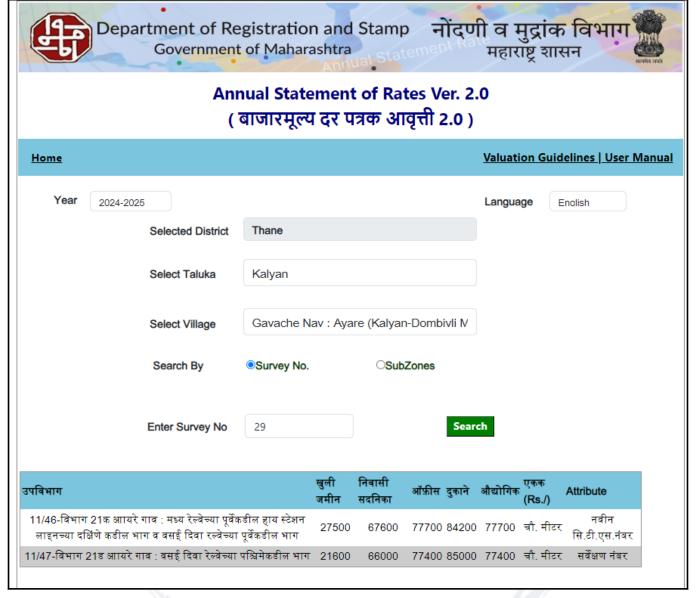
Valuers & Appraisers

Architects & Marchitects & Charlest Engineers (1)

Lander's Engineer (1)

MH2010 PVCLTM

## **Ready Reckoner Rate**



Stamp Duty Ready Reckoner Market Value Rate for Flat	66000		/	
Flat Located on 3 <sup>rd</sup> Floor	-			
Stamp Duty Ready Reckoner Market Value Rate (After Increase/Decrease) (A)	66,000.00	Sq. Mtr.	6,132.00	Sq. Ft.
Stamp Duty Ready Reckoner Market value Rate for Land (B)	21600			
The difference between land rate and building rate(A-B=C)	44,400.00			
Percentage after Depreciation as per table(D)	6%			
Rate to be adopted after considering depreciation [B + (C X D)]	63,336.00	Sq. Mtr.	5,884.00	Sq. Ft.

#### Multi-Storied building with Lift

For residential premises / commercial unit / office on above floor in multistoried building, the rate mentioned in the ready reckoner will be increased as under:

	Location of Flat / Commercial Unit in the building	Rate
a)	On Ground to 4 Floors	No increase for all floors from ground to 4 floors



Since 1989





b)	5 Floors to 10 Floors	Increase by 5% on units located between 5 to 10 floors	
c)	11 Floors to 20 Floors	Increase by 10% on units located between 11 to 20 floors	
d)	21 Floors to 30 Floors	Increase by 15% on units located between 21 to 30 floors	
e)	31 Floors and above	Increase by 20% on units located on 31 and above floors	

**Depreciation Percentage Table** 

Completed Age of Building in Years	Value in percent after depreciation		
	R.C.C Structure / other Pukka Structure	Cessed Building, Half or Semi-Pukka Structure & Kaccha Structure.	
0 to 2 Years	100%	100%	
Above 2 & up to 5 Years	95%	95%	
Above 5 Years	After initial 5 year for every year 1% depreciation is to be considered. However maximum deduction available as per this shall be 70% of Market Value rate	After initial 5 year for every year 1.5% depreciation is to be considered. However maximum deduction available as per this shall be 85% of Market Value rate	

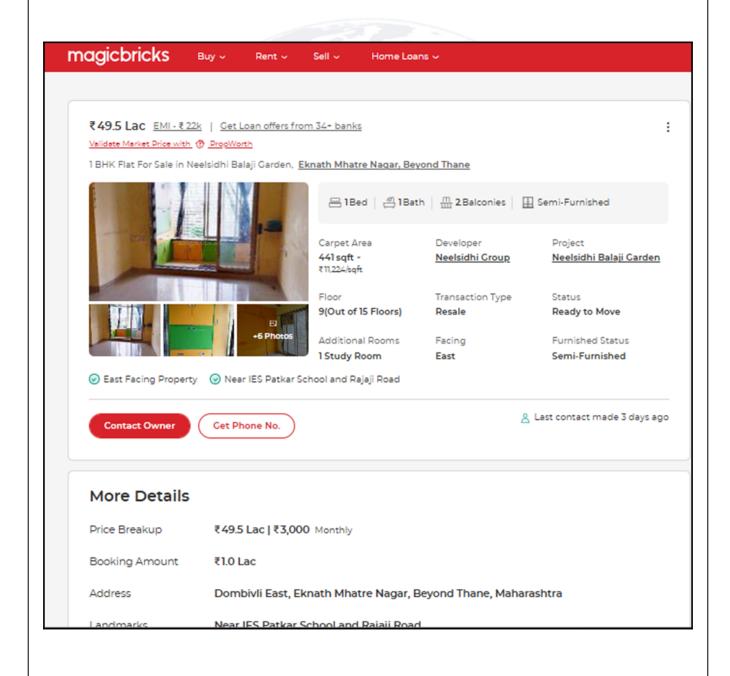






## **Price Indicators**

Property	Flat	Flat		
Source	magic bricks	magic bricks		
Floor	9 Floor	9 Floor		
	Carpet	Built Up	Saleable	
Area	441.00	529.20	635.04	
Percentage	-	20%	20%	
Rate Per Sq. Ft.	₹11,224.00	₹9,354.00	₹7,795.00	

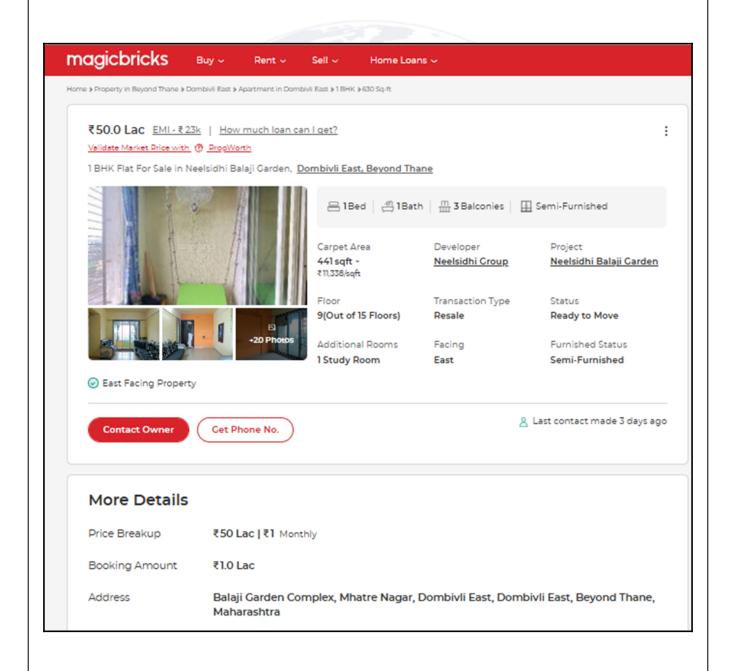






## **Price Indicators**

Property	Flat			
Source	magic bricks	magic bricks		
Floor	9 Floor	9 Floor		
	Carpet	Built Up	Saleable	
Area	441.00	529.20	635.04	
Percentage	-	20%	20%	
Rate Per Sq. Ft.	₹11,338.00	₹9,448.00	₹7,874.00	







# **Sale Instances**

Property	Flat			
Source	Index no.2	Index no.2		
Floor	6 Floor			
	Carpet	Built Up	Saleable	
Area	317.00	380.40	456.48	
Percentage	-	20%	20%	
Rate Per Sq. Ft.	₹8,006.00	₹6,672.00	₹5,560.00	

187972 07-03-2025	सूची क्र.2	दुव्यम निबंधक : सह दु.नि. कल्याण ३ दस्त कमांक : 3879/2024
Note:-Generated Through eSearch Module, For original report please contact concern SRO office.		दस्त क्रमाक : 3879/2024 गोदंगी : Regn:63m
	गावाचे नाव : आयरे	
(1)विलेखाचा प्रकार	करारनामा	
(2)मोबदता	2350000	
(3) बाजारभाव(भाडेघटटयाच्या बाबतितपटटाकार आकारजी देतो की पटटेदार ते नमुद्र करावे)	2298000	
(4) भू-मापन,पोटहिस्सा व परक्रमांक(असत्यास)	दर रु.67600/- मौजे आयरे येथील सि 300,या मिळकतीवरील चंद्रकांत रेसि सोसायटी(नियोजित)मधील सदनिका	इतर वर्णन :, इतर माहिती: विभाग क्र.11/46 १ टी एस नं.2 ते 8 व 169 ते 178 व 295 ते १डेन्सी कॉ ऑप हीसिंग १ क्र. 606 सहावा मजला क्षेत्र 29.43 चौरस मीट Number : 2 TO 8, 169 TO 178, 295 TO 30
(5) क्षेत्रफळ	29.43 चौ.मीटर	
(6)आकारणी किंवा जुडी देण्यात असेल तेव्हा.		
(७) दस्तऐवज करुन देषा-या:तिहून ठेवषा-या पक्षकाराचे नाव किंवा दिवाणी न्यायालयाचा हुकुमनामा किंवा आदेश असल्यास,प्रतिवादिचे नाव व पता.	1): नावः-मे. अमोघ कन्स्ट्रक्यन तर्फे भागीदार श्री वैभव मोतीराम ठाकूर - वयः-४४ पताः-प्लॉट ने: दुकान क्र.२, माळा नं: -, इमारतीचे नावः चिंतामणी सोसायटी, ब्लॉक नं: पंडित दीनद्रपाळ मार्ग , रोड नं: विष्णूनगर डॉबिवली पंहिम , महाराष्ट्र, THANE. यिन कोड:-421202 पॅन नं:-ABVFA3473H	
(६)दस्तपेवज करून घेणाऱ्या पक्षकाराचे व किंवा दिवाणी न्यापालपाचा हुकुमनामा किंवा आदेश असल्यास,प्रतिवादिचे नाव व पत्ता	सदन बिल्डिंग, , ब्लॉक नं: -, रोड नं: शिव मंदि पिन कोड:-421201 पॅन नं:-DFDPS1135F 21: नाव:-कविता अमोल शिंगणे वप:-32: पर	ताः प्लॉट नं: २.६., माळा नं: -, इमारतीचे नाव: परशुराम देर रोड,संगीतावाडी,डोॉबिवती ( प ) , महाराष्ट्र, THANE ताः प्लॉट नं: २.६ , माळा नं: -, इमारतीचे नाव: परशुराम देर रोड,संगीतावाडी,डोॉबिवती( प ) , महाराष्ट्र, THANE
(९) दस्तऐवज करुन दिल्पाचा दिनांक	18/03/2024	
(10)दस्त नोंदणी केल्याचा दिनांक	18/03/2024	
(11)अनुक्रमांक,खंड व पृष्ठ	3879/2024	
(12)बाजारभावाप्रमाणे मुद्रांक शुल्क	164500	
(13)बाजारभावाप्रमाने नोंदणी शुल्क	23500	
(14)घेरा		
मुल्यांकनासाठी विचारात घेतलेला तपश्रीतः∹		
मुद्रांक शुल्क आकारताना निवडलेला अनुच्छेद :- :	(i) within the limits of any Munic annexed to it.	ipal Corporation or any Cantonment area





# **Sale Instances**

Property	Flat		
Source	Index no.2		
Floor	11 floor		
	Carpet	Built Up	Saleable
Area	438.00	525.60	630.72
Percentage	-	20%	20%
Rate Per Sq. Ft.	₹8,130.00	₹6,775.00	₹5,646.00

431872 07-03-2025 Note:-Generated Through eSearch	सूची क्र.2	दुव्यम निबंधक : सह दु.नि. कल्याण 3 दस्त क्रमांक : 4318/2024
Module,For original report please contact concern SRO office.		गोर्दणी : Regn:63m
	गावाचे नाव : आयरे	
(1)वितेखाचा प्रकार	करारनामा	
(2)मोबदता	3300000	
(3) बाजारभाव(भाडेघटटयाच्या बाबतितपटटाकार आकारजी देतो की पटटेदार ते नमुद्र करावे)	3251900	
(4) भू-मापना,पोटहिस्सा व घरक्रमांक(असत्यास)	1) पालिकचे नाव:कल्पाण-डोबिवलीइतर वर्णन :, इतर माहिती: विभाग क्र.11/46 दर रु.67600/- मौजे आयरे येथील सि टी एस नं.2 ते 8 व 169 ते 178 व 295 ते 300,पा मिळकतीवरील चंद्रकांत रेसिडेन्सी कॉ ऑप हौसिंग सोसायटी(नियोजित)मधील सदनिका क्र. 1104 अकरावा मजला क्षेत्र 32.45 चौरस मीटर कार्पेट + 8.23 चौरस मीटर प्रस्तावित बंधिस्त बाल्कनी सहित(P51700052882)( ( C.T.S. Number : 2 TO 8, 169 TO 178, 295 TO 300 ; ) )	
(5) প্রস্কৃতজ	32.45 चौ.मीटर	
(6)आकारणी किंवा जुडी देण्यात असेत तेव्हा.		
(७) दस्तऐवज करुन देषा-याःतिहून ठेवषा-या पक्षकाराचे नाव किंवा दिवाणी न्यापालपाचा हुकुमनामा किंवा आदेश असल्यास,प्रतिवादिचे नाव व पता.	1): नाव:-मे. अमोघ कन्स्ट्रब्धन तर्फे भागीदार श्री वैभव मोतीराम ठाकूर - वय:-44 पता:-प्लॉट नं: दुकान क्र.२ , माळा नं: -, इमारतीचे नाव: चिंतामणी सोसायटी , ब्लॉक नं: पंडित दीनदयाळ मार्ग , रोड नं: विष्णूनगर डोबिवती पश्चिम , महाराष्ट्र, THANE. पिन कोड:-421202 पेन नं:-ABVFA3473H	
(8)दस्तऐकन करुन घेणा-या पक्षकाराचे व किंवा दिवाणी न्यायातयाचा हुकुमनामा किंवा आदेश असत्यास,प्रतिवादिचे नाव व पता	1): नाव:-रूपा विनोद देदिया वय:-53; पता:-प्तॉट नं: २५, माळा नं: तिसरा मजता , इमारतीचे नाव: परणुराम सदन -१, ब्लॉक नं: संगीता वाडी., रोड नं: शिव मंदिर रोड,वॉबिवती पूर्व , महाराष्ट्र, THANE. पिन कोड:-421201 पैंग नं:-ASIPD33201 2): नाव:-रंजनबाता दामजी मातदे वय:-63; पत्ता:-प्लॉट नं: २५, माळा नं: तिसरा मजला , इमारतीचे नाव: परणुराम सदन -१ , ब्लॉक नं: संगीता वाडी., रोड नं: शिव मंदिर रोड,डॉबिवती पूर्व , महाराष्ट्र, THANE. पिन कोड:-421201 पॅन नं:-CLPPG6439P	
(९) दस्तऐवज करुन दिल्पाचा दिनांक	26/03/2024	
(10)दस्त नोंदणी केल्याचा दिनांक	26/03/2024	
(11)अनुक्रमांक,खंड व पृष्ठ	4318/2024	
(12)बाजारभावाप्रमाने मुद्रांक शुल्क	231000	
(13)बाजारभावाप्रमाने नोंदणी शुल्क	30000	
(14)शेरा		
मुल्यांकनासाठी विचारात घेततेता तपशीत:-:		•





### **DEFINITION OF VALUE FOR THIS SPECIFIC PURPOSE**

This exercise is to assess Fair Market Value of the property under reference as on 11th March 2025

The term Value is defined as:

"The most probable price, as of a specified date, in cash, terms equivalent to cash, or in other precisely revealed terms for which the specified property rights would sell after reasonable exposure in a competitive market under all conditions requisite to a fair sale, with the buyer and seller each acting prudently knowledgeably and for self interest assuming that neither is under undue duress".

Fundamental assumptions and conditions presumed in this definition are:

- 1. Buyer and seller are motivated by self-interest.
- 2. Buyer and seller are well informed and are acting prudently.
- 3. The property is exposed for a reasonable time on the open market.
- 4. Payment is made in cash or equivalent or in specified financing terms.

### **UNDER LYING ASSUMPTIONS**

- 1. We assume no responsibility for matters of legal nature affecting the property appraised or the title thereto, nor do we render our opinion as to the title, which is assumed to be good and marketable.
- 2. The property is valued as though under responsible ownership.
- 3. It is assumed that there are no hidden or unapparent conditions of the subsoil or structure that would render it more or less valuable. No responsibility is assumed for such conditions or for engineering that might be required to discover such factors.
- 4. There is no direct/ indirect interest in the property valued.
- 5. The rates for valuation of the property are in accordance with the Govt. approved rates and prevailing market rates.





### **DECLARATION OF PROFESSIONAL FEES CHARGED**

We hereby declare that, our professional fees are not contingent upon the valuation findings. However, if the statute AND/OR clients demands that, the fees should be charged on the percentage of assessed value then, with the full knowledge of the AND/OR end user, it is being charged accordingly.

### **VALUATION OF THE PROPERTY PREMISES**

Considering various parameters recorded herein above, existing economic scenario, and the information that is available with reference to the development of neighborhood and method selected for valuation, we are of the opinion that, the property premises can be assessed and valued for banking purpose as on day for ₹ 35,76,500.00 (Rupees Thirty Five Lakhs Seventy Six Thousands Five Hundred Only).

For VASTUKALA CONSULTANTS (I) PVT. LTD.

Director Auth. Sign.

Manoj Chalikwar
Govt. Reg. Valuer
Chartered Engineer (India)
Reg. No. IBBI/RV/07/2018/10366
Cosmos Bank Empanelment No.: HO/Credit/87/2022-23



