

# Vastukala Consultants (I) Pvt. Ltd.

# Valuation Report of the Immovable Property



# **Details of the property under consideration:**

Name of Owner: Shri. Anil Dattatraya Joshi & Sau. Vasudha Anil Joshi

Residential Flat No. 04, Ground Floor, "Atharava Apartment", Near Shri Swami Samarth Kendra, Rathchakra Society, Indira Nagar, Plot No. 2+3, Off Wadala - Pathardi Road, Village - Wadala, Taluka - Nashik, District - Nashik, Nashik, PIN Code - 422 009, State - Maharashtra, Country - India.

Latitude Longitude: 19°58'19.2"N 73°47'9.6"E

# **Intended User:**

State Bank of India
CIDCO Colony Vilholi Branch

Lekha Nagar Bus Stop Nashik 422009



Nashik: 4, 1st Floor, Madhusha Elite, Vrundavan Nagar, Jatra Nandu Naka Link Road, Adgaon, Nashik-422003 (M.S.), INDIA

Email: nashik@vastukala..co.in| Tel : +91 253 4068262/98903 80564

Our Pan India Presence at:

NandedNandedNasNas

Auranaabad

♦ Thane♦ Ahmed♦ Rajkot♦ Pune♦ Indore

♦ Ahmedabad♦ Delhi NCR♦ Rajkot♦ Raipur♦ Jaipur

## Regd. Office

B1-001, U/B Floor, BOOMERANG, Chandivali Farm Road, Powai, Andheri East, **Mumbai**:400072, (M.S), India



mumbai@vastukala.co.in
www.vastukala.co.in



# Vastukala Consultants (I) Pvt. Ltd.

Page 2 of 25

Vastu/Nashik/02/2025/014078/2310365 03/4-15-RVBS Date: 03.02.2025

# **VALUATION OPINION REPORT**

This is to certify that the property bearing Residential Flat No. 04, Ground Floor, "Atharava Apartment", Near Shri Swami Samarth Kendra, Rathchakra Society, Indira Nagar, Plot No. 2+3, Off Wadala - Pathardi Road, Village -Wadala, Taluka - Nashik, District - Nashik, Nashik, PIN Code - 422 009, State - Maharashtra, Country - India belongs to Shri. Anil Dattatraya Joshi & Sau. Vasudha Anil Joshi.

Boundaries		Building	Flat
North		Plot No. 4	Flat No. 03
South	:	Plot No. 1	Marginal Space
East	:	Plot No. 7&8	Marginal Space
West		7.50 Mtrs. Wide Colony Road	Parking & Flat No. 02

Considering various parameters recorded, existing economic scenario, and the information that is available with reference to the development of neighbourhood and method selected for valuation, we are of the opinion that, the property premises can be assessed for this particular purpose at ₹ 30,17,400.00 (Rupees Thirty Lakh Seventeen Thousand Four Hundred Only).

The valuation of the property is based on the documents produced by the concern. Legal aspects have not been taken into considerations while preparing this report.

Hence certified

For VASTUKALA CONSULTANTS (I) PVT. LTD.

Director

Auth. Sign.



#### Manoj Chalikwar

Govt. Reg. Valuer Chartered Engineer (India) Reg. No. IBBI/RV/07/2018/10366

State Bank of India Empanelment No.: NZO /CR/22-23/39

Encl.: Valuation report



Nashik: 4, 1st Floor, Madhusha Elite, Vrundavan Nagar, Jatra Nandu Naka Link Road, Adgaon, Nashik-422003 (M.S.), INDIA

Email: nashik@vastukala..co.in| Tel: +91 253 4068262/98903 80564

Our Pan India Presence at: Thane Mumbai

Ahmedabad Opelhi NCR Nashik Raikot Raipur Aurangabad Pune Jaipur Indore

#### Regd. Office

B1-001, U/B Floor, BOOMERANG, Chandivali Farm Road, Powai, Andheri East, Mumbai: 400072, (M.S), India



mumbai@vastukala.co.in www.vastukala.co.in

# Vastukala Consultants India Pvt. Ltd.

4, 1st Floor, Madhusha Elite, Vrundavan Nagar, Jatra - Nandur Naka Link Road, Adgaon, Nashik - 422003

To,
The Branch Manager,
State Bank of India
CIDCO Colony Vilholi Branch
Lekha Nagar Bus Stop Nashik 422009

# **VALUATION REPORT (IN RESPECT OF FLAT)**

	General				
1	Purpos	se for which the valuation is made	::	To assess Fair Market Value of the property for Banking Purpose Purpose.	
2	a)	Date of inspection	:	01.02.2025	
	b)	Date of which the valuation is made	:	03.02.2025	
3	List of (I)	Others(The Developers) And Shri. Anil Date Copy of Occupancy Certificate No.Java Municipal Corporation.	Dated 24.11.2004 between Mr. Sudhir Shankar Deshpande & aya Joshi & Sau. Vasudha Anil Joshi(The buyer).  Jo. NRRV/ Cidco/ 248 Dated 15.12.2001 issued by Nashik No.undefined Dated 15.01.2022issued by Er. Abhijeet Natha		
4	with Ph	of the owner(s) and his / their address (es) none no. (details of share of each owner in f joint ownership)		Shri. Anil Dattatraya Joshi & Sau. Vasudha Anil Joshi Residential Flat No. 04, Ground Floor, "Atharava Apartment", Near Shri Swami Samarth Kendra, Rathchakra Society, Indira Nagar, Plot No. 2+3, Off Wadala - Pathardi Road, Village - Wadala, Taluka - Nashik, District - Nashik, Nashik, PIN Code - 422 009, State - Maharashtra, Country - India.  Contact Person: Shri. Anil Dattatraya Joshi (owner) Mobile No. 9011091258  Joint Ownership Details of ownership share is not available	
5		escription of the property (Including nold / freehold etc.)	:	The property is a Residential Flat located on Ground Floor. The composition of Residential Flat is 2 Bedroom + Living Room + Kitchen + WC + Bathroom + 2 Passage. (2 BHK) The property is at 8.2 distance from Nashik Road Railway Station.	
6	Location	on of property			
a)	Plot No	o. / Survey No.	:	Plot No - 2+3 New Survey No - 108	
b)	Door N	lo.	:	Residential Flat No. 04	



Valuers & Appraisers
Architects & Architects & Charlette Designers (1)
Lender's Engineer
MH2010 PTO VI

d) Ward / Taluka : Taluka - Nashik e) Mandal / District : District - Nashik f) Date of issue and validity of layout of approved map / plan issuing authority : Approved Building Plan Were Not Provided and Not Verified map / plan is verified in Mandal / District - Nashik : Approved Building Plan Were Not Provided and Not Verified map / plan is verified in Any other comments by our empanelled valuers on authentic of approved plan : Yes - We have taken the area as per Agreement For Sale & other Details with Penvious Valuation Report : Residential Flat No. 04, Ground Floor, "Atharav Apartment", Near Shri Swami Samarth Kendra, Rathchakk Society, Indira Nagar, Plot No. 2-3, Off Walad - Pathara Road, Village - Wadala, Taluka - Nashik, District - Nashik Nashik, PlN Code - 422 009, State - Maharashtra, Country India.    8 City / Town	c)	C.T.S. No. / Village	:	Village - Wadala	
f) Date of issue and validity of layout of approved map / plan issuing authority:  h) Whether genuineness or authenticity of approved map/ plan is verified  i) Any other comments by our empanelled valuers on authentic of approved plan  7 Postal address of the property:  **Residential Flat No. 04, Ground Floor, "Atharav. Apartment", Near Shri Swami Samarth Kendra, Rathchakr. Society, Indira Nagar, Plot No. 2+3, Off Wadala - Pathara Radd, Village - Wadala, Taluka - Nashik, District - Nashik Nashik, PIN Code - 422 009, State - Maharashtra, Country India.  8 City / Town  City - Nashik  Residential area:: No  Industrial area:: No  Industrial area:: No  Classification of the area:: No  (Coming under Corporation limit / Village Panchayat / Municipality:  10 Coming under Corporation limit / Village Panchayat / Municipality:  11 Whether covered under any State / Central Govt. enactments (e.g., Urban Land Ceiling Act) or notified under agency area/ scheduled area / cantonment area:  12 Boundaries of the property:: As per site As per Document North: Plot No. 4  South: Plot No. 1 Plot No. 1  East:: Plot No. 788  Plot No. 788	d)	Ward / Taluka	:	Taluka - Nashik	
map / plan  g) Approved map / plan issuing authority :  h) Whether genuineness or authenticity of approved map/ plan is verified  i) Any other comments by our empanelled valuers on authentic of approved plan  7 Postal address of the property : Residential Flat No. 04, Ground Floor, "Atharav. Apartment", Near Shri Swami Samarth Kendra, Rathchakr. Society, Indira Nagar, Plot No. 2+3, Off Wadala - Pathara Road, Village - Wadala, Taluka - Nashik, District - Nashik Nashik, PlN Code - 422 009, State - Maharashtra, Country India.  8 City / Town	e)	Mandal / District	:	District - Nashik	
h) Whether genuineness or authenticity of approved map/ plan is verified  i) Any other comments by our empanelled valuers on authentic of approved plan  7 Postal address of the property  8 Residential Flat No. 04, Ground Floor, "Atharav. Apartment", Near Shri Swami Samarth Kendra, Rathchakr. Society, Indira Nagar, Plot No. 2+3, Off Wadala - Pathara Road, Village - Wadala, Taluka - Nashik, District - Nashik Nashik, PlN Code - 422 009, State - Maharashtra, Country India.  8 City / Town  City - Nashik  Residential area  Commercial area  i) High / Middle / Poor  ii) Urban / Semi Urban / Rura  Urban  10 Coming under Corporation limit / Village Panchayat / Municipality  Panchayat / Municipality  No  11 Whether covered under any State / Central Govt. enactments (e.g., Urban Land Ceiling Act) or notified under agency area/ scheduled area / cantonment area  12 Boundaries of the property  North  Plot No. 4 Plot No. 4  South  Plot No. 788  Plot No. 788	f)	* *	:	Approved Building Plan Were I	Not Provided and Not Verified
i) Any other comments by our empanelled valuers on authentic of approved plan  7 Postal address of the property  8 Residential Flat No. 04, Ground Floor, "Atharav Apartment", Near Shn Swami Samarth Kendra, Rathchark Society, Indira Nagar, Plot No. 2-3, Off Wadala - Patharc Road, Village - Wadala, Taluka - Nashik, District - Nashik Nashik, PlN Code - 422 009, State - Maharashtra, Country India.  8 City / Town  City - Nashik  Residential area  : No  Industrial area  : No  Classification of the area  i) High / Middle / Poor  ii) Urban / Semi Urban / Rura  Urban  10 Coming under Corporation limit / Village Panchayat / Municipality / Municipality / Municipality / Cantrol Mashik Municipal Corporation  11 Whether covered under any State / Central Govt. enactments (e.g., Urban Land Ceiling Act) or notified under agency area/ scheduled area / cantonment area  12 Boundaries of the property  Residential Flat No. 04, Ground Floor, "Atharav Apartment", Near Shn Swami Samarth Kendra, Rathchara Road, Village - Wadala Nashik Municipal Corporation  No  And Classification of the area  ii) Urban / Semi Urban / Rura  Urban  10 Coming under Corporation limit / Village Ranchayat / Municipality August Apartment (e.g., Urban Land Ceiling Act) or notified under agency area/ scheduled area / cantonment area  12 Boundaries of the property  As per site  As per Document  North  Plot No. 4  Plot No. 788	g)	Approved map / plan issuing authority	:		
on authentic of approved plan  other Details with Pervious Valuation Report  Residential Flat No. 04, Ground Floor, "Atharav. Apartment", Near Shri Swami Samarth Kendra, Rathchakr. Society, Indira Nagar, Plot No. 2+3, Off Wadala - Patharc Road, Village - Wadala, Taluka - Nashik, District - Nashik Nashik, PlN Code - 422 009, State - Maharashtra, Country India.  City / Town  City - Nashik  Residential area  : No  Industrial area  : No  Glassification of the area  i) High / Middle / Poor  Middle Class  ii) Urban / Semi Urban / Rura  Urban  Coming under Corporation limit / Village Panchayat / Municipality  Whether covered under any State / Central Govt. enactments (e.g., Urban Land Ceiling Act) or notified under agency area/ scheduled area / cantonment area  12 Boundaries of the property  South  Plot No. 4  Plot No. 1  Plot No. 788  Plot No. 788	h)		:	Approved Building Plan Were I	Not Provided and Not Verified
Apartment", Near Shri Swami Samarth Kendra, Rathchakr, Society, Indira Nagar, Plot No. 2+3, Off Wadala - Pathare Road, Village - Wadala, Taluka - Nashik, District - Nashik Nashik, PlN Code - 422 009, State - Maharashtra, Country India.  8	i)	·	:		. •
Residential area : Yes : No	7	Postal address of the property		Apartment", Near Shri Swam Society, Indira Nagar, Plot No Road, Village - Wadala, Talu Nashik, PIN Code - 422 009, S	i Samarth Kendra, Rathchakra o. 2+3, Off Wadala - Pathardi ka - Nashik, District - Nashik,
Commercial area : No Industrial area : No Industrial area : No  Classification of the area i) High / Middle / Poor ii) Urban / Semi Urban / Rura Urban  Coming under Corporation limit / Village Panchayat / Municipality  Whether covered under any State / Central Govt. enactments (e.g., Urban Land Ceiling Act) or notified under agency area/ scheduled area / cantonment area  Repersite As per site As per Document North : Plot No. 4 Plot No. 4  South : Plot No. 1 Plot No. 1  East : Plot No. 788	8	City / Town		City - Nashik	
Industrial area : No  Classification of the area  i) High / Middle / Poor  Middle Class  ii) Urban / Semi Urban / Rura  Urban  Coming under Corporation limit / Village Panchayat / Municipality  Whether covered under any State / Central Govt. enactments (e.g., Urban Land Ceiling Act) or notified under agency area/ scheduled area / cantonment area  12 Boundaries of the property : As per site As per Document  North : Plot No. 4 Plot No. 4  South : Plot No. 1 Plot No. 1  East : Plot No. 7&8		Residential area	:	Yes	
9 Classification of the area i) High / Middle / Poor Middle Class ii) Urban / Semi Urban / Rura Urban  10 Coming under Corporation limit / Village Panchayat / Municipality  11 Whether covered under any State / Central Govt. enactments (e.g., Urban Land Ceiling Act) or notified under agency area/ scheduled area / cantonment area  12 Boundaries of the property  13 Plot No. 4  14 Plot No. 4  South  15 Plot No. 1  16 Plot No. 1  17 Plot No. 1  18 Plot No. 7&8		Commercial area	:\	No	
ii) High / Middle / Poor  ii) Urban / Semi Urban / Rura  Urban  Coming under Corporation limit / Village Panchayat / Municipality  Whether covered under any State / Central Govt. enactments (e.g., Urban Land Ceiling Act) or notified under agency area/ scheduled area / cantonment area  12 Boundaries of the property  South  Plot No. 4  Plot No. 4  Plot No. 1  East  Plot No. 7&8  Plot No. 7&8		Industrial area	:/	No	1
ii) Urban / Semi Urban / Rura  Urban  Coming under Corporation limit / Village Panchayat / Municipality  Whether covered under any State / Central Govt. enactments (e.g., Urban Land Ceiling Act) or notified under agency area/ scheduled area / cantonment area  Boundaries of the property  Raper site  As per Document  North  Plot No. 4  Plot No. 4  South  East  Plot No. 7&8  Plot No. 7&8	9	Classification of the area			2
10 Coming under Corporation limit / Village Panchayat / Municipality : Village - Wadala Nashik Municipal Corporation  11 Whether covered under any State / Central Govt. enactments (e.g., Urban Land Ceiling Act) or notified under agency area/ scheduled area / cantonment area  12 Boundaries of the property : As per site As per Document  North : Plot No. 4 Plot No. 4  South : Plot No. 1 Plot No. 1  East : Plot No. 7&8 Plot No. 7&8		i) High / Middle / Poor		Middle Class	11/
Panchayat / Municipality  Nashik Municipal Corporation  Whether covered under any State / Central Govt. enactments (e.g., Urban Land Ceiling Act) or notified under agency area/ scheduled area / cantonment area  12 Boundaries of the property  : As per site  As per Document  North  : Plot No. 4  Plot No. 4  South  East  : Plot No. 7&8  Plot No. 7&8		ii) Urban / Semi Urban / Rura		Urban	- 1//
enactments (e.g., Urban Land Ceiling Act) or notified under agency area/ scheduled area / cantonment area  12 Boundaries of the property : As per site As per Document  North : Plot No. 4 Plot No. 4  South : Plot No. 1 Plot No. 1  East : Plot No. 7&8 Plot No. 7&8	10		:/		
North         :         Plot No. 4         Plot No. 4           South         :         Plot No. 1         Plot No. 1           East         :         Plot No. 7&8         Plot No. 7&8	11	enactments (e.g., Urban Land Ceiling Act) or notified under agency area/ scheduled area /		No	
South   :   Plot No. 1   Plot No. 1	12	Boundaries of the property	:	As per site	As per Document
East : Plot No. 7&8 Plot No. 7&8		North	:	Plot No. 4	Plot No. 4
		South	:	Plot No. 1	Plot No. 1
West : 7.50 Mtrs. Wide Colony Road 7.50 Mtrs. Wide Colony Road		East	:	Plot No. 7&8	Plot No. 7&8
		West	:	7.50 Mtrs. Wide Colony Road	7.50 Mtrs. Wide Colony Road
13 Dimensions of the site : N. A. as property under consideration is a Residential Flat in a building.	13	Dimensions of the site	:		eration is a Residential Flat in
: As per the Deed As per Actuals			:	As per the Deed	As per Actuals





	North	:	Flat No. 03	Flat No. 03
	South	:	Marginal Space	Marginal Space
	East	:	Marginal Space	Marginal Space
	West	:	Parking & Flat No. 02	Parking & Flat No. 02
14	Extent of the site	:	Carpet Area in Sq. Ft. = 535.96 (Area as per Site measuremen Built Up Area in Sq. Ft. = 705.0 (Area As Per Agreement for sa	t) 00
14.1	Latitude, Longitude & Co-ordinates of Flat	:	19°58'19.2"N 73°47'9.6"E	
15	Extent of the site considered for Valuation (least of 13A& 13B)		Built Up Area in Sq. Ft. = 705 ( Area As Per Agreement for	
16	Whether occupied by the owner / tenant? If occupied by tenant since how long? Rent received per month.	:	Owner Occupied	(TM)
II	APARTMENT BUILDING			
1.	Nature of the Apartment	:	Residential	
2.	Location			
	C.T.S. No.	:		
	Block No.	V	- / / / / / /	1)
	Ward No.	\\		
	Village / Municipality / Corporation		Village - Wadala, Nashik Municipal Corporation	1
	Door No., Street or Road (Pin Code)	:	Apartment", Near Shri Swam Society, Indira Nagar, Plot N Road, Village - Wadala, Talu	Ground Floor, "Atharava i Samarth Kendra, Rathchakra o. 2+3, Off Wadala - Pathardi ka - Nashik, District - Nashik, State - Maharashtra, Country -
3.	Description of the locality Residential / Commercial / Mixed		Residential cum Commercial	
4.	Year of Construction	:	2001 (As per occupancy certification)	cate)
5.	Number of Floors	1:	Ground + 2 Upper Floors	
6.	Type of Structure	:	R.C.C. Framed Structure	
7.	Number of Dwelling units in the building	:	Ground Floor is having 4 Flats	
8.	Quality of Construction	:	Normal	
9.	Appearance of the Building	:	Normal	
10.	Maintenance of the Building	:	Normal	



Since 1989





11.	Facilities Available		
	Lift	:	Not Provided
	Protected Water Supply	:	Municipal Water Supply
	Underground Sewerage	:	Connected to Municipal Sewerage System
	Car parking - Open / Covered	:	Covered Car Parking
	Is Compound wall existing?	:	Yes
	Is pavement laid around the Building	:	Yes
III	Residential Flat		
1.	The floor in which the Flat is situated	:	Ground Floor
2.	Door No. of the Flat		Residential Flat No. 04
3.	Specifications of the Flat		(TM)
	Roof	:	R. C. C. Slab
	Flooring	:	Vitrified Tile Flooring
	Doors	:	Teak Wood / Glass Door
	Windows	Ŀ	Aluminium Sliding Windows with window grills
	Fittings	:	Concealed plumbing with C.P. fittings. Electrical wiring with concealed
	Finishing	X	Cement Plastering
4.	House Tax	\	
	Assessment No.	:\	Details Not Provided
	Tax paid in the name of	:	Details Not Provided
	Tax amount	:	Details Not Provided
5.	Electricity Service connection No.	:	Details Not Provided
	Meter Card is in the name of	:	Details Not Provided
6.	How is the maintenance of the Flat?	:	Normal
7.	Sale Deed executed in the name of	:	Shri. Anil Dattatraya Joshi & Sau. Vasudha Anil Joshi
8.	What is the undivided area of land as per Sale Deed?	:	NA
9.	What is the plinth area of the Flat?	:	Built Up Area in Sq. Ft. = 705.00 (Area as per Agreement for sale)
10.	What is the floor space index (app.)	:	As per NMC Norms
11.	What is the Carpet area of the Flat?	:	Carpet Area in Sq. Ft. = 535.96 (Area As per actual site measurement)
12.	Is it Posh / I Class / Medium / Ordinary?	:	Medium



Valuers & Appraisers
Architects de Service Consultates
Consultates
Lender's Engineer
MY2010 PTC101

13.	Is it being used for Residential or Commercial purpose?	:	Residential Purpose
14.	Is it Owner-occupied or let out?	:	Owner Occupied
15.	If rented, what is the monthly rent?	:	6,300/- (Expected rental income per month)
IV	MARKETABILITY		
1.	How is the marketability?	:	Good
2.	What are the factors favoring for an extra Potential Value?	:	Located in developing area
3.	Any negative factors are observed which affect the market value in general?	:	NA
V	Rate	漢	
1.	After analyzing the comparable sale instances, what is the composite rate for a similar Flat with same specifications in the adjoining locality? - (Along with details / reference of at - least two latest deals / transactions with respect to adjacent properties in the areas)	:	₹ 4980/- to ₹ 6370/- per Sq. Ft. on Carpet Area ₹ 4150/- to ₹ 5308/- per Sq. Ft. on Built Up Area
2.	Assuming it is a new construction, what is the adopted basic composite rate of the Flat under valuation after comparing with the specifications and other factors with the Flat under comparison (give details).	:	₹ 5,000/- per Sq. Ft. on Built Up Area
3.	Break – up for the rate	: \	
	I. Building + Services		₹ 2,000/- per Sq. Ft.
	II. Land + others	:	₹ 3,000/- per Sq. Ft.
4.	Guideline rate obtained from the Registrar's Office for new property (an evidence thereof to be enclosed)		₹ 38,700/- per Sq. M. i.e. ₹ 3,595/- per Sq. Ft.
	Guideline rate(an evidence thereof to be enclosed)	:	₹ 33,036/- per Sq. M. i.e. ₹ 3,069/- per Sq. Ft.
5.	In case of variation of 20% or more in the valuation proposed by the Valuer and the Guideline value provided in the State Govt. notification or Income Tax Gazette justification on variation has to be given	:	No justification require as variation is less than 20%
VI	COMPOSITE RATE ADOPTED AFTER DEPRECIATION		
а	Depreciated building rate		
	Replacement cost of Flat with Services (v(3)i)	:	₹ 2,000/- per Sq. Ft.
	Age of the building	:	24 years
	•	-	



Since 1989





	Life of the building estimated	:	36 years Subject to proper, preventive periodic maintenance & structural repairs.
	Depreciation percentage assuming the salvage value as 10%	:	36.00%
	Depreciation Ratio of the building		-
b	Total composite rate arrived for Valuation		
	Depreciated building rate VI (a)	:	₹ 1,280/- per Sq. Ft.
	Rate for Land & other V (3) ii	:	₹ 3,000/- per Sq. Ft.
	Total Composite Rate	:	₹ 4,280/- per Sq. Ft.
	Remarks		Yes - We have taken the area as per Agreement For Sale & other Details considered form the Pervious Valuation Report

# **Details of Valuation:**

No.	Description	Qty.	Rate per unit (₹)	Estimated Value (₹)
1	Present value of the Flat	705.00 Sq. Ft.	4,280.00	30,17,400.00
2	Wardrobes			. \
3	Showcases			
4	Kitchen arrangements			
5	Superfine finish			7
6	Interior Decorations			Ps/
7	Electricity deposits / electrical fittings, etc.			1//
8	Extra collapsible gates / grill works, etc.			1 1
9	Potential value, if any		A.	./
10	Others / Car Parking			
	Total value / Fair market value of the proper	ty		30,17,400.00
	Realizable value of the property	28,66,530.00		
	Distress value of the property	24,13,920.00		
	Insurable value of the property (705.00 X 2,0	14,10,000.00		
	Guideline value of the property (705.00 X 3,0	21,63,645.00		





# **Justification for Price / Rate**

The Market Value of the property is based on facts of markets discovered by us during our enquiries, however the government rate value in this case is less than the market value arrived by us. We are of the opinion that the value arrive by us will prove to be correct if an Auction of the subject property is carried out. As far as Market Value in Index II is concerned, it is not possible to comment on same, may be government rates are fixed by sampling during same point of time in part and whereas, Market values change every month.

In most of the cases the actual deal amount or Transaction value is not reflected in Index II because of various Market practices. As Valuer, we always try to give a value which is correct reflection of actual transaction value irrespective of any factors in market.

# Method of Valuation / Approach

The sales comparison approach uses the market data of sale prices to estimate the value of a real estate property. Property valuation in this method is done by comparing a property to other similar properties that have been recently sold. Comparable properties, also known as comparables, or comps, must share certain features with the property in question. Some of these include physical features such as square footage, number of rooms, condition, and age of the building; however, the most important factor is no doubt the location of the property. Adjustments are usually needed to account for differences as no two properties are exactly the same. To make proper adjustments when comparing properties, real estate appraisers must know the differences between the comparable properties and how to value these differences. The sales comparison approach is commonly used for Residential Flat, where there are typically many comparables available to analyze. As the property is a Residential Flat, we have adopted Sale Comparison Approach Method for the purpose of valuation .The Price for similar type of property in the nearby vicinity is in the range of \$4,980/- to \$6,370/- per Sq. Ft. on Carpet Area / \$4,150/- to \$5,308/- per Sq. Ft. on BuiltUp Area. Considering the rate with attached report , current market conditions , demand and supply position, Flat size, location, upswing in real estate prices , sustained demand for Residential Flat, all round development of Residential and Commercial application in the locality etc. We estimate \$4,280.00 per Sq. Ft. on Built Up Area for valuation.

Impending threat of acquisition by government for road widening / publics service purposes, sub merging & applicability of CRZ provisions (Distance from sea-cost / tidal level must be incorporated) and their effect on	
Saleability	Good
Likely rental values in future	6,300/- (Expected rental income per month)
Any likely income it may generate	Rental Income





# **Actual Site Photographs**







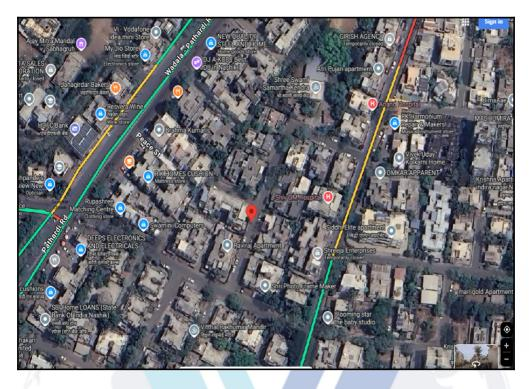




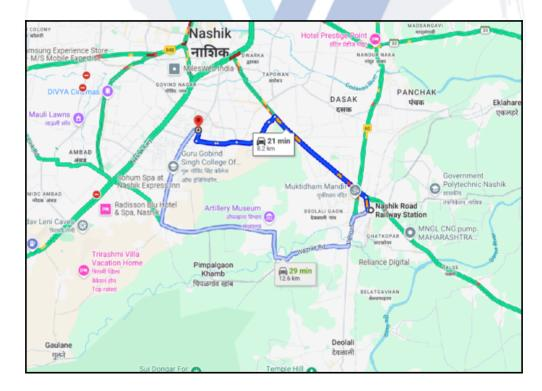




# **Route Map of the property**



Note: Red Place mark shows the exact location of the property



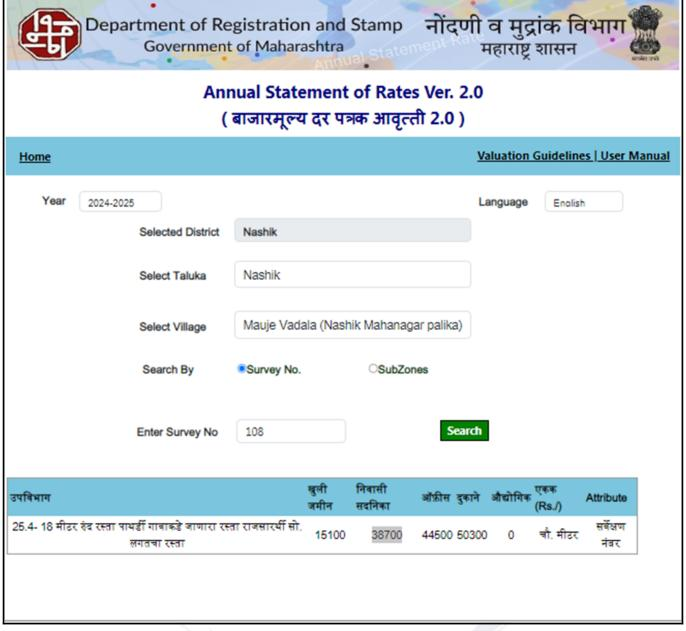
Longitude Latitude: 19°58'19.2"N 73°47'9.6"E

Note: The Blue line shows the route to site distance from nearest Railway Station (Nashik Road - 8.2).





# **Ready Reckoner Rate**



				<b>-</b>
Stamp Duty Ready Reckoner Market Value Rate for Flat	38700			
No Increase onFlat Located on Ground Floor	-			
Stamp Duty Ready Reckoner Market Value Rate (After Increase/Decrease) (A)	38,700.00	Sq. Mtr.	3,595.00	Sq. Ft.
Stamp Duty Ready Reckoner Market value Rate for Land (B)	15100			
The difference between land rate and building rate(A-B=C)	23,600.00			
Percentage after Depreciation as per table(D)	24%			
Rate to be adopted after considering depreciation [B + (C X D)]	33,036.00	Sq. Mtr.	3,069.00	Sq. Ft.

#### **Building not having lift**

The following table gives the valuation of residential building / flat / commercial unit / office in such building on above floor where there is no lift. Depending upon the floor, ready reckoner rates will be reduced.

Floor on which flat is Located	Rate to be adopted
	·



Since 1989





a)	Ground Floor / Stilt / Floor	100%
b)	First Floor	95%
c)	Second Floor	90%
d)	Third Floor	85%
e)	Fourth Floor and above	80%

**Depreciation Percentage Table** 

Completed Age of Building in Years	Value in percent after depreciation	
	R.C.C Structure / other Pukka Structure	Cessed Building, Half or Semi-Pukka Structure & Kaccha Structure.
0 to 2 Years	100%	100%
Above 2 & up to 5 Years	95%	95%
Above 5 Years	After initial 5 year for every year 1% depreciation is to be considered. However maximum deduction available as per this shall be 70% of Market Value rate  After initial 5 year for every ye depreciation is to be considered. maximum deduction available as per be 85% of Market Value rate	

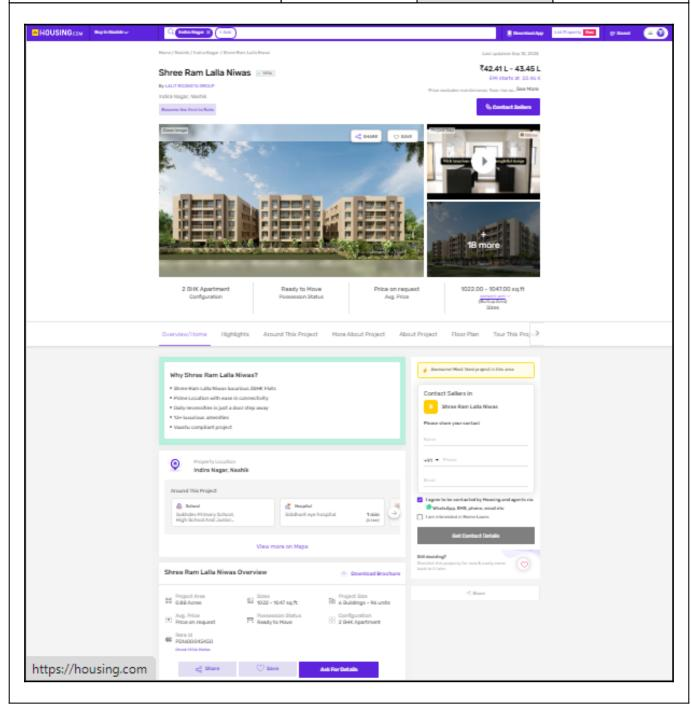






# **Price Indicators**

Property	Flat		
Source	Housing.Com		
Floor	-		
	Carpet	Built Up	Saleable
Area	851.67	1,022.00	1,226.40
Percentage	-	20%	20%
Rate Per Sq. Ft.	₹4,980.00	₹4,150.00	₹3,458.00

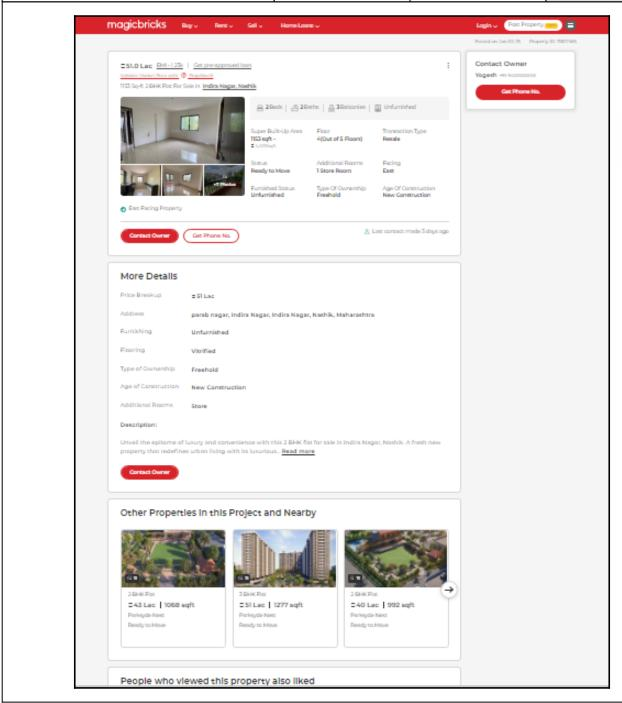






# **Price Indicators**

Property	Flat		
Source	magic bricks		
Floor	-		
	Carpet	Built Up	Saleable
Area	800.69	960.83	1,153.00
Percentage	-	20%	20%
Rate Per Sq. Ft.	₹6,370.00	₹5,308.00	₹4,423.00







As a result of my appraisal and analysis, it is my considered opinion that the value of the above property in the prevailing condition with aforesaid specifications is ₹30,17,400.00 (Rupees Thirty Lakh Seventeen Thousand Four Hundred Only). The Realizable Value of the above property is ₹28,66,530.00 (Rupees Twenty Eight Lakh Sixty Six Thousand Five Hundred Thirty Only). The Distress Value is ₹24,13,920.00 (Rupees Twenty Four Lakh Thirteen Thousand Nine Hundred Twenty Only).

Place: Nashik
Date: 03.02.2025

# For VASTUKALA CONSULTANTS (I) PVT. LTD.

Director	Auth. Sign.		TM
Manoj Chalikwar Govt. Reg. Valuer Chartered Engineer (India Reg. No. IBBI/RV/07/2018 State Bank of India Empa			
1	pected the property detailed in the Val	uation Poport dated	
on		ied that the fair and reasonable	market value of the property is
₹	We are sausi	led that the fall and reasonable	market value of the property is
Date	only).	Signa (Name & Designation of t	
Countersigned (BRANCH MANAGER)			
Enclosures			
Declaration-cum-undertaking from the valuer (Annexure-IV)  Attached			



Model code of conduct for valuer - (Annexure V)



Attached

(Annexure-IV)

# **DECLARATION-CUM-UNDERTAKING**

- I, Manoj Chalikwar do hereby solemnly affirm and state that:
  - a. I am a citizen of India.
  - b. I will not undertake valuation of any assets in which I have a direct or indirect interest or become so interested at any time during a period of three years prior to my appointment as valuer or three years after the valuation of assets was conducted by me.
  - c. The information furnished in my valuation report dated 03.02.2025 is true and correct to the best of my knowledge and belief and I have made an impartial and true valuation of the property.
  - d. My engineer Swapnnil Wagh has personally inspected the property on 01.02.2025. The work is not sub-contracted to any other valuer and carried out by myself.
  - e. Valuation report is submitted in the format as prescribed by the bank.
  - f. I have not been depanelled / delisted by any other bank and in case any such depanelment by other banks during my empanelment with you, I will inform you within 3 days of such depanelment.
  - g. I have not been removed / dismissed from service / employment earlier.
  - h. I have not been convicted of any offence and sentenced to a term of imprisonment
  - i. I have not been found guilty of misconduct in my professional capacity.
  - j. I have not been declared to be unsound mind
  - k. I am not an undischarged bankrupt, or has not applied to be adjudicated as a bankrupt;
  - I. I am not an undischarged insolvent.
  - m. I have not been levied a penalty under section 271J of Income-tax Act, 1961 (43 of 1961) and time limit for filing appeal before Commissioner of Income-tax (Appeals) or Income-tax Appellate Tribunal, as the case may be has expired, or such penalty has been confirmed by Income-tax Appellate Tribunal, and five years have not elapsed after levy of such penalty
  - n. I have not been convicted of an offence connected with any proceeding under the Income Tax Act 1961, Wealth Tax Act 1957 or Gift Tax Act 1958 and
  - o. My PAN Card number as applicable is AERPC9086P
  - p. I undertake to keep you informed of any events or happenings which would make me ineligible for empanelment as a valuer
  - q. I have not concealed or suppressed any material information, facts and records and I have made a complete and full disclosure



Since 1989

Vastukala Consultants (I) Pvt. Ltd.

An ISO 9001: 2015 Certified Company

- r. I have read the Handbook on Policy, Standards and procedure for Real Estate Valuation, 2011 of the IBA and this report is in conformity to the 'Standards' enshrined for valuation in the Part B of the above handbook to the best of my ability.
- s. I have read the International Valuation Standards (IVS) and the report submitted to the Bank for the respective asset class is in conformity to the 'Standards' as enshrined for valuation in the IVS in 'General Standards' and 'Asset Standards' as applicable. The valuation report is submitted in the prescribed format of the bank.
- t. I abide by the Model Code of Conduct for empanelment of valuer in the Bank. (Annexure V A signed copy of same to be taken and kept along with this declaration)
- u. My CIBIL Score and credit worthiness is as per Bank's guidelines.
- v. I am a Valuer, who is competent to sign this valuation report.
- w. I will undertake the valuation work on receipt of Letter of Engagement generated from the system (i.e. LLMS / LOS) only.
- x. Further, I hereby provide the following information.





No.	Particulars	Valuer comment
1	background information of the asset being valued;	The property under consideration is purchased by from vide dated .
2	purpose of valuation and appointing authority	As per the request from State Bank of India, CIDCO Colony Vilholi Branch to assess Fair Market Value value of the property for Banking Purpose purpose
3	identity of the valuer and any other experts involved in the valuation;	Manoj Chalikwar - Regd. Valuer Swapnnil Wagh - Valuation Engineer Binumon Moozhickal - Technical Manager Rishidatt Yadav - Technical Officer
4	disclosure of valuer interest or conflict, if any;	We have no interest, either direct or indirect, in the property valued. Further to state that we do not have relation or any connection with property owner / applicant directly or indirectly. Further to state that we are an independent Valuer and in no way related to property owner / applicant
5	date of appointment, valuation date and date of report;	Date of Appointment - 03.02.2025 Valuation Date - 03.02.2025 Date of Report - 03.02.2025
6	inspections and/or investigations undertaken;	Physical Inspection done on - 01.02.2025
7	nature and sources of the information used or relied upon;	Market Survey at the time of site visit Ready Reckoner rates / Circle rates Online search for Registered Transactions Online Price Indicators on real estate portals Enquiries with Real estate consultants Existing data of Valuation assignments carried out by us
8	Procedures adopted in carrying out the valuation and valuation standards followed;	Sales Comparative Method
9	restrictions on use of the report, if any;	This valuation is for the use of the party to whom it is addressed and for no other purpose. No responsibility is accepted to any third party who may use or rely on the whole or any part of this valuation. The valuer has no pecuniary interest that would conflict with the proper valuation of the property.
10	major factors that were taken into account during the valuation;	current market conditions, demand and supply position, Residential Flat size, location, upswing in real estate prices, sustained demand for Residential Flat, all round development of commercial and Commercial application in the locality etc.
11	major factors that were not taken into account during the valuation;	-
12	Caveats, limitations and disclaimers to the extent they explain or elucidate the limitations faced by valuer, which shall not be for the purpose of limiting his responsibility for the valuation report.	Attached





# Assumptions, Disclaimers, Limitations & Qualifications

## Value Subject to Change

The subject appraisal exercise is based on prevailing market dynamics as on **3rd February 2025** and does not take into account any unforeseeable developments which could impact the same in the future.

### Our Investigations

We are not engaged to carry out all possible investigations in relation to the subject property. Where in our report we identify certain limitations to our investigations, this is to enable the reliant party to instruct further investigations where considered appropriate or where we recommend as necessary prior to reliance. Nashik Branch (VCIPL) is not liable for any loss occasioned by a decision not to conduct further investigations.

### **Assumptions**

Assumptions are a necessary part of undertaking valuations. Vastukala Consultants India Pvt. Ltd. adopts assumptions for the purpose of providing valuation advice because some matters are not capable of accurate calculations or fall outside the scope of our expertise, or out instructions. The reliant party accepts that the valuation contains certain specific assumptions and acknowledge and accept the risk of that if any of the assumptions adopted in the valuation are incorrect, then this may have an effect on the valuation.

# Information Supplied by Others

The appraisal is based on the information provided by the client. The same has been assumed to be correct and has been used for appraisal exercise. Where it is stated in the report that another party has supplied information to VCIPL, this information is believed to be reliable but VCIPL can accept no responsibility if this should prove not to be so.

#### **Future Matters**

To the extent that the valuation includes any statement as to a future matter, that statement is provided as an estimate and/or opinion based on the information known to VCIPL at the date of this document. VCIPL does not warrant that such statements are accurate or correct.

#### Map and Plans

Any sketch, plan or map in this report is included to assist the reader while visualising the property and assume no responsibility in connection with such matters.

#### **Site Details**

Based on inputs received from Client's representative and site visit conducted, we understand that the subject property is Residential Flat, admeasuring **705.00 Sq. Ft. Built Up Area** in the name of **Shri. Anil Dattatraya Joshi & Sau. Vasudha Anil Joshi.** Further, VCIPL has assumed that the subject property is free from any encroachment and is available as on the date of the appraisal.

# **Property Title**



Since 1989

Vastukala Consultants (I) Pvt. Ltd.

An ISO 9001: 2015 Certified Company



Based on our discussion with the Client, we understand that the subject property is owned by **Shri. Anil Dattatraya Joshi & Sau. Vasudha Anil Joshi.** For the purpose of this appraisal exercise, we have assumed that the subject property has a clear title and is free from any encumbrances, disputes and claims. VCIPL has made no further enquiries with the relevant local authorities in this regard and does not certify the property as having a clear and marketable title. Further, no legal advice regarding the title and ownership of the subject property has been obtained for the purpose of this appraisal exercise. It has been assumed that the title deeds are clear and marketable.

#### **Environmental Conditions**

We have assumed that the subject property is not contaminated and is not adversely affected by any existing or proposed environmental law and any processes which are carried out on the property are regulated by environmental legislation and are properly licensed by the appropriate authorities.

#### Area

Based on the information provided by the Client's representative, we understand that the Residential Flat, admeasuring **705.00 Sq. Ft. Built Up Area**.

## **Condition & Repair**

In the absence of any information to the contrary, we have assumed that there are no abnormal ground conditions, nor archaeological remains present which might adversely affect the current or future occupation, development or value of the property. The property is free from rat, infestation, structural or latent defect. No currently known deleterious or hazardous materials or suspect techniques will be used in the construction of or subsequent alteration or additions to the property and comments made in the property details do not purport to express an opinion about, or advise upon, the condition of uninspected parts and should not be taken as making an implied representation or statement about such parts.

## Valuation Methodology

For the purpose of this valuation exercise, the valuation methodology used is Direct Comparison Approach Method and proposed Highest and Best Use model is used for analysing development potential.

The Direct Comparison Approach involves a comparison of the property being valued to similar properties that have actually been sold in arms - length transactions or are offered for sale. This approach demonstrates what buyers have historically been willing to pay (and sellers willing to accept) for similar properties in an open and competitive market and is particularly useful in estimating the value of the Flat and properties that are typically traded on a unit basis.

In case of inadequate recent transaction activity in the subject micro-market, the appraiser would collate details of older transactions. Subsequently, the appraiser would analyse rental / capital value trends in the subject micro-market in order to calculate the percentage increase / decrease in values since the date of the identified transactions. This percentage would then be adopted to project the current value of the same.

Where reliance has been placed upon external sources of information in applying the valuation methodologies, unless otherwise specifically instructed by Client and/or stated in the valuation, VCIPL has not independently verified that information and VCIPL does not advise nor accept it as reliable. The person or entity to whom the report is addressed acknowledges and accepts the risk that if any of the unverified information in the valuation is incorrect, then this may have an effect on the



Valuers & Appraisers
Architect & Granders (1)
For Committee (1)
Fo

valuation.

## **Not a Structural Survey**

We state that this is a valuation report and not a structural survey.

#### Other

All measurements, areas and ages quoted in our report are approximate.

## Legal

We have not made any allowances with respect to any existing or proposed local legislation relating to taxation on realization of the sale value of the subject property. VCIPL is not required to give testimony or to appear in court by reason of this appraisal report, with reference to the property in question, unless arrangement has been made thereof. Further, no legal advice on any aspects has been obtained for the purpose of this appraisal exercise.

## **Property specific assumptions**

Based on inputs received from the client and site visit conducted, we understand that the subject property is Residential Flat, admeasuring 705.00 Sq. Ft. Built Up Area.

# ASSUMPTIONS, CAVEATS, LIMITATION AND DISCLAIMERS

- 1. We assume no responsibility for matters of legal nature affecting the property appraised or the title thereto, nor do we render our opinion as to the title, which is assumed to be good and marketable.
- 2. The property is valued as though under responsible ownership.
- 3. It is assumed that the property is free of liens and encumbrances
- 4. It is assumed that there are no hidden or unapparent conditions of the subsoil or structure that would render it more or less valuable. No responsibility is assumed for such conditions or for engineering that might be required to discover such factors.
- 5. There is no direct/ indirect interest in the property valued.
- 6. The rates for valuation of the property are in accordance with the Govt. approved rates and prevailing market rates.





(Annexure-V)

# MODEL CODE OF CONDUCT FOR VALUERS

# **Integrity and Fairness**

- 1. A valuer shall, in the conduct of his/its business, follow high standards of integrity and fairness in all his/its dealings with his/its clients and other valuers.
- 2. A valuer shall maintain integrity by being honest, straightforward, and forthright in all professional relationships.
- 3. A valuer shall endeavour to ensure that he/it provides true and adequate information and shall not misrepresent any facts or situations.
- 4. A valuer shall refrain from being involved in any action that would bring disrepute to the profession.
- 5. A valuer shall keep public interest foremost while delivering his services.

## **Professional Competence and Due Care**

- 6. A valuer shall render at all times high standards of service, exercise due diligence, ensure proper care and exercise independent professional judgment.
- 7. A valuer shall carry out professional services in accordance with the relevant technical and professional standards that may be specified from time to time.
- 8. A valuer shall continuously maintain professional knowledge and skill to provide competent professional service based on up-to-date developments in practice, prevailing regulations / guidelines and techniques.
- 9. In the preparation of a valuation report, the valuer shall not disclaim liability for his/its expertise or deny his/its duty of care, except to the extent that the assumptions are based on statements of fact provided by the company or its auditors or consultants or information available in public domain and not generated by the valuer.
- 10. A valuer shall not carry out any instruction of the client insofar as they are incompatible with the requirements of integrity, objectivity and independence.
- 11. A valuer shall clearly state to his client the services that he would be competent to provide and the services for which he would be relying on other valuers or professionals or for which the client can have a separate arrangement with other valuers.

### Independence and Disclosure of Interest

- 12. A valuer shall act with objectivity in his/its professional dealings by ensuring that his/its decisions are made without the presence of any bias, conflict of interest, coercion, or undue influence of any party, whether directly connected to the valuation assignment or not.
- 13. A valuer shall not take up an assignment if he/it or any of his/its relatives or associates is not independent in terms of association to the company.



Since 1989 Vastukala Consultants (I)

- 14. A valuer shall maintain complete independence in his/its professional relationships and shall conduct the valuation independent of external influences.
- 15. A valuer shall wherever necessary disclose to the clients, possible sources of conflicts of duties and interests, while providing unbiased services
- 16. A valuer shall not deal in securities of any subject company after any time when he/it first becomes aware of the possibility of his / its association with the valuation, and in accordance with the Securities and Exchange Board of India (Prohibition of Insider Trading)Regulations,2015 or till the time the valuation report becomes public, whichever is earlier.
- 17. A valuer shall not indulge in 'mandate snatching' or offering 'convenience valuations' in order to cater to a company or client's needs.
- 18. As an independent valuer, the valuer shall not charge success fee.
- 19. In any fairness opinion or independent expert opinion submitted by a valuer, if there has been a prior engagement in an unconnected transaction, the valuer shall declare the association with the company during the last five years.

# Confidentiality

20. A valuer shall not use or divulge to other clients orany other party any confidential information about the subject company, which has come to his / itsknowledge without proper and specific authority or unless there is a legal or professional right or duty to disclose.

## **Information Management**

- 21. A valuer shall ensure that he/ it maintains written contemporaneous records for any decision taken, the reasons for taking the decision, and the information and evidence in support of such decision. This shall be maintained so as to sufficiently enable a reasonable person to take a view on the appropriateness of his /its decisions and actions.
- 22. A valuer shall appear, co-operate and be available for inspections and investigations carried out by the authority, any person authorised by the authority, the registered valuers organisation with which he/it is registered or any other statutory regulatory body.
- 23. A valuer shall provide all information and records as may be required by the authority, the Tribunal, Appellate Tribunal, the registered valuers organisation with which he/it is registered, or any other statutory regulatorybody.
- 24. A valuer while respecting the confidentiality of information acquired during the course of performing professional services, shall maintain proper working papers for a period of three years or such longer period as required in its contract for a specific valuation, for production before a regulatory authority or for a peer review. In the event of a pending case before the Tribunal or Appellate Tribunal, the record shall be maintained till the disposal of the case.



Valuers & Appraisers
Architect & Experience Charles Ch

#### Gifts and hospitality:

- 25. A valuer or his / its relative shall not accept gifts or hospitality which undermines or affects his independence as a valuer. Explanation: For the purposes of this code the term 'relative' shall have the same meaning as defined in clause (77) of Section 2 of the Companies Act, 2013 (18 of 2013).
- 26. valuer shall not offer gifts or hospitality or a financial or any other advantage to a public servant or any other person with a view to obtain or retain work for himself / itself, or to obtain or retain an advantage in the conduct of profession for himself / itself.

#### Remuneration and Costs.

- 27. A valuer shall provide services for remuneration which is charged in a transparent manner, is a reasonable reflection of the work necessarily and properly undertaken, and is not inconsistent with the applicable rules.
- 28. A valuer shall not accept any fees or charges otherthan those which are disclosed in a written contract with the person to whom he would be rendering service.

# Occupation, employability and restrictions

- 29. A valuer shall refrain from accepting too many assignments, if he/it is unlikely to be able to devote adequate time to each of his/ its assignments.
- 30. A valuer shall not conduct business which in the opinion of the authority or the registered valuer organisation discredits the profession.

#### Miscellaneous

- 31. A valuer shall refrain from undertaking to review the work of another valuer of the same client except under written orders from the bank or housing finance institutions and with knowledge of the concerned valuer.
- 32. A valuer shall follow this code as amended or revised from time to time.

For VASTUKALA CONSULTANTS (I) PVT. LTD.

Director Auth. Sign.

### Manoj Chalikwar

Govt. Reg. Valuer Chartered Engineer (India) Reg. No. IBBI/RV/07/2018/10366

State Bank of India Empanelment No.: NZO /CR/22-23/39



