

Vastukala Consultants (I) Pvt. Ltd.

Valuation Report of the Immovable Property



Details of the property under consideration:

Name of Owner: Jyoti Hemant Sonawane & Hemant Ramesh Sonawane

Residential Flat No. 1505, 15th Floor, Wing - C - 1, **"Kedarnath"**, Kedarnath & Pashupatinath Co-Op. Hsg. Soc. Ltd., Madhav Sankalp Complex, Behind Axis Bank, Khadakpada, Village - Gandhare, Taluka - Kalyan, District - Thane, Kalyan (West), PIN Code - 421 301, State - Maharashtra, India.

Latitude Longitude: 19°15'25.9"N 73°8'20.7"E

Intended User:

Cosmos Bank Kalyan Khadakpada Branch

Ground floor, Shiv Villa Apt. Opp. gagangiri Soc. Sai Chowk, Khadakpada Kalyan West 421301



Thane : 101, 1st Floor, Beth Shalom, Near Civil Hospital, Thane (W) - 400601, (M.S),INDIA Email :thane@vastukala.co.in | Tel : 80978 82976 / 90216 05621

Our Pan India Presence at:

Nanded
 Nanded
 Nashik
 Nashik

Regd. Office

B1-001, U/B Floor, BOOMERANG, Chandivali Farm Road, Powai, Andheri East, **Mumbai**:-400072, (M.S), India

+91 2247495919

mumbai@vastukala.co.in

www.vastukala.co.in



Vastukala Consultants (I) Pvt. Ltd.

Page 2 of 18

Vastu/Thane/08/2024/010476/2307635 09/20-113-PSRJ Date: 09.08.2024

VALUATION OPINION REPORT

This is to certify that the property bearing Residential Flat No. 1505, 15th Floor, Wing - C - 1, **"Kedarnath"**, Kedarnath & Pashupatinath Co-Op. Hsg. Soc. Ltd., Madhav Sankalp Complex, Behind Axis Bank, Khadakpada, Village - Gandhare, Taluka - Kalyan, District - Thane, Kalyan (West), PIN Code - 421 301, State - Maharashtra, India belongs to **Jyoti Hemant Sonawane & Hemant Ramesh Sonawane**.

Boundaries of the property

North : Internal Road

South : Singhal Road

East : Internal Road

West : Wing - C - 2

Considering various parameters recorded, existing economic scenario, and the information that is available with reference to the development of neighbourhood and method selected for valuation, we are of the opinion that, the property premises can be assessed for this particular purpose at ₹ 75,19,687.50 (Rupees Seventy Five Lakhs Nineteen Thousands Six Hundred And Eighty Seven Only).

The valuation of the property is based on the documents produced by the concern. Legal aspects have not been taken into considerations while preparing this report.

Hence certified

For VASTUKALA CONSULTANTS (I) PVT. LTD.

Director Auth. Sign.



Manoj Chalikwar

Govt. Reg. Valuer Chartered Engineer (India) Reg. No. IBBI/RV/07/2018/10366

Cosmos Bank Empanelment No.: HO/CREDIT/67/ 2019-20

Encl.: Valuation report



Thane: 101, 1st Floor, Beth Shalom, Near Civil Hospital, Thane (W) - 400601, (M.S),INDIA Email :thane@vastukala.co.in | Tel : 80978 82976 / 90216 05621

Our Pan India Presence at:

Regd. Office

B1-001, U/B Floor, BOOMERANG, Chandivali Farm Road, Powai, Andheri East, **Mumbai**:-400072, (M.S), India

+91 2247495919

mumbai@vastukala.co.in
www.vastukala.co.in

Residential Flat No. 1505, 15th Floor, Wing - C - 1, **"Kedarnath"**, Kedarnath & Pashupatinath Co-Op. Hsg. Soc. Ltd., Madhav Sankalp Complex, Behind Axis Bank, Khadakpada, Village - Gandhare, Taluka - Kalyan, District - Thane, Kalyan (West), PIN

Code - 421 301, State - Maharashtra, India Form 0-1

(See Rule 8 D)

REPORT OF VALUATION OF IMMOVABLE PROPERTY (OTHER THAN AGRICULTURAL LANDS, PLANTATIONS, FORESTS, MINES AND QUARRIES)

GENERAL:

1	Purpose for which the valuation is made	To assess Fair Market Value as on 09.08.2024 for Housing Loan Purpose.		
1	Date of inspection	08.08.2024		
3	Name of the owner / owners	Jyoti Hemant Sonawane & Hemant Ramesh Sonawane		
4	If the property is under joint ownership / co-ownership, share of each such owner. Are the shares undivided?	Joint Ownership Details of ownership share is not available		
5	Brief description of the property	Address: Residential Flat No. 1505, 15 th Floor, Wing - C - 1, "Kedarnath", Kedarnath & Pashupatinath Co-Op. Hsg. Soc. Ltd., Madhav Sankalp Complex, Behind Axis Bank, Khadakpada, Village - Gandhare, Taluka - Kalyan, District - Thane, Kalyan (West), PIN Code - 421 301, State - Maharashtra, India. Contact Person: Mrs. Lalita Tulsidharan (Seller) Contact No. 9820293731		
6	Location, Street, ward no	Village - Gandhare, District - Thane		
7	Survey / Plot No. of land	Village - Gandhare New Survey No - 32/1/2, 26/5/1, 30/1, 32/1/3, 59 & 30/2		
8	Is the property situated in residential/ commercial/ mixed area/ Residential area?	Residential Area		
9	Classification of locality-high class/ middle class/poor class	Middle Class		
10	Proximity to civic amenities like schools, Hospitals, Units, market, cinemas etc.	All the amenities are available in the vicinity		
11	Means and proximity to surface communication by which the locality is served	Served by Buses, Taxies, Auto and Private Cars		
	LAND			





12	Area of Unit supported by documentary proof. Shape, dimension and physical features	Carpet Area in Sq. Ft. = 777.00 (Area as per Site measurement) Carpet Area in Sq. Ft. = 664.00 (Area As Per Index- II)
		(Alea As Fel Illuex- II)
		Built Up Area in Sq. Ft. = 796.80 (Carpet Area + 20%)
13	Roads, Streets or lanes on which the land is abutting	Village - Gandhare, Taluka - Kalyan, District - Thane, Pin - PIN Code - 421 301
14	If freehold or leasehold land	Free Hold.
15	If leasehold, the name of Lessor/lessee, nature of lease, date of commencement and termination of lease and terms of renewal of lease. (i) Initial Premium (ii) Ground Rent payable per annum (iii) Unearned increased payable to the Lessor in the event of sale or transfer	N.A.
16	Is there any restriction covenant in regard to use of land? If so, attach a copy of the covenant.	As per documents
17	Are there any agreements of easements? If so, attach a copy of the covenant	Information not available
18	Does the land fall in an area included in any Town Planning Scheme or any Development Plan of Government or any statutory body? If so, give Particulars.	Information not available
19	Has any contribution been made towards development or is any demand for such contribution still outstanding?	Information not available
20	Has the whole or part of the land been notified for acquisition by government or any statutory body? Give date of the notification.	No
	Attach a dimensioned site plan	N.A.
	IMPROVEMENTS	
22	Attach plans and elevations of all structures standing on the land and a lay-out plan.	Information not available
23	Furnish technical details of the building on a separate sheet (The Annexure to this form may be used)	Attached
24	Is the building owner occupied/ tenanted/ both?	Seller Occupied
	If the property owner occupied, specify portion and extent of area under owner-occupation	Fully Seller Occupied





25	What is the Floor Space Index permissible and Percentage actually utilized?		Floor Space Index permissible - As per KDMC norms Percentage actually utilized – Details not available		
26	RENTS	S			
	(i)	Names of tenants/ lessees/ licensees, etc	Seller Occupied		
	(ii)	Portions in their occupation	Fully Seller Occupied		
	(iii)	Monthly or annual rent/compensation/license fee, etc. paid by each	16,600.00 (Expected rental income per month)		
	(iv)	Gross amount received for the whole property	N.A.		
27		y of the occupants related to, or close to ss associates of the owner?	Information not available		
28	fixtures ranges	arate amount being recovered for the use of s, like fans, geysers, refrigerators, cooking , built-in wardrobes, etc. or for services s? If so, give details	N. A.		
29		etails of the water and electricity charges, If any, orne by the owner	N. A.		
30		e tenant to bear the whole or part of the cost and maintenance? Give particulars	N. A.		
31	If a lift is installed, who is to bear the cost of maintenance and operation- owner or tenant?		N. A.		
32	If a pump is installed, who is to bear the cost of maintenance and operation- owner or tenant?		N. A.		
33	Who has to bear the cost of electricity charges for lighting of common space like entrance hall, stairs, passage, compound, etc. owner or tenant?		N. A.		
34	What is the amount of property tax? Who is to bear it? Give details with documentary proof		Information not available		
35	Is the building insured? If so, give the policy no., amount for which it is insured and the annual premium		Information not available		
36	Is any dispute between landlord and tenant regarding rent pending in a court of rent?		N. A.		
37	Has any standard rent been fixed for the premises under any law relating to the control of rent?		N. A.		
26	SALES	3			
37	Give instances of sales of immovable property in the locality on a separate sheet, indicating the Name and address of the property, registration No., sale price and area of land sold.		As per sub registrar of assurance records		
38	Land rate adopted in this valuation		N. A. as the property under consideration is a Residential in a building. The rate is considered as composite rate.		





39	If sale instances are not available or not relied up on, the basis of arriving at the land rate	N. A.
40	COST OF CONSTRUCTION	
41	Year of commencement of construction and year of completion	Year of Completion – 2009 (As per occupancy certificate)
42	What was the method of construction, by contract/By employing Labour directly/ both?	N. A.
43	For items of work done on contract, produce copies of agreements	N. A.
44	For items of work done by engaging Labour directly, give basic rates of materials and Labour supported by documentary proof.	N. A.
	Remark:	- (TM)

PART II- VALUATION

GENERAL:

Under the instruction of Cosmos Bank, Kalyan Khadakpada Branch Branch to assess Fair Market Value as on 09.08.2024 for Residential Flat No. 1505, 15th Floor, Wing - C - 1, **"Kedarnath"**, Kedarnath & Pashupatinath Co-Op. Hsg. Soc. Ltd., Madhav Sankalp Complex, Behind Axis Bank, Khadakpada, Village - Gandhare, Taluka - Kalyan, District - Thane, Kalyan (West), PIN Code - 421 301, State - Maharashtra, India belongs to **Jyoti Hemant Sonawane & Hemant Ramesh Sonawane**.

We are in receipt of the following documents:

1)	Copy of Index- II No.16037 / 2024 Dated 07.08.2024 between Tulsidharan Sukumaran & Lalita Tulsidharan (The Seller) And Jyoti Hemant Sonawane & Hemant Ramesh Sonawane (The purchaser).
2)	Copy of Occupancy Certificate No.KDMC / NRV / KV / CC / 572 Dated 21.03.2009 issued by Kalyan Dombivli Municipal Corporation.
3)	Copy of Amended Commencement Certificate No.KDMC / NRV / BP / KV / 617 - 266 Dated 23.03.2005 issued by Kalyan Dombivli Municipal Corporation.

Location

The said building is located at Village - Gandhare, Taluka - Kalyan, District - Thane, PIN Code - 421 301. The property falls in Residential Zone. It is at a traveling distance 3.5 Km from Kalyan Railway Station.

Building

The building under reference is having Stilt + 18 Upper Floors. It is a R.C.C. Framed Structure with 9" thick external walls and 6" Thk. Brick Masonery walls. The external condition of building is Good. The building is used for Residential purpose. 15th Floor is having 6 Residential Flat. The building is having 2 lifts.

Residential Flat:



Since 1989





The Residential Flat under reference is situated on the 15th Floor The composition of Residential Flat is 2 Bedroom + Living Room + Kitchen + Bathroom + WC + Toilet + 2 Passage + Cupboard + 2 Balcony. This Residential Flat is Vitrified Tile Flooring, Teak Wood Door frame with Solid door with safety door, Powder coated Aluminum sliding windows, Concealed plumbing with C.P. fittings. Concealed Electrical wiringetc.

Valuation as on 9th August 2024

The Carpet Area of the Residential Flat	:	664.00 Sq. Ft.
---	---	----------------

Deduct Depreciation:

Year of Construction of the building	:	2009 (As per occupancy certificate)
Expected total life of building	:	60 Years
Age of the building as on 2024	Ţ.	15 Years
Cost of Construction	:	796.80 Sq. Ft. X ₹ 2,500.00 = ₹ 19,92,000.00
Depreciation {(100 - 10) X (15 / 60)}	:	22.50%
Amount of depreciation	:	₹ 4,48,312.50
Guideline rate obtained from the Stamp Duty Ready Reckoner for new property	:	₹ 83,380/- per Sq. M. i.e. ₹ 7,746/- per Sq. Ft.
Guideline rate (after depreciate)	\	₹ 74,473/- per Sq. M. i.e. ₹ 6,919/- per Sq. Ft.
Value of property as on 9th August 2024	ÿ	664.00 Sq. Ft. X ₹ 12,000 = ₹79,68,000.00

(Area of property x market rate of developed land & Residential premises as on 2024 - 2025 published in The Indian Valuer's Directory and Reference Book for purpose of valuation. – Depreciation)

Fair value of the property as on 9th August 2024	:	₹ 79,68,000.00 - ₹ 4,48,312.50 = ₹ 75,19,687.50
Total Value of the property	1	₹₹ 75,19,687.50
The realizable value of the property	١.	₹67,67,719.00
Distress value of the property	:	₹60,15,750.00
Insurable value of the property (796.80 X 2,500.00		₹19,92,000.00
Guideline value of the property (796.80 X 6919.00)	:	₹55,13,059.00

Taking into consideration above said facts, we can evaluate the value of Valuation Report of Residential Flat No. 1505, 15th Floor, Wing - C - 1, **"Kedarnath"**, Kedarnath & Pashupatinath Co-Op. Hsg. Soc. Ltd., Madhav Sankalp Complex, Behind Axis Bank, Khadakpada, Village - Gandhare, Taluka - Kalyan, District - Thane, Kalyan (West), PIN Code - 421 301, State - Maharashtra, India for this particular purpose at ₹ 75,19,687.50 (Rupees Seventy Five Lakhs Nineteen Thousands Six Hundred And Eighty Seven Only) as on 9th August 2024

NOTES

1. I, Manoj Chalikwar with my experience and ability to judgment I am of the considered opinion that the fair market value



Vastukala Consultants (I) Pvt. Ltd.

An ISO 9001: 2015 Certified Company



of the property as on 9th August 2024 is ₹ 75,19,687.50 (Rupees Seventy Five Lakhs Nineteen Thousands Six Hundred And Eighty Seven Only) Value varies with time and purpose and hence this value should not be referred for any purpose other than mentioned in this report.

- 2. This valuation is done on the basis of information, which the valuer has obtained by information provided by the client about the premises and location of the surrounding area and also prevailing rates in the surrounding area, and further subject to document as mentioned in valuation report.
- 3. This valuer should not be held responsible for authentication of documents, clear title and other such related matters. For that purpose Latest Legal Opinion should be sought.

PART III- VALUATION

I, hereby declare that

- a. The information furnished in part I is true and correct to the best of my knowledge and belief;
- b. I have no direct or indirect interest in the property valued:

ANNEXURE TO FORM 0-1

Technical details

Main Building

1	No. of floors and height of each floor		Stilt + 18 Upper Floors
2	Plinth area floor wise as per IS 3361-1966		N.A. as the said property is a Residential Flat Situated on 15 th Floor
3	Year of construction	7	2009 (As per occupancy certificate)
4	Estimated future life	/	45 Years Subject to proper, preventive periodic maintenance & structural repairs
5	Type of construction- load bearing walls/RCC frame/ steel frame	:	R.C.C. Framed Structure
6	Type of foundations		R.C.C. Foundation
7	Walls	:	All external walls are 9" thick and partition walls are 6" Thk. Brick Masonery.
8	Partitions	:	6" Thk. Brick Masonery.
9	Doors and Windows	:	Teak Wood Door frame with Solid door with safety door, Powder coated Aluminum sliding windows, .
10	Flooring	:	Vitrified Tile Flooring.
11	Finishing	:	Cement Plastering + POP Finish.
12	Roofing and terracing	:	R. C. C. Slab.



Since 1989





Technical details

Main Building

13	Special a	rchitectural or decorative features, if any	:	No
14	(i)	Internal wiring – surface or conduit	:	Concealed plumbing with C.P. fittings. Concealed
	(ii)	Class of fittings: Superior/Ordinary/ Poor.		Electrical wiring
15	Sanitary i	nstallations	:	As per Requirement
	(i)	No. of water closets		
	(ii)	No. of lavatory basins		
	(iii)	No. of urinals		
	(iv)	No. of sink	Ħ	
16	Class of f white/ordi	ittings: Superior colored / superior inary.	:	Ordinary
17	Compound wall Height and length Type of construction		:	6'.0" High, R.C.C. column with B. B. masonry wall
18	No. of lifts and capacity			2 Lifts
19	Underground sump – capacity and type of construction		:	Connected to Municipal Sewerage System
20	Over-head tank Location, capacity Type of construction		Y	Connected to Municipal Sewerage System
21	Pumps- no. and their horse power			May be provided as per requirement
22	Roads and paving within the compound approximate area and type of paving		;	Chequred tiles in open spaces, etc.
23	_	disposal – whereas connected to public septic tanks provided, no. and capacity	:	Connected to Municipal Sewerage System



Actual Site Photographs

















Vastukala Consultants (I) Pvt. Ltd.

Actual Site Photographs









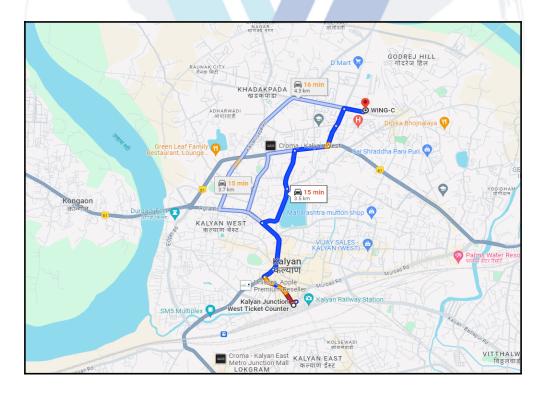




Route Map of the property



Note: Red marks shows the exact location of the property



Longitude Latitude: 19°15'25.9"N 73°8'20.7"E

Note: The Blue line shows the route to site distance from nearest Railway Station (Kalyan - 3.5 Km).



Valuers & Appraisers

Walters & Appraisers

Chartered Engineers (1)

Lander's Engineer

WH2010 PVLD

Ready Reckoner Rate



Stamp Duty Ready Reckoner Market Value Rate for Flat	75800		(TM)	
Increase by 10% on Flat Located on 15 th Floor	7580			
Stamp Duty Ready Reckoner Market Value Rate (After Increase/Decrease) (A)	83,380.00	Sq. Mtr.	7,746.00	Sq. Ft.
Stamp Duty Ready Reckoner Market value Rate for Land (B)	24000			
The difference between land rate and building rate(A-B=C)	59,380.00			
Percentage after Depreciation as per table(D)	15%			
Rate to be adopted after considering depreciation [B + (C X D)]	74,473.00	Sq. Mtr.	6,919.00	Sq. Ft.

Multi-Storied building with Lift

For residential premises / commercial unit / office on above floor in multistoried building, the rate mentioned in the ready reckoner will be increased as under:

	Location of Flat / Commercial Unit in the building	Rate
a)	On Ground to 4 Floors	No increase for all floors from ground to 4 floors
b)	5 Floors to 10 Floors	Increase by 5% on units located between 5 to 10 floors
c)	11 Floors to 20 Floors	Increase by 10% on units located between 11 to 20 floors
d)	21 Floors to 30 Floors	Increase by 15% on units located between 21 to 30 floors
e)	31 Floors and above	Increase by 20% on units located on 31 and above floors

Depreciation Percentage Table

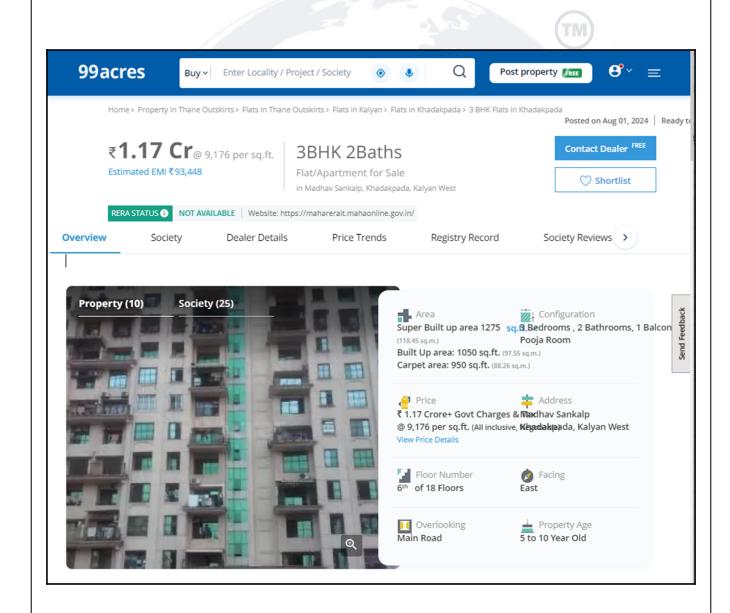
Completed Age of Building in Years	Value in percent after depreciation	
	R.C.C Structure / other Pukka Structure	Cessed Building, Half or Semi-Pukka Structure & Kaccha Structure.
0 to 2 Years	100%	100%
Above 2 & up to 5 Years	95%	95%
Above 5 Years	, , , , , , , , , , , , , , , , , , , ,	After initial 5 year for every year 1.5% depreciation is to be considered. However maximum deduction available as per this shall be 85% of Market Value rate





Price Indicators

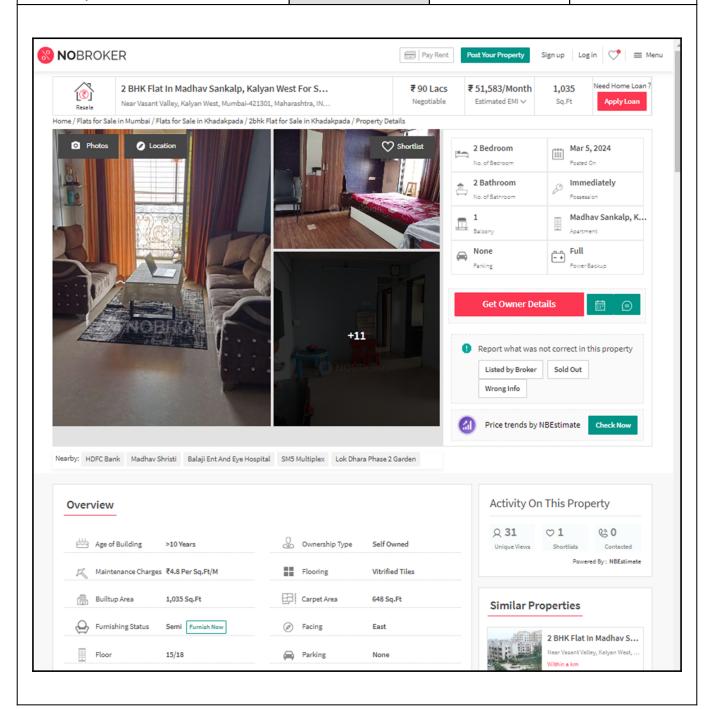
Property	Residential Flat		
Source	https://www.99acres.com/		
Floor	-		
	Carpet	Built Up	Saleable
Area	950.00	1,140.00	-
Percentage	-	20%	-
Rate Per Sq. Ft.	₹12,316.00	₹10,263.00	-







Property	Residential Flat	Residential Flat		
Source	Nobroker.com	Nobroker.com		
Floor	-			
	Carpet	Built Up	Saleable	
Area	648.00	777.60	-	
Percentage	-	20%	-	
Rate Per Sq. Ft.	₹13,889.00	₹11,574.00	-	





Valuers & Appraisers
Architects &
Architects &
Commission of the C

Property	Residential Flat		
Source	https://www.99acres.com/		
Floor	-		
	Carpet	Built Up	Saleable
Area	664.00	796.80	-
Percentage	-	20%	-
Rate Per Sq. Ft.	₹10,392.00	₹8,660.00	-

1006970 03-08-2024

Note:-Generated Through eSearch Module,For original report please contact concern SRO office.

सूची क्र.2

दुय्यम निबंधक : दु.नि. कल्याण 1 दस्त क्रमांक : 10069/2024

नोदंणी : Regn:63m

गावाचे नाव: गंधारे

	करारनामा
	6900000
(3) बाजारभाव(भाडेपटटयाच्या बाबतितपटटाकार आकारणी	5612000
देतो की पटटेदार ते नमुद करावे)	
	1) पालिकेचे नाव:कल्याण-डोंबिवलीइतर वर्णन :, इतर माहिती: मौजे गंधारे,तालुका कल्याण,जिल्हा ठाणे येथील स. नं.
	32,हिस्सा नं. 1 व 2,स. नं. 26,हिस्सा नं. 5 व 1,स. नं. 30,हिस्सा नं. 1,स. नं. 32,हिस्सा नं. 1 व 3,स. नं. 30,हिस्सा नं.
	2, स. नं. 59 या जमीन मिळकतीवरील माधव संकल्प केदारनाथ आणि पशुपतीनाथ को. ऑप. हौसिंग सोसायटी लि.,मधील
	केदारनाथ बिल्डिंग सदनिका नं. 106,पहिला मजला,विंग सी/01,एकूण क्षेत्र. 61.69 चौ. मी.(कारपेट)((Survey Number
	: 32;))
(5) क्षेत्रफळ	61.69 चौ.मीटर
(६)आकारणी र्किंवा जुडी देण्यात असेल तेव्हा.	
(7) दस्तऐवज करुन देणा-या/लिहून ठेवणा-या पक्षकाराचे	1): नाव:-गोरक्षनाथ गोपीनाथ धानापुणे वय:-45 पत्ता:-प्लॉट नं: -, माळा नं: -, इमारतीचे नाव: सदनिका नं. 106, पहिला मजला, विंग
नाव किंवा दिवाणी न्यायालयाचा हुकुमनामा किंवा आदेश	सी/01, माधव संकल्प केदारनाथ आणि पशुपतीनाथ को. ऑप. हौसिंग सोसायटी लि., केदारनाथ बिल्डिंग, खडकपाडा, गंधारे, कल्याण प. ,
	ब्लॉक नं: -, रोड नं: -, महाराष्ट्र, ठाणे. पिन कोड:-421301 पॅन नं:-AJNPD5489N
(8)दस्तऐवज करुन घेणा-या पक्षकाराचे व किंवा दिवाणी	1): नाव:-प्रशांत पांडुरंग घुगे वय:-39; पत्ता:-प्लॉट नं: -, माळा नं: -, इमारतीचे नाव: जी/1, 405, नीलकंठ धारा को. ऑप. हौिसंग
न्यायालयाचा हुकुमनामा किंवा आदेश असल्यास,प्रतिवादिचे	सोसायटी लि., वाडेघर रोड, फडके मैदान जवळ, कल्याण , ब्लॉक नं: -, रोड नं: -, महाराष्ट्र, ठाणे. पिन कोड:-421301 पॅन नं:-
नाव व पत्ता	AOPPG1766G
	2): नाव:-शुभांगी प्रशांत घुगे वय:-32; पत्ता:-प्लॉट नं: -, माळा नं: -, इमारतीचे नाव: जी/1, 405, नीलकंठ धारा को. ऑप. हौिसंग
	सोसायटी लि., वाडेघर रोड, फडके मैदान जवळ, कल्याण , ब्लॉक नं: -, रोड नं: -, महाराष्ट्र, ठाणे. पिन कोड:-421301 पॅन नं:-
	BNMPG2839K
(९) दस्तऐवज करुन दिल्याचा दिनांक	01/08/2024
(10)दस्त नोंदणी केल्याचा दिनांक	01/08/2024
(11)अनुक्रमांक,खंड व पृष्ठ	10069/2024
(12)बाजारभावाप्रमाणे मुद्रांक शुल्क	483000
(13) बाजारभावाप्रमाणे नोंदणी शुल्क	30000
(14)शेरा	
मुल्यांकनासाठी विचारात घेतलेला तपशील:-:	
मुद्रांक शुल्क आकारताना निवडलेला अनुच्छेद :- :	(i) within the limits of any Municipal Corporation or any Cantonment area annexed to it.





DEFINITION OF VALUE FOR THIS SPECIFIC PURPOSE

This exercise is to assess Fair Market Value of the property under reference as on 9th August 2024

The term Value is defined as:

"The most probable price, as of a specified date, in cash, terms equivalent to cash, or in other precisely revealed terms for which the specified property rights would sell after reasonable exposure in a competitive market under all conditions requisite to a fair sale, with the buyer and seller each acting prudently knowledgeably and for self interest assuming that neither is under undue duress".

Fundamental assumptions and conditions presumed in this definition are:

- 1. Buyer and seller are motivated by self-interest.
- 2. Buyer and seller are well informed and are acting prudently.
- 3. The property is exposed for a reasonable time on the open market.
- 4. Payment is made in cash or equivalent or in specified financing terms.

UNDER LYING ASSUMPTIONS

- 1. We assume no responsibility for matters of legal nature affecting the property appraised or the title thereto, nor do we render our opinion as to the title, which is assumed to be good and marketable.
- 2. The property is valued as though under responsible ownership.
- 3. It is assumed that there are no hidden or unapparent conditions of the subsoil or structure that would render it more or less valuable. No responsibility is assumed for such conditions or for engineering that might be required to discover such factors.
- 4. There is no direct/ indirect interest in the property valued.
- 5. The rates for valuation of the property are in accordance with the Govt. approved rates and prevailing market rates.





<u>DECLARATION OF PROFESSIONAL FEES CHARGED</u>

We hereby declare that, our professional fees are not contingent upon the valuation findings. However, if the statute AND/OR clients demands that, the fees should be charged on the percentage of assessed value then, with the full knowledge of the AND/OR end user, it is being charged accordingly.

VALUATION OF THE PROPERTY PREMISES

Considering various parameters recorded herein above, existing economic scenario, and the information that is available with reference to the development of neighborhood and method selected for valuation, we are of the opinion that, the property premises can be assessed and valued for banking purpose as on day for ₹ 75,19,687.50 (Rupees Seventy Five Lakhs Nineteen Thousands Six Hundred And Eighty Seven Only).

For VASTUKALA CONSULTANTS (I) PVT. LTD.

Director Auth. Sign.

Manoj Chalikwar

Govt. Reg. Valuer

Chartered Engineer (India)

Reg. No. IBBI/RV/07/2018/10366

Cosmos Bank Empanelment No.: HO/CREDIT/67/ 2019-20



