# Valuation Report of the Immovable Property



# Details of the property under consideration:

Name of Owner : Smt. Snehal Chandrakant Wani & Shri. Chandrakant Ganesh Wani.

Residential Flat No. Flat No. 02, Ground Floor, Building No 7, **"Tulsi Darshan Co-Op. Hsg. Soc. Ltd.**", Mamdapur, Neral (West), Taluka - Karjat, District -Raigad, Pin Code - 410 101, State - Maharashtra, India.

Latitude Longitude : 19°2'7.9"N 73°5'60.0"E

Think.<mark>Valuation Done for:</mark> reate

State Bank of India RACPC Ghatkopar (West) Retail Assets Centralised Processing Centre, 1st Floor, Ashok Silk Mills Compound, LBS Marg, Ghatkopar (West), Mumbai - 400 086, State -Maharashtra, Country - India.

# Vastukala Consultants India Pvt. Ltd.

Mumbai · Delhi NCR · Aurangabad · Nanded · Indore · Pune · Raipur · Jaipur · Ahmedabad · Rajkot · Thane · Nashik



An ISO 9001:2015 Certified Company

/astukala Consultants (I) Pvt. Ltd. MSME Reg. No.: 27222201137 • CIN: U74120MH2010PTC207869

Valuation Report Prepared For: SBIRACPC Ghatkopar (West)/ Smt. Snehal Chandrakant Wani & Shri. Chandrakant Ganesh Wani.(000231/000142)

Page 2 of 26 Vastu/Mumbai/08/2022/000142 16/0-0-ANBH Date: 16.08.2022

## **VALUATION OPINION REPORT**

The property bearing Residential Flat No. Flat No. 02, Ground Floor, Building No 7, "Tulsi Darshan Co-Op. Hsg. Soc. Ltd.", Mamdapur, Neral (West), Taluka - Karjat, District - Raigad, Pin Code - 410 101, State - Maharashtra, India. belongs to Smt. Snehal Chandrakant Wani & Shri. Chandrakant Ganesh Wani.

Boundaries of the property		
North	••	Tulsi Estate 2
South	••	Open Plot
East		Road
West	:	Open Plot

Considering various parameters recorded, existing economic scenario, and the information that is available with reference to the development of neighbourhood and method selected for valuation, we are of the opinion that, the property premises can be assessed and Fair Market Value for this particular purpose at ₹ 0.00 (Rupees Only).

The valuation of the property is based on the documents produced by the concern. Legal aspects have not been taken into considerations while preparing this report.

Hence certified

# For VASTUKALA CONSULTANTS (I) PVT. LTD.

C.M.D.

Director

# Think.Innovate.Create

#### Manoj Chalikwar

Govt. Reg. Valuer Chartered Engineer (India) Reg. No. IBBI/RV/07/2018/10366 AM161706-3 SBI Empanelment No.: SME/TCC/2021-22/86/3 Encl.: Valuation report



121, 1<sup>st</sup> Floor, Ackruti Star, Central Road, MIDC, Andheri (E), Mumbai - 400 093, (M.S.), INDIA

> Tel. : +91 22 28371325 Fax : +91 22 28371324 mumbai@vastukala.org

#### Delhi NCR -

L-306, Sispal Vihar, AWHO Society, Sohna Road, Sector - 49, Gurgaon,

Haryana - 122018, INDIA Mobile : +91 9216912225 +91 9819670183 delhincr@vastukala.org

# Nanded -

28, S.G.G.S. -Stadium Complex, Gokul Nagar, Nanded - 431 602, (M.S.), INDIA

> Tel. : +91 2462 244288 +91 2462 239909 nanded@vastukala.org

#### Aurangabad

Plot No. 106, N-3, CIDCO, Aurangabad - 431 005, (M.S), INDIA

: +91 240 2485151 Tel. Mobile : +91 9167204062 +91 9860863601 aurangabad@vastukala.org

## Vastukala Consultants India Pvt. Ltd.

121, 1 st Floor, Ackruti Star, Central Road, MIDC, Andheri (E), Mumbai - 400 093

## To, The Branch Manager, State Bank of India RACPC Ghatkopar (West)

Retail Assets Centralised Processing Centre, 1st Floor, Ashok Silk Mills Compound, LBS Marg, Ghatkopar (West), Mumbai - 400 086, State -Maharashtra, Country - India.

# VALUATION REPORT (IN RESPECT OF FLAT)

				General
1	Purpos	e for which the valuation is made	:	To assess Fair Market Value of the property for Market Value Purpose.
2	a)	Date of inspection	:	12.08.2022
	b)	Date of which the valuation is made	:	16.08.2022
3	List of I) II)	Goriwale purchaser - Smt. Snehal Chanc	lrak	021 having Document No.4011/2021 seller - Nidhi Nitesh ant Wani & Shri. Chandrakant Ganesh Wani 7/2017 having Document No.RZP / GP / NSVP / 298 / 2017
4	(es) wi	of the owner(s) and his / their address th Phone no. (details of share of each in case of joint ownership)	:	Smt. Snehal Chandrakant Wani & Shri. Chandrakant Ganesh Wani.         Residential Flat No. Flat No. 02, Ground Floor, Building No 7, "Tulsi Darshan Co-Op. Hsg. Soc. Ltd.", Mamdapur, Neral (West), Taluka - Karjat, District - Raigad, Pin Code - 410 101, State - Maharashtra, India.         Contact Person :         Smt. Snehal Chandrakant Wani & Shri. Chandrakant Ganesh Wani.         Mobile No. 9920189107         Joint Ownership         Details of ownership share is not available
5		escription of the property (Including ) ) old / freehold etc.)	0`	The property is a Residential Flat located on Ground Floor The composition of Residential Flat is 1 Bedroom + Living Room + Bathroom + WC. <b>(1 BHK)</b> The property is at 1.8 Km distance from railway station Neral
6	Locatio	on of property		
a)	Plot No	o. / Survey No.	:	
b)	Door N	0.	:	Residential Flat No. Flat No. 02
c)	C.T.S. I	No. / Village	:	
d)	Ward /	Taluka	:	Taluka - Karjat
e)	Manda	l / District	:	District - Raigad



f)	Date of issue and validity of layout of approved map / plan	:	As Occupancy Certificate is re that the construction is as per	
g)	Approved map / plan issuing authority	:		
h)	Whether genuineness or authenticity of approved map/ plan is verified	:	No	
i)	Any other comments by our empanelled valuers on authentic of approved plan	:	No	
7	Postal address of the property	:	Residential Flat No. Flat No. 07 7, " <b>Tulsi Darshan Co-Op. H</b> Neral (West), Taluka - Karjat, I 410 101, State - Maharashtra,	<b>sg. Soc. Ltd.</b> ", Mamdapur, District - Raigad, Pin Code –
8	City / Town			
	Residential area	:	Yes	
	Commercial area	:	No	
	Industrial area	:	No	
9	Classification of the area			
	i) High / Middle / Poor		Middle Class	
	ii) Urban / Semi Urban / Rura		Urban	
10	Coming under Corporation limit / Village Panchayat / Municipality		Raigad Zilla Parishad	
11	Whether covered under any State / Central Govt. enactments (e.g., Urban Land Ceiling Act) or notified under agency area/ scheduled area / cantonment area	:	No	
12	Boundaries of the property	:	A - As per site	B - As per Document
	North	:	Tulsi Estate 2	Details not available
	South	:	Open Plot	Details not available
	East	:	Road	Details not available
	West		Or an Dist	
		•	Open Plot	Details not available
13	Dimensions of the site	•	N. A. as property under consic in a building.	
13	Dimensions of the site	• • •	N. A. as property under consid	
13	Dimensions of the site North Think.Inne		N. A. as property under consid in a building.	eration is a Residential Flat
13	The inclusion		N. A. as property under consid in a building. A - As per the Deed	eration is a Residential Flat
	North Think.Inne	D١	N. A. as property under consid in a building. A - As per the Deed	eration is a Residential Flat
	North Think.Inne	D \ :	N. A. as property under consid in a building. A - As per the Deed	eration is a Residential Flat
13	North Think.Inn South East	) \ : :	N. A. as property under consid in a building. A - As per the Deed	leration is a Residential Flat B - Actuals 7
	North Think.Inne South East West	) \ : :	N. A. as property under consid in a building. A - As per the Deed A - As per the Deed - - - - Carpet Area in Sq. Ft. = 388.6	leration is a Residential Flat B - Actuals 7 tt) 0 le)
	North Think.Inne South East West	) \ : :	N. A. as property under consid in a building. A - As per the Deed 	leration is a Residential Flat B - Actuals 7 tt) 0 le)



Vastukala Consultants (I) Pvt. Ltd.

An ISO 9001:2015 Certified Company

16	Whether occupied by the owner / tenant? If occupied by tenant since how long? Rent received per month.	:	Vacant
II	APARTMENT BUILDING		
1.	Nature of the Apartment	:	Residential
2.	Location		
	C.T.S. No.	:	
	Block No.	:	-
	Ward No.	:	-
	Village / Municipality / Corporation		, Raigad Zilla Parishad
	Door No., Street or Road (Pin Code)	:	Residential Flat No. Flat No. 02, Ground Floor, Building No 7, " <b>Tulsi Darshan Co-Op. Hsg. Soc. Ltd.</b> ", Mamdapur, Neral (West), Taluka - Karjat, District - Raigad, Pin Code – 410 101, State - Maharashtra, India.
3.	Description of the locality Residential / Commercial / Mixed	:	Residential
4.	Year of Construction	:/	2017 (As per occupancy certificate)
5.	Number of Floors		Stilt + 4 Upper Floors
6.	Type of Structure		R.C.C. Framed Structure Structure
7.	Number of Dwelling units in the building		Ground Floor is having 4 Flats
8.	Quality of Construction	:	Good
9.	Appearance of the Building	:	Good
10.	Maintenance of the Building	:	Good
11.	Facilities Available		
	Lift	:	1
	Protected Water Supply	:	Municipal Water Supply
	Underground Sewerage	:	Connected to Municipal Sewerage System
	Car parking - Open / Covered	:	Open Car Parking
	Is Compound wall existing?	:	No
	Is pavement laid around the Building	:	Yes
ш	Residential Flat	Ŋ١	rate.Create
1.	The floor in which the Flat is situated	:	Ground Floor
2.	Door No. of the Flat	:	Residential Flat No. Flat No. 02
3.	Specifications of the Flat		
	Roof	:	R. C. C. Slab
	Flooring	:	Vitrified Tile Flooring
	Doors	:	Teak Wood Door frame with Solid flush door
	Windows	:	Powder coated Aluminum sliding windows
	Fittings	:	Concealed plumbing with C.P. fittings. Casting Capping Electrical wiring
	Finishing	:	Cement Plastering



# Vastukala Consultants (I) Pvt. Ltd.

An ISO 9001:2015 Certified Company

4.	House Tax		
	Assessment No.	:	Details not available
	Tax paid in the name of	:	Details not available
	Tax amount	:	Details not available
5.	Electricity Service connection No.	:	Details not available
	Meter Card is in the name of	:	Details not available
6.	How is the maintenance of the Flat?	:	Good
7.	Sale Deed executed in the name of	:	Smt. Snehal Chandrakant Wani & Shri. Chandrakant Ganesh Wani.
8.	What is the undivided area of land as per Sale Deed?	:	Details not available
9.	What is the plinth area of the Flat?	:	Built Up Area in Sq. Ft. = 380.40 (Carpet Area + 20%)
10.	What is the floor space index (app.)	:	As per local norms
11.	What is the Carpet area of the Flat?	:	Carpet Area in Sq. Ft. = 317.00 (As Per Area Agreement for sale) Carpet Area in Sq. Ft. = 388.67 (As per Area actual site measurement)
12.	Is it Posh / I Class / Medium / Ordinary?	• •	Middle Class
13.	Is it being used for Residential or Commercial purpose?		Residential
14.	Is it Owner-occupied or let out?	:	Vacant
15.	If rented, what is the monthly rent?	:	₹ 3,500.00 Expected rental income per month (Present rented income as per month)
IV	MARKETABILITY		
1.	How is the marketability?	:	Good
2.	What are the factors favoring for an extra Potential Value?	:	Located in developing area
3.	Any negative factors are observed which affect the market value in general?	:	No
v	Rate		
1.	After analyzing the comparable sale instances, what is the composite rate for a similar Flat with same specifications in the adjoining locality? - (Along with details / reference of at - least two latest deals / transactions with respect to adjacent properties in the areas)	DN	₹ 4,200.00 to ₹ 5,100.00 per Sq. Ft. on Built Up
2.	Assuming it is a new construction, what is the adopted basic composite rate of the Flat under valuation after comparing with the specifications and other factors with the Flat under comparison (give details).	:	₹ 5,400.00 per Sq. Ft.
3.	Break – up for the rate	:	
	I. Building + Services	:	₹ 2,400.00 per Sq. Ft.



www.vastukala.org

	Remarks	:	As per Site Inspection, Actual Total Carpet area 365.00 Sq. Ft. is more than area mentioned in the 317.00 Sq. Ft. Carpet Area in documents provided to us. We have considered area mentioned in the documents. Hence, to give proper weightage to the value of the property, higher rate i.e. 5,400.00 per Sq. Ft. is considered.
	Total Composite Rate	:	₹ 0.00 per Sq. Ft.
	Rate for Land & other V (3) ii	:	₹ 3,000.00 per Sq. Ft.
	Depreciated building rate VI (a)	:	₹ 0.00 per Sq. Ft.
b	Total composite rate arrived for Valuation	1	
	Depreciation Ratio of the building		-
	Depreciation percentage assuming the salvage value as 10%	1	N.A. Age of Property below 5 year
	Life of the building estimated	:	55 years Subject to proper, preventive periodic maintenance & structural repairs.
	Age of the building	:	5 years
	Replacement cost of Flat with Services (v(3)i)	:	₹ 2,400.00 per Sq. Ft.
a	Depreciated building rate		
VI	COMPOSITE RATE ADOPTED AFTER DEPRECIATION		
5.	In case of variation of 20% or more in the valuation proposed by the Valuer and the Guideline value provided in the State Govt. notification or Income Tax Gazette justification on variation has to be given	:	No justification require as variation is less than 20%
	Guideline rate obtained from the Registrar's Flat after depreciate (an evidence thereof to be enclosed)	:	₹ 4,522.00 per Sq. M. i.e. ₹ 420.00 per Sq. Ft.
4.	Guideline rate obtained from the Registrar's Flat for new property (an evidence thereof to be enclosed)	:	₹ 0.00 per Sq. M. i.e. ₹ 0.00 per Sq. Ft.

### **Details of Valuation:**

Sr. No.	Description Think In	Qty.	Rate per unit	Est. Value (₹)
1	Present value of the Flat (incl. car parking, if provided)	317.00 Sq. Ft.	0.00	0.00
2	Wardrobes			
3	Showcases			
4	Kitchen arrangements			
5	Superfine finish			
6	Interior Decorations			
7	Electricity deposits / electrical fittings, etc.			
8	Extra collapsible gates / grill works, etc.			
9	Potential value, if any			



10	Others		
	Total / Realizable value of the property		0.00
	Insurable value of the property	9,12,000.00	
	Guideline value of the property	1,33,140.00	

The sales comparison approach uses the market data of sale prices to estimate the value of a real estate property. Property valuation in this method is done by comparing a property to other similar properties that have been recently sold. Comparable properties, also known as comparables, or comps, must share certain features with the property in question. Some of these include physical features such as square footage, number of rooms, condition, and age of the building; however, the most important factor is no doubt the location of the property. Adjustments are usually needed to account for differences as no two properties are exactly the same. To make proper adjustments when comparing properties, real estate appraisers must know the differences between the comparable properties and how to value these differences. The sales comparison approach is commonly used for Residential Flat, where there are typically many comparables available to analyze. As the property is a Residential Flat, we have adopted Sale Comparison Approach Method for the purpose of valuation .The Price for similar type of property in the nearby vicinity is in the range of ₹ 4,200.00 to ₹ 5,100.00 per Sq. Ft. on Built Up Area. Considering the rate with attached report , current market conditions , demand and supply position, Flat size, location, upswing in real estate prices , sustained demand for Residential Flat, all round development of commercial and Commercial application in the locality etc. We estimate 0.00 per Sq. Ft. for valuation.

Impending threat of acquisition by government for road widening / publics service purposes, sub merging & applicability of CRZ provisions (Distance from sea-cost / tidal level must be incorporated) and their effect on

Saleability		Good	
Likely rental values in future			Expected rental income per month ited income as per month)
Any likely income it may generate		Rental Incor	ne

# Think.Innovate.Create



# Actual site Photographs







# **Route Map of the property**



Note:Red marks shows the exact location of the property



**Note:** The Blue line shows the route to site from nearest railway station (Neral - 1.8 Km).



# **Ready Reckoner Rate**

TÌçuVI q yçite âlıtıt, teşitiğ xilter arınıtıçer çı trato         Home       Yaluation Rules       User Manual       Close       Feedback         Year       Annual Statement of Rates       Language         20212022 ▼       Selected District       TRHS       English ▼         Select Taluka       & \$\sigma fightharmone{\sigma fightharmon	वाजारमूल्य दर पत्रक           Home         Yaluation Rules         User Manual         Close         Feedback           Year         Annual Statement of Rates         Language           20212022         Selected District         रीयगठ         English         *           Select District         रीयगठ          English         *           Select District         रीयगठ           English         *           Vibag Number         7                Vibag Number         7                 बिनयतेती जमीनी भूखंड         0-0.00         4760         चै. मीटर              अंबा-फळबाग         0-0.00         4760         चै. मीटर              अंबा-फळबाग         0-0.00         6         चेक्टर              अंबा-फळबाग         0-0.00         0         हेक्टर              प्रावठाणतिति मळकती         0-0.00         0         हेक्टर              प्रावठ			t of Registernment of N	tration & Sta Iaharashtra	mps	नोंदणी म	व मुद्रांक रि गहाराष्ट्र शासन	वेभाग	
वाजारमूल्य दर पत्रक           Home         Yaluation Rules         User Manual         Close         Feedback           Year         Annual Statement of Rates         Language           20212022         Selected District         रीयगड         English         *           Selected District         रीयगड          English         *           Select Nillage         ममदापुरअबिवेती          *         *           Vibag Number         7         *         *         *            बिनयेती जमीनी भूखंड         0-0.00         4760         चै. मीटर            बायवेतरील जमिनी भूखंड         0-0.00         4760         चै. मीटर            गावठाणातील मिळकती         0-0.00         5050         चै. मीटर            जाबा-फळबाग         0-0.00         6 खेरर         चेलयेत            जाबा-फळबाग         0-0.00         8 खेरर         चेलचेत            जाबा-फळबाग         0-0.00         8 खेरर         चेलचेत            जाबा-फळबाग         0-0.00         8 खेरर         चेलचेत            जाखन-फळबाग         0-0.00         8 खेरर         चेलचेत <t< th=""><th>वाजारमूल्य दर पत्रक           Home         Yaluation Rules         User Manual         Close         Feedback           Year         Annual Statement of Rates         Language           20212022         Selected District         रीयगड         English         *           Selected District         रीयगड          English         *           Select Nillage         ममदापुरअबिवेती          *         *           Vibag Number         7         *         *         *            बिनयेती जमीनी भूखंड         0-0.00         4760         चै. मीटर            बायवेतरील जमिनी भूखंड         0-0.00         4760         चै. मीटर            गावठाणातील मिळकती         0-0.00         5050         चै. मीटर            जाबा-फळबाग         0-0.00         6 खेरर         चेलयेत            जाबा-फळबाग         0-0.00         8 खेरर         चेलचेत            जाबा-फळबाग         0-0.00         8 खेरर         चेलचेत            जाबा-फळबाग         0-0.00         8 खेरर         चेलचेत            जाखन-फळबाग         0-0.00         8 खेरर         चेलचेत            <t< th=""><th></th><th></th><th>नोंदग</th><th>गी व मुद्रांक वि</th><th>वेभाग, मह</th><th>गराष्ट्र शा</th><th>सन</th><th></th><th></th></t<></th></t<>	वाजारमूल्य दर पत्रक           Home         Yaluation Rules         User Manual         Close         Feedback           Year         Annual Statement of Rates         Language           20212022         Selected District         रीयगड         English         *           Selected District         रीयगड          English         *           Select Nillage         ममदापुरअबिवेती          *         *           Vibag Number         7         *         *         *            बिनयेती जमीनी भूखंड         0-0.00         4760         चै. मीटर            बायवेतरील जमिनी भूखंड         0-0.00         4760         चै. मीटर            गावठाणातील मिळकती         0-0.00         5050         चै. मीटर            जाबा-फळबाग         0-0.00         6 खेरर         चेलयेत            जाबा-फळबाग         0-0.00         8 खेरर         चेलचेत            जाबा-फळबाग         0-0.00         8 खेरर         चेलचेत            जाबा-फळबाग         0-0.00         8 खेरर         चेलचेत            जाखन-फळबाग         0-0.00         8 खेरर         चेलचेत <t< th=""><th></th><th></th><th>नोंदग</th><th>गी व मुद्रांक वि</th><th>वेभाग, मह</th><th>गराष्ट्र शा</th><th>सन</th><th></th><th></th></t<>			नोंदग	गी व मुद्रांक वि	वेभाग, मह	गराष्ट्र शा	सन		
Year         Annual Statement of Rates         Language           20212022         Selected District         रायगड            Select Taluka         कजेत             Select Village         ममदापुरअधिवेतती             Vibhag Number         7              विनशेती जमीनी भूखंड         0-0.00         4760         चै. मीटर            हायवेवरील जमिनी         0-0.00         4760         चै. मीटर            अंबाफळबाग         0-0.00         5050         चै. मीटर            अंबाफळबाग         0-0.00         8ंक्टर             नारकफळबाग         0-0.00         8ंक्टर             चेळीफळबाग         0-0.00         37100         चै. मीटर	Year         Annual Statement of Rates         Language           20212022         Selected District         रायगड            Select Taluka         कजेत             Select Village         ममदापुरअधिवेतती             Vibhag Number         7              विनशेती जमीनी भूखंड         0-0.00         4760         चै. मीटर            हायवेवरील जमिनी         0-0.00         4760         चै. मीटर            अंबाफळबाग         0-0.00         5050         चै. मीटर            अंबाफळबाग         0-0.00         8ंक्टर             नारकफळबाग         0-0.00         8ंक्टर             चेळीफळबाग         0-0.00         37100         चै. मीटर									
Colladar         Selected District         रायगड         English            Select Bluka         कजेत	Colladar         Selected District         रायगड         English            Select Bluka         कजेत	<u>Home</u>	Val	uation Rules	<u>User Manual</u>				<u>Close</u>	back
Selected District         रायगड            Select Taluka         कजेत            Select Village         ममदापुर-अंबिवेती            Vibhag Number         7            Assessment Type         Assessment Range           विनयोती जमीनी भूखंड         0-0.00         4760         चो. मीटर           हायवेवरील जमिनी         0-0.00         4760         चो. मीटर           गावठाणातील मिळकती         0-0.00         5050         चो. मीटर           अंखाफळबाग         0-0.00         0         हेक्टर           नारळफळबाग         0-0.00         0         हेक्टर           केळीफळबाग         0-0.00         37100         चो. मीटर	Selected District         रायगड            Select Taluka         कजेत            Select Village         ममदापुर-अंबिवेती            Vibhag Number         7            Assessment Type         Assessment Range           विनयोती जमीनी भूखंड         0-0.00         4760         चो. मीटर           हायवेवरील जमिनी         0-0.00         4760         चो. मीटर           गावठाणातील मिळकती         0-0.00         5050         चो. मीटर           अंखाफळबाग         0-0.00         0         हेक्टर           नारळफळबाग         0-0.00         0         हेक्टर           केळीफळबाग         0-0.00         37100         चो. मीटर				Annual Stat	tement of	<sup>F</sup> Rates			
Select Taluka         कजेत           Select Village         ममदापुरआंबिवती           Vibhag Number         7           Assessment Type         Assessment Range         Rate Rs/-         Unit           बिनयेती जमीनी भूखंड         0-0.00         4760         चै. मीटर           हायवेवरील जमिनी         0-0.00         4760         चै. मीटर           गावठाणातील मिळकती         0-0.00         5050         चै. मीटर           आंबाफळबाग         0-0.00         0         हेक्टर           नारळफळबाग         0-0.00         0         हेक्टर           नारळफळबाग         0-0.00         0         हेक्टर           केळीफळबाग         0-0.00         0         हेक्टर           सदनिका         0-0.00         उगाध         ची. मीटर	Select Taluka         कजेत           Select Village         ममदापुरआंबिवती           Vibhag Number         7           Assessment Type         Assessment Range         Rate Rs/-         Unit           बिनयेती जमीनी भूखंड         0-0.00         4760         चै. मीटर           हायवेवरील जमिनी         0-0.00         4760         चै. मीटर           गावठाणातील मिळकती         0-0.00         5050         चै. मीटर           आंबाफळबाग         0-0.00         0         हेक्टर           नारळफळबाग         0-0.00         0         हेक्टर           नारळफळबाग         0-0.00         0         हेक्टर           केळीफळबाग         0-0.00         0         हेक्टर           सदनिका         0-0.00         उगाध         ची. मीटर	20212022 🗸								English
Select Village         ममदापुरआंबिवती           Vibhag Number         7           Assessment Type         Assessment Range         Rate Rs/-         Unit           बिनशेती जमीनी/भूखंड         0-0.00         4760         चै. मीटर           छायवेवरील जमिनी/भूखंड         0-0.00         4760         चै. मीटर           गावठाणातील मिळकती         0-0.00         5050         चै. मीटर           आंबा-फळबाग         0-0.00         0         हेक्टर           नारळ-फळबाग         0-0.00         0         हेक्टर           नारळ-फळबाग         0-0.00         0         हेक्टर           मेरवनिका         0-0.00         उगाо         चै. मीटर	Select Village         ममदापुरआंबिवती           Vibhag Number         7           Assessment Type         Assessment Range         Rate Rs/-         Unit           बिनशेती जमीनी/भूखंड         0-0.00         4760         चै. मीटर           छायवेवरील जमिनी/भूखंड         0-0.00         4760         चै. मीटर           गावठाणातील मिळकती         0-0.00         5050         चै. मीटर           आंबा-फळबाग         0-0.00         0         हेक्टर           नारळ-फळबाग         0-0.00         0         हेक्टर           नारळ-फळबाग         0-0.00         0         हेक्टर           मेरवनिका         0-0.00         उगाо         चै. मीटर		Selected District	रायगड	~					
Vibhag Number         7           Assessment Type         Assessment Range         Rate Rs/-         Unit           बिनघेती जमीनी/भूखंड         0-0.00         4760         चौ. मीटर           हायवेवरील जमिनी         0-0.00         4760         चौ. मीटर           गावठाणातील मिळकती         0-0.00         5050         चौ. मीटर           आंबाफळबाग         0-0.00         0         हेक्टर           नारळफळबाग         0-0.00         0         हेक्टर           चेळळीफळबाग         0-0.00         0         हेक्टर           संदनिका         0-0.00         37100         चौ. मीटर	Vibhag Number         7           Assessment Type         Assessment Range         Rate Rs/-         Unit           बिनघेती जमीनी/भूखंड         0-0.00         4760         चौ. मीटर           हायवेवरील जमिनी         0-0.00         4760         चौ. मीटर           गावठाणातील मिळकती         0-0.00         5050         चौ. मीटर           आंबाफळबाग         0-0.00         0         हेक्टर           नारळफळबाग         0-0.00         0         हेक्टर           चेळळीफळबाग         0-0.00         0         हेक्टर           संदनिका         0-0.00         37100         चौ. मीटर		Select Taluka	कर्जत	~					
Assessment Type         Assessment Range         Rate RS/-         Unit           बिनरोती जमीनी भूखंड         0-0.00         4760         चौ. मीटर           हायवेवरील जमिनी         0-0.00         4760         चौ. मीटर           गावठाणातील मिळकती         0-0.00         5050         चौ. मीटर           आंबाफळबाग         0-0.00         0         हेक्टर           काजुफळबाग         0-0.00         0         हेक्टर           नारळफळबाग         0-0.00         0         हेक्टर           केळीफळबाग         0-0.00         0         हेक्टर           सदनिका         0-0.00         37100         चौ. मीटर	Assessment Type         Assessment Range         Rate RS/-         Unit           बिनरोती जमीनी भूखंड         0-0.00         4760         चौ. मीटर           हायवेवरील जमिनी         0-0.00         4760         चौ. मीटर           गावठाणातील मिळकती         0-0.00         5050         चौ. मीटर           आंबाफळबाग         0-0.00         0         हेक्टर           काजुफळबाग         0-0.00         0         हेक्टर           नारळफळबाग         0-0.00         0         हेक्टर           केळीफळबाग         0-0.00         0         हेक्टर           सदनिका         0-0.00         37100         चौ. मीटर		Select Village	ममदापुर-ओबि	वेवली		~			
बिनशेती जमीनी भूखंड       0-0.00       4760       चौ. मीटर         हायवेवरील जमिनी       0-0.00       4760       चौ. मीटर         गावठाणातील मिळकती       0-0.00       5050       चौ. मीटर         आंबाफळबाग       0-0.00       0       हेक्टर         काजुफळबाग       0-0.00       0       हेक्टर         नारळफळबाग       0-0.00       0       हेक्टर         केळीफळबाग       0-0.00       0       हेक्टर         सदनिका       0-0.00       37100       चौ. मीटर	बिनशेती जमीनी भूखंड       0-0.00       4760       चौ. मीटर         हायवेवरील जमिनी       0-0.00       4760       चौ. मीटर         गावठाणातील मिळकती       0-0.00       5050       चौ. मीटर         आंबाफळबाग       0-0.00       0       हेक्टर         काजुफळबाग       0-0.00       0       हेक्टर         नारळफळबाग       0-0.00       0       हेक्टर         केळीफळबाग       0-0.00       0       हेक्टर         सदनिका       0-0.00       37100       चौ. मीटर		Vibhag Number	7						
हायवेवरील जमिनी         0-0.00         4760         चौ. मीटर           गावठाणातील मिळकती         0-0.00         5050         चौ. मीटर           आंबाफळबाग         0-0.00         0         हेवटर           काजुफळबाग         0-0.00         0         हेवटर           नारळफळबाग         0-0.00         0         हेवटर           केळीफळबाग         0-0.00         0         हेवटर           सदनिका         0-0.00         37100         चौ. मीटर	हायवेवरील जमिनी         0-0.00         4760         चौ. मीटर           गावठाणातील मिळकती         0-0.00         5050         चौ. मीटर           आंबाफळबाग         0-0.00         0         हेवटर           काजुफळबाग         0-0.00         0         हेवटर           नारळफळबाग         0-0.00         0         हेवटर           केळीफळबाग         0-0.00         0         हेवटर           सदनिका         0-0.00         37100         चौ. मीटर		Assessmen	it Type 🛛 🖉	Assessment Range	Rate Rs/-	Unit			
गावठाणातील मिळकती     0-0.00     5050     चौ. मीटर       आंबाफळबाग     0-0.00     0     हेक्टर       काजुफळबाग     0-0.00     0     हेक्टर       नारळफळबाग     0-0.00     0     हेक्टर       केळीफळबाग     0-0.00     0     हेक्टर       संदनिका     0-0.00     37100     चौ. मीटर	गावठाणातील मिळकती     0-0.00     5050     चौ. मीटर       आंबाफळबाग     0-0.00     0     हेक्टर       काजुफळबाग     0-0.00     0     हेक्टर       नारळफळबाग     0-0.00     0     हेक्टर       केळीफळबाग     0-0.00     0     हेक्टर       संदनिका     0-0.00     37100     चौ. मीटर		बिनशेती जमीर्न	]/ਮ੍ਰਾਬਂਤ	0-0.00	4760	चौ. मीटर			
अांबाफळबाग         0-0.00         0         हेक्टर           काजुफळबाग         0-0.00         0         हेक्टर           नारळफळबाग         0-0.00         0         हेक्टर           केळीफळबाग         0-0.00         0         हेक्टर           सिदनिका         0-0.00         37100         चौ. मीटर	अांबाफळबाग         0-0.00         0         हेक्टर           काजुफळबाग         0-0.00         0         हेक्टर           नारळफळबाग         0-0.00         0         हेक्टर           केळीफळबाग         0-0.00         0         हेक्टर           सिदनिका         0-0.00         37100         चौ. मीटर		हायवेवरील	जमिनी	0-0.00	4760	चौ. मीटर			
काजुफळबाग         0-0.00         हे वटर           नारळफळबाग         0-0.00         हे वटर           केळीफळबाग         0-0.00         हे वटर           सिदनिका         0-0.00         उँगे100	काजुफळबाग         0-0.00         हे वटर           नारळफळबाग         0-0.00         हे वटर           केळीफळबाग         0-0.00         हे वटर           सिदनिका         0-0.00         उँगे100		गावठाणातील मि	ळकती	0-0.00	5050	चौ. मीटर			
नारळफळबाग 0-0.00 0 हेक्टर केळीफळबाग 0-0.00 0 हेक्टर सदनिका 0-0.00 37100 चौ. मीटर	नारळफळबाग 0-0.00 0 हेक्टर केळीफळबाग 0-0.00 0 हेक्टर सदनिका 0-0.00 37100 चौ. मीटर		आंबाप	<b>गळ</b> बाग	0-0.00	0	हेक्टर			
केळीफळबाग         0-0.00         0         हेवटर           सदनिका         0-0.00         37100         चो. मीटर	केळीफळबाग         0-0.00         0         हेवटर           सदनिका         0-0.00         37100         चो. मीटर		~			0				
सदनिका 0-0.00 37100 चौ. मीटर	सदनिका 0-0.00 37100 चौ. मीटर									
							-			
1234	1234		र	ादनिका	0-0.00	37100				
							<u>1234</u>			



# Think.Innovate.Create

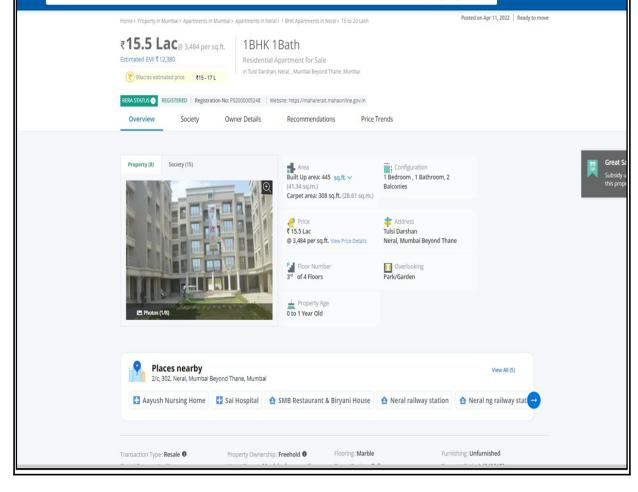


Page 11 of 26



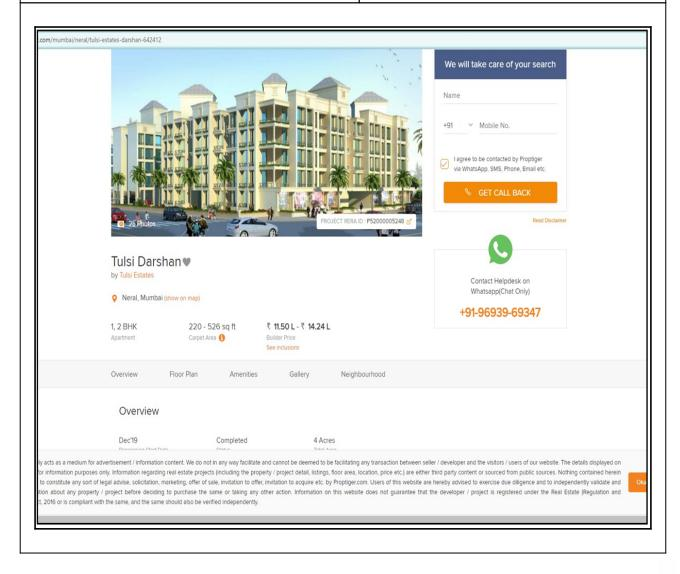
# **Price Indicator**

Property	Residential Flat
Source	https://www.99acres.com/
Area Type	Carpet
Area	308
Percentage	20%
Rate / Sq. feet on BuiltUp area	₹ 5,032.00
Floor	
Buy v Enter Locality / Project / Society / Landmark	<u>ه</u> ال و ال





Property	Residential Flat
Source	https://www.proptiger.com/
Area Type	Carpet
Area	220
Percentage	20%
Rate / Sq. feet on BuiltUp area	₹ 5,227.00
Floor	





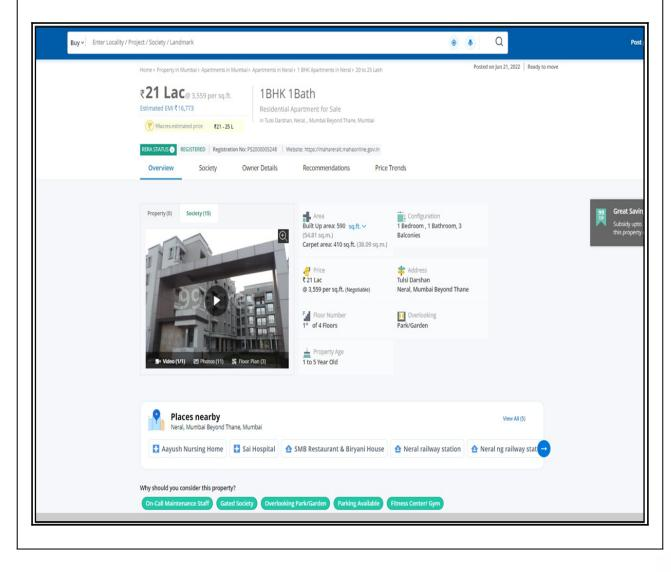
Property	Residential Flat			
Source	https://www.99acres.com/			
Агеа Туре	Saleable			
Area	585			
Rate / Sq. feet on BuiltUp area	₹ 4,274.00			
Floor				
Buy  Enter Locality / Project / Society / Landmark   F25 LaC @ 4,273 per sq.ft. Estimated EMR (19,595 Pacres estimated pric 21-51 Distribution (19,505) Property (8) Society (15) Property (16) Society (16) (16) S	e: Mumbai price Trends as s sq.ft ✓ Configuration Balconies as & Tax tulsi Darshan ndusive, Property Age 1 to 5 Year Old			
Places nearby 206, Neral, Mumbal Beyond Thane, Mumbal Aayush Nursing Home Sai Hospital SMB Restaurant & Bir	View AI (5)			
Transaction Type: Resale  Property Ownership: Co-operative S  Property Ownership: Co-operative S	rnishing: Unfurnished Parking: 1 Covered, 1 Open			



# Vastukala Consultants (I) Pvt. Ltd.

An ISO 9001:2015 Certified Company

Property	Residential Flat
Source	https://www.99acres.com/
Area Туре	Carpet
Area	410
Percentage	20%
Rate / Sq. feet on BuiltUp area	₹ 5,122.00
Floor	





# Justification for price / rate

The Market Value of the property is based on facts of markets discovered by us during our enquiries, however the government rate value in this case is less than the market value arrived by us. We are of the opinion that the value arrive by us will prove to be correct if an Auction of the subject property is carried out. As far as Market Value in Index II is concerned, it is not possible to comment on same, may be government rates are fixed by sampling during same point of time in part and whereas, Market values change every month.

In most of the cases the actual deal amount or Transaction value is not reflected in Index II because of various Market practices. As Valuer, we always try to give a value which is correct reflection of actual transaction value irrespective of any factors in market.

We hope this will satisfy your requirements.

# Think.Innovate.Create





Valuation Report Prepared For: SBIRACPC Ghatkopar (West)/ Smt. Snehal Chandrakant Wani & Shri. Chandrakant Ganesh Wani.(000231/000142)

As a result of my appraisal and analysis, it is my considered opinion that of the above property in the prevailing condition with aforesaid specifications is **₹0.00 (Rupees Only).** 

Place : Mumbai Date : 16.08.2022

For VASTUKALA CON	isultants (i) pvt. Lte	D.	ASTURA	CONSULTANY S TEV Consultants Valuers & Appraisers Charlend Enjines FIEF F10262	
C.M.D.	Director		. HIN	FH 982/0 FH 982/0 CCTT (NICCT/1-14/ 52/2008-09 MH2010 PTC <sup>1</sup> S	
	L0366 E/TCC/2021-22/86/3 nspected the property	y detailed in the Valuation R	eport dated		on
		r and reasonable market value o	of the propert		
(Rupees Date		(Name & De	Signat signation of th	only). ture he Inspecting Offic	ial/s)
Countersigned (BRANCH MANAGER)					
		Enclosures			7
Declaration-cum-undertaking from the valuer (Annexure-IV)			Attached		
Model code of conduct for valuer - (Annexure V)			Attached	7	
	Think.	Innovate.Cre	ate		_



#### (Annexure-IV)

#### **DECLARATION-CUM-UNDERTAKING**

I, Manoj Chalikwar son of Shri. Baburao Chalikwar do hereby solemnly affirm and state that:

- a. I am a citizen of India.
- b. I will not undertake valuation of any assets in which I have a direct or indirect interest or become so interested at any time during a period of three years prior to my appointment as valuer or three years after the valuation of assets was conducted by me.
- c. The information furnished in my valuation report dated 16.08.2022 is true and correct to the best of my knowledge and belief and I have made an impartial and true valuation of the property.
- d. I/my authorized representative have personally inspected the property on 12.08.2022. The work is not sub contracted to any other valuer and carried out by myself.
- e. Valuation report is submitted in the format as prescribed by the bank.
- f. I have not been depanelled / delisted by any other bank and in case any such depanelment by other banks during my empanelment with you, I will inform you within 3 days of such depanelment.
- g. I have not been removed / dismissed from service / employment earlier.
- h. I have not been convicted of any offence and sentenced to a term of imprisonment
- i. I have not been found guilty of misconduct in my professional capacity.
- j. I have not been declared to be unsound mind
- k. I am not an undischarged bankrupt, or has not applied to be adjudicated as a bankrupt;
- I. I am not an undischarged insolvent.
- m. I have not been levied a penalty under section 271J of Income-tax Act, 1961 (43 of 1961) and time limit for filing appeal before Commissioner of Income-tax (Appeals) or Income-tax Appellate Tribunal, as the case may be has expired, or such penalty has been confirmed by Income-tax Appellate Tribunal, and five years have not elapsed after levy of such penalty
- n. I have not been convicted of an offence connected with any proceeding under the Income Tax Act 1961, Wealth Tax Act 1957 or Gift Tax Act 1958 and
- o. My PAN Card number as applicable is AERPC9086P
- p. I undertake to keep you informed of any events or happenings which would make me ineligible for empanelment as a valuer
- q. I have not concealed or suppressed any material information, facts and records and I have made a complete and full disclosure
- r. I have read the Handbook on Policy, Standards and procedure for Real Estate Valuation, 2011 of the IBA and this report is in conformity to the 'Standards' enshrined for valuation in the Part B of the above handbook to the best of my ability.
- s. I have read the International Valuation Standards (IVS) and the report submitted to the Bank for the respective asset class is in conformity to the 'Standards' as enshrined for valuation in the IVS in 'General Standards' and 'Asset Standards' as applicable. The valuation report is submitted in the prescribed format of the bank.
- t. I abide by the Model Code of Conduct for empanelment of valuer in the Bank. (Annexure V A signed copy of same to be taken and kept along with this declaration)

- u. I am valuer registered with Insolvency & Bankruptcy Board of India (IBBI)
- v. My CIBIL Score and credit worthiness is as per Bank's guidelines.
- w. I am competent to sign this valuation report.





- x. I will undertake the valuation work on receipt of Letter of Engagement generated from the system (i.e. LLMS / LOS) only.
- y. Further, I hereby provide the following information.

No.	Particulars	Valuer comment		
1	background information of the asset being valued;	The property under consideration is purchased by from vide dated .		
2	purpose of valuation and appointing authority	As per the request from State Bank of India, RACPC Ghatkopar (West) to assess Fair Market Value value of the property for Market Value purpose		
3	identity of the valuer and any other experts involved in the valuation;	Manoj Chalikwar - ® Regd. Valuer Bhavika chavan - ® Valuation Engineer Bhavika chavan - ® Technical Manager Aniket Navale - ® Technical Officer		
4	disclosure of valuer interest or conflict, if any;	We have no interest, either direct or indirect, in the property valued, Further to state that we do not have relation or any connection with property owner / applicant directly or indirectly. Further to state that we are an independent Valuer and in no way related to property owner / applicant		
5	date of appointment, valuation date and date of report;	Date of Appointment - 12.08.2022 Valuation Date - 16.08.2022 Date of Report - 16.08.2022		
6	inspections and/or investigations undertaken;	Physical Inspection done on - 12.08.2022		
7	nature and sources of the information used or relied upon;	Market Survey at the time of site visit Ready Reckoner rates / Circle rates Online search for Registered Transactions Online Price Indicators on real estate portals Enquiries with Real estate consultants Existing data of Valuation assignments carried out by us		
8	Procedures adopted in carrying out the valuation and valuation standards followed;	Sales Comparative Method		
9	restrictions on use of the report, if any;	This valuation is for the use of the party to whom it is addressed and for no other purpose. No responsibility is accepted to any third party who may use or rely on the whole or any part of this valuation. The valuer has no pecuniary interest that would conflict with the proper valuation of the property.		
10	major factors that were taken into account during the valuation; Think.Inr	current market conditions, demand and supply position, Residential Flat size, location, upswing in real estate prices, sustained demand for Residential Flat, all round development of commercial and Commercial application in the locality etc.		
11	major factors that were not taken into account during the valuation;	-		
12	Caveats, limitations and disclaimers to the extent they explain or elucidate the limitations faced by valuer, which shall not be for the purpose of limiting his responsibility for the valuation report.	Attached		



# Assumptions, Disclaimers, Limitations & Qualifications

#### Value Subject to Change

The subject appraisal exercise is based on prevailing market dynamics as on **16th August 2022** and does not take into account any unforeseeable developments which could impact the same in the future.

## **Our Investigations**

We are not engaged to carry out all possible investigations in relation to the subject property. Where in our report we identify certain limitations to our investigations, this is to enable the reliant party to instruct further investigations where considered appropriate or where we recommend as necessary prior to reliance. Vastukala Consultants India Pvt. Ltd. (VCIPL) is not liable for any loss occasioned by a decision not to conduct further investigations.

## Assumptions

Assumptions are a necessary part of undertaking valuations. VCIPL adopts assumptions for the purpose of providing valuation advice because some matters are not capable of accurate calculations or fall outside the scope of our expertise, or out instructions. The reliant party accepts that the valuation contains certain specific assumptions and acknowledge and accept the risk of that if any of the assumptions adopted in the valuation are incorrect, then this may have an effect on the valuation.

## Information Supplied by Others

The appraisal is based on the information provided by the client. The same has been assumed to be correct and has been used for appraisal exercise. Where it is stated in the report that another party has supplied information to VCIPL, this information is believed to be reliable but VCIPL can accept no responsibility if this should prove not to be so.

#### **Future Matters**

To the extent that the valuation includes any statement as to a future matter, that statement is provided as an estimate and/or opinion based on the information known to VCIPL at the date of this document. VCIPL does not warrant that such statements are accurate or correct.

#### **Map and Plans**

Any sketch, plan or map in this report is included to assist the reader while visualising the property and assume no responsibility in connection with such matters.

## Site Details

Based on inputs received from Client's representative and site visit conducted, we understand that the subject property is Residential Flat, admeasuring **317.00 Sq. Ft. Carpet Area** in the name of **Smt. Snehal Chandrakant Wani & Shri. Chandrakant Ganesh Wani..** Further, VCIPL has assumed that the subject property is free from any encroachment and is available as on the date of the appraisal.

## **Property Title**

Based on our discussion with the Client, we understand that the subject property is owned by **Smt. Snehal Chandrakant Wani & Shri. Chandrakant Ganesh Wani..** For the purpose of this appraisal exercise, we have assumed that the subject property has a clear title and is free from any encumbrances, disputes and claims. VCIPL has made no further enquiries with the relevant local authorities in this regard and does not certify the property as having a clear and marketable title. Further, no legal advice regarding the title and ownership of the subject property has been obtained for the purpose of this appraisal exercise. It has been assumed that the title deeds are clear and marketable.



#### **Environmental Conditions**

We have assumed that the subject property is not contaminated and is not adversely affected by any existing or proposed environmental law and any processes which are carried out on the property are regulated by environmental legislation and are properly licensed by the appropriate authorities.

#### Area

Based on the information provided by the Client's representative, we understand that the Residential Flat, admeasuring **317.00 Sq. Ft. Carpet Area**.

#### **Condition & Repair**

In the absence of any information to the contrary, we have assumed that there are no abnormal ground conditions, nor archaeological remains present which might adversely affect the current or future occupation, development or value of the property. The property is free from rat, infestation, structural or latent defect. No currently known deleterious or hazardous materials or suspect techniques will be used in the construction of or subsequent alteration or additions to the property and comments made in the property details do not purport to express an opinion about, or advise upon, the condition of uninspected parts and should not be taken as making an implied representation or statement about such parts.

## **Valuation Methodology**

For the purpose of this valuation exercise, the valuation methodology used is Direct Comparison Approach Method and proposed Highest and Best Use model is used for analysing development potential.

In case of inadequate recent transaction activity in the subject micro-market, the appraiser would collate details of older transactions. Subsequently, the appraiser would analyse rental / capital value trends in the subject micro-market in order to calculate the percentage increase / decrease in values since the date of the identified transactions. This percentage would then be adopted to project the current value of the same.

Where reliance has been placed upon external sources of information in applying the valuation methodologies, unless otherwise specifically instructed by Client and/or stated in the valuation, VCIPL has not independently verified that information and VCIPL does not advise nor accept it as reliable. The person or entity to whom the report is addressed acknowledges and accepts the risk that if any of the unverified information in the valuation is incorrect, then this may have an effect on the valuation.

#### Not a Structural Survey

We state that this is a valuation report and not a structural survey.

#### Other

# Think.Innovate.Create

All measurements, areas and ages quoted in our report are approximate.

#### Legal

We have not made any allowances with respect to any existing or proposed local legislation relating to taxation on realization of the sale value of the subject property. VCIPL is not required to give testimony or to appear in court by reason of this appraisal report, with reference to the property in question, unless arrangement has been made thereof. Further, no legal advice on any aspects has been obtained for the purpose of this appraisal exercise.

#### **Property specific assumptions**

Based on inputs received from the client and site visit conducted, we understand that the subject property is **Residential Flat**, admeasuring **317.00 Sq. Ft. Carpet Area.** 



# **ASSUMPTIONS, CAVEATS, LIMITATION AND DISCLAIMERS**

- 1. We assume no responsibility for matters of legal nature affecting the property appraised or the title thereto, nor do we render our opinion as to the title, which is assumed to be good and marketable.
- 2. The property is valued as though under responsible ownership.
- 3. It is assumed that the property is free of liens and encumbrances
- 4. It is assumed that there are no hidden or unapparent conditions of the subsoil or structure that would render it more or less valuable. No responsibility is assumed for such conditions or for engineering that might be required to discover such factors.
- 5. There is no direct/ indirect interest in the property valued.
- 6. The rates for valuation of the property are in accordance with the Govt. approved rates and prevailing market rates.

Think.Innovate.Create





## (Annexure-II)

# MODEL CODE OF CONDUCT FOR VALUERS

## Integrity and Fairness

- 1. A valuer shall, in the conduct of his/its business, follow high standards of integrity and fairness in all his/its dealings with his/its clients and other valuers.
- 2. A valuer shall maintain integrity by being honest, straightforward, and forthright in all professional relationships.
- 3. A valuer shall endeavour to ensure that he/it provides true and adequate information and shall not misrepresent any facts or situations.
- 4. A valuer shall refrain from being involved in any action that would bring disrepute to the profession.
- 5. A valuer shall keep public interest foremost while delivering his services.

## **Professional Competence and Due Care**

- 6. A valuer shall render at all times high standards of service, exercise due diligence, ensure proper care and exercise independent professional judgment.
- 7. A valuer shall carry out professional services in accordance with the relevant technical and professional standards that may be specified from time to time.
- 8. A valuer shall continuously maintain professional knowledge and skill to provide competent professional service based on up-to-date developments in practice, prevailing regulations / guidelines and techniques.
- 9. In the preparation of a valuation report, the valuer shall not disclaim liability for his/its expertise or deny his/its duty of care, except to the extent that the assumptions are based on statements of fact provided by the company or its auditors or consultants or information available in public domain and not generated by the valuer.
- 10. A valuer shall not carry out any instruction of the client insofar as they are incompatible with the requirements of integrity, objectivity and independence.
- 11. A valuer shall clearly state to his client the services that he would be competent to provide and the services for which he would be relying on other valuers or professionals or for which the client can have a separate arrangement with other valuers.

## Independence and Disclosure of Interest

- 12. A valuer shall act with objectivity in his/its professional dealings by ensuring that his/its decisions are made without the presence of any bias, conflict of interest, coercion, or undue influence of any party, whether directly connected to the valuation assignment or not.
- 13. A valuer shall not take up an assignment if he/it or any of his/its relatives or associates is not independent in terms of association to the company.
- 14. A valuer shall maintain complete independence in his/its professional relationships and shall conduct the valuation independent of external influences.
- 15. A valuer shall wherever necessary disclose to the clients, possible sources of conflicts of duties and interests,



while providing unbiased services

- 16. A valuer shall not deal in securities of any subject company after any time when he/it first becomes aware of the possibility of his / its association with the valuation, and in accordance with the Securities and Exchange Board of India (Prohibition of Insider Trading)Regulations,2015 or till the time the valuation report becomes public, whichever is earlier.
- 17. A valuer shall not indulge in 'mandate snatching' or offering 'convenience valuations' in order to cater to a company or client's needs.
- 18. As an independent valuer, the valuer shall not charge success fee.
- 19. In any fairness opinion or independent expert opinion submitted by a valuer, if there has been a prior engagement in an unconnected transaction, the valuer shall declare the association with the company during the last five years.

## Confidentiality

20. A valuer shall not use or divulge to other clients orany other party any confidential information about the subject company, which has come to his / itsknowledge without proper and specific authority or unless there is a legal or professional right or duty to disclose.

#### **Information Management**

- 21. A valuer shall ensure that he/ it maintains written contemporaneous records for any decision taken, the reasons for taking the decision, and the information and evidence in support of such decision. This shall be maintained so as to sufficiently enable a reasonable person to take a view on the appropriateness of his /its decisions and actions.
- 22. A valuer shall appear, co-operate and be available for inspections and investigations carried out by the authority, any person authorised by the authority, the registered valuers organisation with which he/it is registered or any other statutory regulatory body.
- 23. A valuer shall provide all information and records as may be required by the authority, the Tribunal, Appellate Tribunal, the registered valuers organisation with which he/it is registered, or any other statutory regulatorybody.
- 24. A valuer while respecting the confidentiality of information acquired during the course of performing professional services, shall maintain proper working papers for a period of three years or such longer period as required in its contract for a specific valuation, for production before a regulatory authority or for a peer review. In the event of a pending case before the Tribunal or Appellate Tribunal, the record shall be maintained till the disposal of the case.

## Gifts and hospitality:

- 25. A valuer or his / its relative shall not accept gifts or hospitality which undermines or affects his independence as a valuer.Explanation: For the purposes of this code the term 'relative' shall have the same meaning as defined in clause (77) of Section 2 of the Companies Act, 2013 (18 of 2013).
- 26. valuer shall not offer gifts or hospitality or a financial or any other advantage to a public servant or any other person with a view to obtain or retain work for himself / itself, or to obtain or retain an advantage in the conduct of profession for himself / itself.



#### Page 25 of 26

## **Remuneration and Costs.**

- 27. A valuer shall provide services for remuneration which is charged in a transparent manner, is a reasonable reflection of the work necessarily and properly undertaken, and is not inconsistent with the applicable rules.
- 28. A valuer shall not accept any fees or charges otherthan those which are disclosed in a written contract with the person to whom he would be rendering service.

#### Occupation, employability and restrictions

- 29. A valuer shall refrain from accepting too many assignments, if he/it is unlikely to be able to devote adequate time to each of his/ its assignments.
- 30. A valuer shall not conduct business which in the opinion of the authority or the registered valuer organisation discredits the profession.

## **Miscellaneous**

- 31. A valuer shall refrain from undertaking to review the work of another valuer of the same client except under written orders from the bank or housing finance institutions and with knowledge of the concerned valuer.
- 32. A valuer shall follow this code as amended or revised from time to time.

Think.Innovate.Create



#### Page 26 of 26

# **DEFINITION OF VALUE FOR THIS SPECIFIC PURPOSE**

This exercise is to assess of the property under reference as on **16th August 2022**.

The term Market Value is defined as

"The most probable price, as of a specified date, in cash, terms equivalent to cash, or in other precisely revealed terms for which the specified property rights would sell after reasonable exposure in a competitive market under all conditions requisite to a fair sale, with the buyer and seller each acting prudently knowledgeably and for self interest assuming that neither is under undue duress".

Fundamental assumptions and conditions presumed in this definition are:

- 1. Buyer and seller are motivated by self-interest.
- 2. Buyer and seller are well informed and are acting prudently.
- 3. The property is exposed for a reasonable time on the open market.
- 4. Payment is made in cash or equivalent or in specified financing terms.

# DECLARATION OF PROFESSIONAL FEES CHARGED

We hereby declare that, our professional fees are not contingent upon the valuation findings. However, if the statute AND/OR clients demands that, the fees should be charged on the percentage of assessed value then, with the full knowledge of the AND/OR end user, it is being charged accordingly.

# VALUATION OF THE PROPERTY PREMISES

Considering various parameters recorded herein above, existing economic scenario, and the information that is available with reference to the development of neighborhood and method selected for valuation, we are of the opinion that, the property premises can be assessed for this particular purpose at **₹ 0.00 (Rupees Only).** 

# For VASTUKALA CONSULTANTS (I) PVT. LTD.

C.M.D.

# Director Think.Innovate.Create

#### Manoj Chalikwar

Govt. Reg. Valuer Chartered Engineer (India) Reg. No. IBBI/RV/07/2018/10366 AM161706-3 SBI Empanelment No.: SME/TCC/2021-22/86/3



