

Vastukala Consultants (I) Pvt. Ltd.

Valuation Report of the Immovable Property



Details of the property under consideration:

Name of Proposed Purchaser: Mrs. Bharati Jaywant Pawar & Mr. Jaywant Narsanna Pawar Name of Owner: Mrs. Shilpa Sudesh Kadam & Mr. Sudesh Bagaram Kadam

Residential Flat No. C-9, 2nd Floor, Wing - C, "Golden Springs Co-op. Hsg. oc. Ltd.", Off Surendra Nagar Road No 2, Village - Kole Kalyan, Kalina, Taluka - Andheri, District - Mumbai Suburban, Santacruz (East), Mumbai, PIN - 400 098, State - Maharashtra, India.

Latitude Longitude: 19°4'32.3"N 72°51'53.6"E

Intended User:

Cosmos Bank

Malad (East) Branch

Shop No. 1, 2 & 3 Khandwala Lane, Khandwala Arcade, Off Daffatry Road, Malad East, Mumbai 400097



Our Pan India Presence at:

Nanded Mumbai

Aurangabad Pune

Thane Nashik

Ahmedabad Opelhi NCR

Rajkot 💡 Raipur Jaipur

Regd. Office

B1-001, U/B Floor, BOOMERANG, Chandivali Farm Road, Powai, Andheri East, Mumbai: 400072, (M.S), India

2247495919 247495919

🔀 mumbai@vastukala.co.in www.vastukala.co.in



Vastukala Consultants (I) Pvt. Ltd.

Page 2 of 21

Vastu/Mumbai/02/2025/014413/2310691 21/22-341-JASH Date: 21.02.2025

VALUATION OPINION REPORT

This is to certify that the property bearing Residential Flat No. C-9, 2nd Floor, Wing - C, "Golden Springs Co-op. Hsg. oc. Ltd.", Off Surendra Nagar Road No 2, Village - Kole Kalyan, Kalina, Taluka - Andheri, District - Mumbai Suburban, Santacruz (East), Mumbai, PIN - 400 098, State - Maharashtra, India belongs to Mrs. Shilpa Sudesh Kadam & Mr. Sudesh Bagaram Kadam. Name of Proposed Purchaser is Mrs. Bharati Jaywant Pawar & Mr. Jaywant Narsanna Pawar.

Boundaries of the property

: Garden / Sundar Nagar Road No. 2 North

South Centaur Residency

East Residential Building

West A & B Wing of Golden Springs CHSL

Considering various parameters recorded, existing economic scenario, and the information that is available with reference to the development of neighbourhood and method selected for valuation, we are of the opinion that, the property premises can be assessed for this particular purpose at ₹ 1,41,90,120.00 (Rupees One Crore Forty One Lakhs Ninety Thousands One Hundred And Twenty Only).

The valuation of the property is based on the documents produced by the concern. Legal aspects have not been taken into considerations while preparing this report.

Hence certified

For VASTUKALA CONSULTANTS (I) PVT. LTD.

Director Auth. Sign.



Manoj Chalikwar

Govt. Reg. Valuer Chartered Engineer (India) Reg. No. IBBI/RV/07/2018/10366

Cosmos Bank Empanelment No.: HO/Credit/87/2022-23

💡 Aurangabad 🛛 🦞 Pune

Encl.: Valuation report



Our Pan India Presence at:

Nanded

Mumbai

Thane Nashik Ahmedabad Opelhi NCR Rajkot

💡 Raipur 💡 Jaipur

Regd. Office

B1-001, U/B Floor, BOOMERANG, Chandivali Farm Road, Powai, Andheri East, Mumbai: 400072, (M.S), India

+91 2247495919

mumbai@vastukala.co.in www.vastukala.co.in

Residential Flat No. C-9, 2nd Floor, Wing - C, **"Golden Springs Co-op. Hsg. oc. Ltd."**, Off Surendra Nagar Road No 2, Village - Kole Kalyan, Kalina, Taluka - Andheri, District - Mumbai Suburban, Santacruz (East), Mumbai, PIN - 400 098, State -

Maharashtra, India Form 0-1

(See Rule 8 D)

REPORT OF VALUATION OF IMMOVABLE PROPERTY (OTHER THAN AGRICULTURAL LANDS, PLANTATIONS, FORESTS, MINES AND QUARRIES)

GENERAL:

1	Purpose for which the valuation is made	To assess Fair Market Value as on 21.02.2025 for Housing Loan Purpose.			
1	Date of inspection	20.02.2025			
3	Name of the owner / owners	Mrs. Shilpa Sudesh Kadam & Mr. Sudesh Bagaram Kadam			
	Name of the proposed purchaser	Mrs. Bharati Jaywant Pawar & Mr. Jaywant Narsanna Pawar			
4	If the property is under joint ownership / co-ownership, share of each such owner. Are the shares undivided?	Joint Ownership Details of ownership share is not available			
5	Brief description of the property	Address: Residential Flat No. C-9, 2 nd Floor, Wing - C, "Golden Springs Co-op. Hsg. oc. Ltd.", Off Surendra Nagar Road No 2, Village - Kole Kalyan, Kalina, Taluka - Andheri, District - Mumbai Suburban, Santacruz (East), Mumbai, PIN - 400 098, State - Maharashtra, India. Contact Person: Mr. Jaywant Pawar (Proposed Purchaser) Contact No. 9892930396			
6	Location, Street, ward no	Off Surendra Nagar Road No 2 Village - Kole Kalyan, Kalina District - Mumbai Suburban			
7	Survey / Plot No. of land	CTS No - 5651, 5656(pt), 5658, 5659 & 5660 of Village - Kole Kalyan			
8	Is the property situated in residential/ commercial/ mixed area/ Residential area?	Residential Area			
9	Classification of locality-high class/ middle class/poor class	Middle Class			
10	Proximity to civic amenities like schools, Hospitals, Units, market, cinemas etc.	All the amenities are available in the vicinity			
11	Means and proximity to surface communication by which the locality is served	Served by Buses, Taxies, Auto and Private Cars			
	LAND				





12	Area of Unit supported by documentary proof. Shape, dimension and physical features	Carpet Area in Sq. Ft. = 466.50 (Area as per Site measurement) Built Up Area in Sq. Ft. = 540.00 (Area As Per Draft Agreement for sale)		
13	Roads, Streets or lanes on which the land is abutting	Village - Kole Kalyan, KalinaTaluka - Andheri, District - Mumbai Suburban, Pin - PIN - 400 098		
14	If freehold or leasehold land	Free Hold.		
15	If leasehold, the name of Lessor/lessee, nature of lease, date of commencement and termination of lease and terms of renewal of lease. (i) Initial Premium (ii) Ground Rent payable per annum (iii) Unearned increased payable to the Lessor in the event of sale or transfer	N.A.		
16	Is there any restriction covenant in regard to use of land? If so, attach a copy of the covenant.	As per documents		
17	Are there any agreements of easements? If so, attach a copy of the covenant	Information not available		
18	Does the land fall in an area included in any Town Planning Scheme or any Development Plan of Government or any statutory body? If so, give Particulars.	Information not available		
19	Has any contribution been made towards development or is any demand for such contribution still outstanding?	Information not available		
20	Has the whole or part of the land been notified for acquisition by government or any statutory body? Give date of the notification.	No		
	Attach a dimensioned site plan	N.A.		
	IMPROVEMENTS			
22	Attach plans and elevations of all structures standing on the land and a lay-out plan.	Information not available		
23	Furnish technical details of the building on a separate sheet (The Annexure to this form may be used)	Attached		
24	Is the building owner occupied/ tenanted/ both?	Tenant Occupied - Mr. Rohit Pawar, Since last 3 Years		
	If the property owner occupied, specify portion and extent of area under owner-occupation	Fully Tenant Occupied		
25	What is the Floor Space Index permissible and Percentage actually utilized?	Floor Space Index permissible - As per MCGM norms Percentage actually utilized – Details not available		





26	RENTS	S			
	(i)	Names of tenants/ lessees/ licensees, etc	Tenant Occupied - Mr. Rohit Pawar, Since last 3 Years		
	(ii)	Portions in their occupation	Fully Tenant Occupied		
	(iii)	Monthly or annual rent/compensation/license fee, etc. paid by each	40,000/- (Expected rental income per month)		
	(iv)	Gross amount received for the whole property	N.A.		
27		y of the occupants related to, or close to ss associates of the owner?	Information not available		
28	fixtures ranges	arate amount being recovered for the use of s, like fans, geysers, refrigerators, cooking , built-in wardrobes, etc. or for services s? If so, give details	N. A.		
29		etails of the water and electricity charges, If any, orne by the owner	N. A.		
30		e tenant to bear the whole or part of the cost and maintenance? Give particulars	N. A.		
31		is installed, who is to bear the cost of nance and operation-owner or tenant?	N. A.		
32	If a pump is installed, who is to bear the cost of maintenance and operation- owner or tenant?		N. A.		
33	Who has to bear the cost of electricity charges for lighting of common space like entrance hall, stairs, passage, compound, etc. owner or tenant?		N. A.		
34	What is the amount of property tax? Who is to bear it? Give details with documentary proof		Information not available		
35		ouilding insured? If so, give the policy no., t for which it is insured and the annual premium	Information not available		
36	-	dispute between landlord and tenant regarding and in a court of rent?	N. A.		
37	Has any standard rent been fixed for the premises under any law relating to the control of rent?		N. A.		
26	SALES				
37	Give instances of sales of immovable property in the locality on a separate sheet, indicating the Name and address of the property, registration No., sale price and area of land sold.		As per sub registrar of assurance records		
38	Land ra	ate adopted in this valuation	N. A. as the property under consideration is a Residential flat in a building. The rate is considered as composite rate.		
39	If sale instances are not available or not relied up on, the basis of arriving at the land rate		N. A.		





40	COST OF CONSTRUCTION		
41	Year of commencement of construction and year of completion	Year of Completion – 1984 (As per occupancy certificate)	
42	What was the method of construction, by contract/By employing Labour directly/ both?	N. A.	
43	For items of work done on contract, produce copies of agreements	N. A.	
44	For items of work done by engaging Labour directly, give basic rates of materials and Labour supported by documentary proof.	N. A.	
	Remark:		

PART II- VALUATION

GENERAL:

Under the instruction of Cosmos Bank, Malad (East) Branch to assess Fair Market Value as on 21.02.2025 for Residential Flat No. C-9, 2nd Floor, Wing - C, "Golden Springs Co-op. Hsg. oc. Ltd.", Off Surendra Nagar Road No 2, Village - Kole Kalyan, Kalina, Taluka - Andheri, District - Mumbai Suburban, Santacruz (East), Mumbai, PIN - 400 098, State - Maharashtra, India belongs to Mrs. Shilpa Sudesh Kadam. Name of Proposed Purchaser is Mrs. Bharati Jaywant Pawar & Mr. Jaywant Narsanna Pawar.

We are in receipt of the following documents:

1)	Copy of Agreement for sale Registration No. 7617/2016 Dated 24.08.2016 between Mr. Sharad Dnynoba Savant(The Vendor) And Mrs. Shilpa Sudesh Kadam & Mr. Sudesh Bagaram Kadam(The Purchasers).
2)	Copy of Draft Agreement for sale between Mrs. Shilpa Sudesh Kadam & Mr. Sudesh Bagaram Kadam(The Transferor) And Mrs. Bharati Jaywant Pawar & Mr. Jaywant Narsanna Pawar(The Transferee) (Made in March 2025).
3)	Copy of Occupancy Certificate No. CE/7365/BSII/AN Dated 26.04.1984 issued by Municipal Corporation of Greater Mumbai.

Location

The said building is located at Village - Kole Kalyan, Kalina, Taluka - Andheri, District - Mumbai Suburban, PIN - 400 098. The property falls in Residential Zone. It is at a traveling distance 2.6 km. from Santacruz Railway Station.

Building

The building under reference is having Ground + 4 Upper Floors. It is a R.C.C. Framed Structure with 9" thick external walls and 6" Thk. Brick Masonery walls. The external condition of building is Normal. The building is used for Residential purpose. 2nd Floor is having 3 Residential Flat. The building is without lift.

Residential Flat:

The Residential Flat under reference is situated on the 2nd Floor The composition of Residential Flat is 2 Bedroom + Living



Vastukala Consultants (I) Pvt. Ltd.

An ISO 9001: 2015 Certified Company



Room + Kitchen + Passage + WC + Toilet.(i.e. 1 BHK flat converted in to 2 BHK flat by converting kitchen into bedroom and kitchen shifted to hall) This Residential Flat is Vitrified tile flooring, Teak wood door frame with flush shutters, Powder coated Aluminum sliding windows, Concealed plumbing with C.P. fittings. Electrical wiring with concealed etc.

Valuation as on 21st February 2025

The Built Up Area of the Residential Flat	:	540.00 Sq. Ft.
---	---	----------------

Deduct Depreciation:

Year of Construction of the building		1984 (As per occupancy certificate)
Expected total life of building	:	60 Years
Age of the building	:	41 Years
Cost of Construction	:	540.00 Sq. Ft. X ₹ 2,800.00 = ₹ 15,12,000.00
Depreciation {(100 - 10) X (41 / 60)}		61.50%
Amount of depreciation		₹ 9,29,880.00
Guideline rate obtained from the Stamp Duty Ready Reckoner for new property		₹ 1,48,671/- per Sq. M. i.e. ₹ 13,812/- per Sq. Ft.
Guideline rate (after depreciate)		₹ 1,23,292/- per Sq. M. i.e. ₹ 11,454/- per Sq. Ft.
Value of property	:	540.00 Sq. Ft. X ₹ 28,000 = ₹1,51,20,000
Total Value of property as on 21st February 2025	V	₹1,51,20,000.00

(Area of property x market rate of developed land & Residential premises as on 2025 - 2026 published in The Indian Valuer's Directory and Reference Book for purpose of valuation. – Depreciation)

Fair value of the property as on 21st February 2025	:/	₹ 1,51,20,000.00 - ₹ 9,29,880.00 = ₹ 1,41,90,120.00
Total Value of the property	/ :	₹ 1,41,90,120.00
The realizable value of the property	:	₹1,27,71,108.00
Distress value of the property	:	₹1,13,52,096.00
Insurable value of the property (540.00 X 2,800.00)		₹15,12,000.00
Guideline value of the property (540.00 X 11454.00)	:	₹61,85,160.00

Taking into consideration above said facts, we can evaluate the value of Valuation Report of Residential Flat No. C-9, 2nd Floor, Wing - C, "Golden Springs Co-op. Hsg. oc. Ltd.", Off Surendra Nagar Road No 2, Village - Kole Kalyan, Kalina, Taluka - Andheri, District - Mumbai Suburban, Santacruz (East), Mumbai, PIN - 400 098, State - Maharashtra, India for this particular purpose at ₹ 1,41,90,120.00 (Rupees One Crore Forty One Lakhs Ninety Thousands One Hundred And Twenty Only) as on 21st February 2025

NOTES

1. I, Manoj Chalikwar with my experience and ability to judgment I am of the considered opinion that the fair market value



Vastukala Consultants (I) Pvt. Ltd.

An ISO 9001: 2015 Certified Company

Valuers & Appraisers
Architects & Architects & Architects & Appraisers
Charletor Designers
Charletor Senginers
Charletor Senginer
Charletor Senginer
MH2010 PTO VI

of the property as on 21st February 2025 is ₹ 1,41,90,120.00 (Rupees One Crore Forty One Lakhs Ninety Thousands One Hundred And Twenty Only) Value varies with time and purpose and hence this value should not be referred for any purpose other than mentioned in this report.

- 2. This valuation is done on the basis of information, which the valuer has obtained by information provided by the client about the premises and location of the surrounding area and also prevailing rates in the surrounding area, and further subject to document as mentioned in valuation report.
- 3. This valuer should not be held responsible for authentication of documents, clear title and other such related matters. For that purpose Latest Legal Opinion should be sought.







PART III- VALUATION

I, hereby declare that

- a. The information furnished in part I is true and correct to the best of my knowledge and belief;
- b. I have no direct or indirect interest in the property valued:

ANNEXURE TO FORM 0-1

Technical details

Main Building

1	No. of floo	rs and height of each floor	:	Ground + 4 Upper Floors	
2	Plinth area floor wise as per IS 3361-1966		:	N.A. as the said property is a Residential Flat Situated on 2 nd Floor	
3	Year of co	nstruction	:	1984 (As per occupancy certificate)	
4	Estimated	future life	:	19 Years Subject to proper, preventive periodic maintenance & structural repairs	
5	Type of co frame/ stee	onstruction- load bearing walls/RCC el frame	:\	R.C.C. Framed Structure	
6	Type of for	undations	V	R.C.C. Foundation	
7	Walls			All external walls are 9" thick and partition walls are 6" Thk. Brick Masonery.	
8	Partitions		:	6" Thk. Brick Masonery.	
9	Doors and Windows		7	Teak wood door frame with flush shutters, Powder coated Aluminum sliding windows, .	
10	Flooring		:	Vitrified tile flooring.	
11	Finishing			Cement Plastering.	
12	Roofing and terracing			R.C.C. slab.	
13	Special architectural or decorative features, if any			No	
14	(i) Internal wiring – surface or conduit		:	Concealed plumbing with C.P. fittings. Electrical wiring with	
	(ii)	Class of fittings: Superior/Ordinary/ Poor.		concealed	





Technical details

Main Building

15	Sanitary i	nstallations	:	As per Requirement
	(i)	No. of water closets		
	(ii)	No. of lavatory basins		
	(iii)	No. of urinals		
	(iv)	No. of sink		
16	Class of f white/ordi	ittings: Superior colored / superior nary.	:	Superior White
17	Compound wall Height and length Type of construction		:	6'.0" High, R.C.C. column with B. B. masonry wall
18	No. of lifts and capacity		:	Not Provided TM
19	Underground sump – capacity and type of construction		:	RCC Tank
20	Over-head tank Location, capacity Type of construction		:	RCC Tank on Terrace
21	Pumps- n	o. and their horse power		May be provided as per requirement
22		d paving within the compound ate area and type of paving	į	Chequred tiles in open spaces, etc.
23	•	disposal – whereas connected to public septic tanks provided, no. and capacity	:	Connected to Municipal Sewerage System





Actual Site Photographs
























Actual Site Photographs









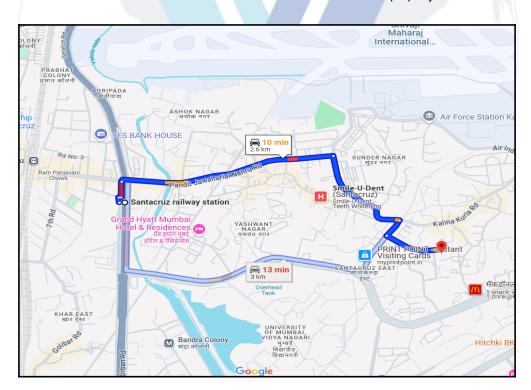




Route Map of the property



Note: Red Place mark shows the exact location of the property



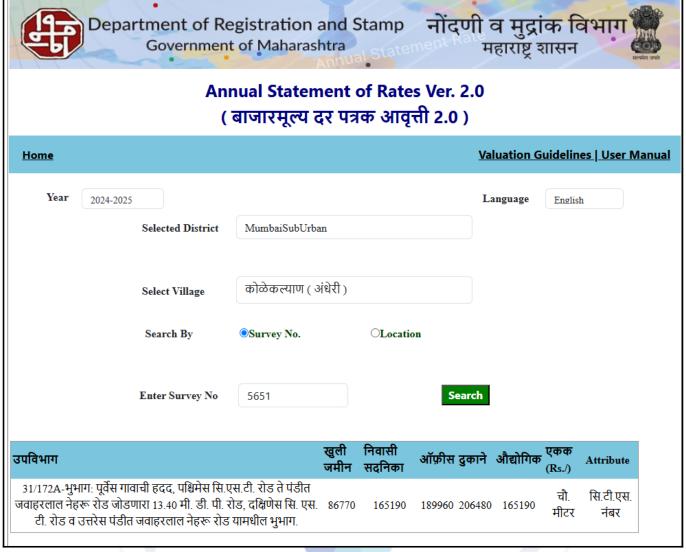
Longitude Latitude: 19°4'32.3"N 72°51'53.6"E

Note: The Blue line shows the route to site distance from nearest Railway Station (Santacruz - 2.6 km.).





Ready Reckoner Rate



		All and the second		
Stamp Duty Ready Reckoner Market Value Rate for Flat	165190			
Decrease by 10% on Flat Located on 2 nd Floor	16519	1/4		
Stamp Duty Ready Reckoner Market Value Rate (After Increase/Decrease) (A)	1,48,671.00	Sq. Mtr.	13,812.00	Sq. Ft.
Stamp Duty Ready Reckoner Market value Rate for Land (B)	86770			
The difference between land rate and building rate(A-B=C)	61,901.00			
Percentage after Depreciation as per table(D)	41%			
Rate to be adopted after considering depreciation [B + (C X D)]	1,23,292.00	Sq. Mtr.	11,454.00	Sq. Ft.

Building not having lift

The following table gives the valuation of residential building / flat / commercial unit / office in such building on above floor where there is no lift. Depending upon the floor, ready reckoner rates will be reduced.

	Floor on which flat is Located	Rate to be adopted
a)	Ground Floor / Stilt / Floor	100%
b)	First Floor	95%
c)	Second Floor	90%
d)	Third Floor	85%



Since 1989



Valuers & Appraisers
Architects & Inferio Designers (i)
Tex Consultants
Leader's Engineer

MH 2010 VIVI

	F. d. Fl	000/
e)	Fourth Floor and above	80%

Depreciation Percentage Table

Completed Age of Building in Years	Value in percent after depreciation		
	R.C.C Structure / other Pukka Structure	Cessed Building, Half or Semi-Pukka Structure & Kaccha Structure.	
0 to 2 Years	100%	100%	
Above 2 & up to 5 Years	95%	95%	
Above 5 Years	After initial 5 year for every year 1% depreciation is to be considered. However maximum deduction available as per this shall be 70% of Market Value rate	After initial 5 year for every year 1.5% depreciation is to be considered. However maximum deduction available as per this shall be 85% of Market Value rate	

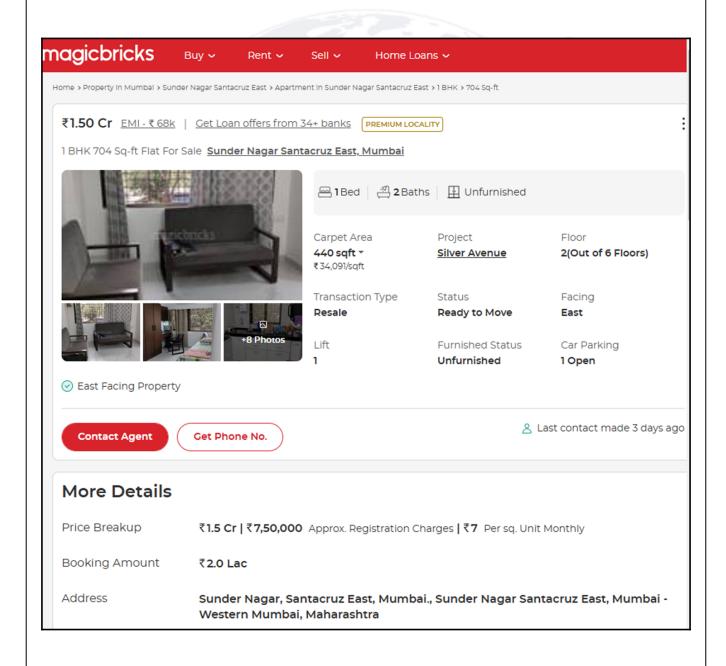






Price Indicators

Property	Sunder Nagar, Santacruz East		
Source	magic bricks		
Floor	2nd		
	Carpet	Built Up	Saleable
Area	440.00	528.00	-
Percentage	-	20%	-
Rate Per Sq. Ft.	₹34,091.00	₹28,409.00	-

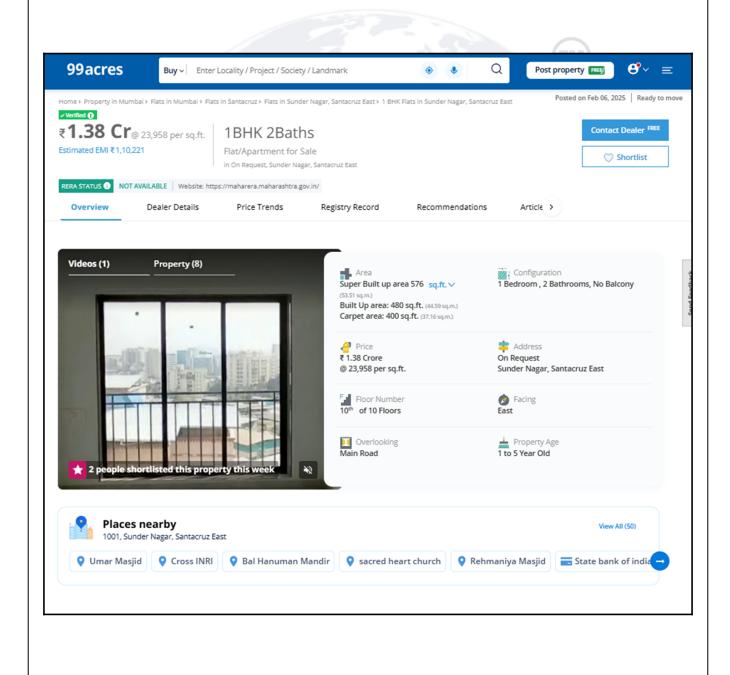






Price Indicators

Property	Sunder Nagar, Santacruz East		
Source	https://www.99acres.com	https://www.99acres.com/	
Floor	10th		
	Carpet	Built Up	Saleable
Area	400.00	480.00	576.00
Percentage	-	20%	20%
Rate Per Sq. Ft.	₹34,500.00	₹28,750.00	₹23,958.00







Sale Instances

Property	Sunder Nagar, Santacruz East		
Source	Index no.2		
Floor	3rd		
	Carpet	Built Up	Saleable
Area	664.00	730.40	-
Percentage	-	10%	-
Rate Per Sq. Ft.	₹31,627.00	₹28,751.00	-

02/2025, 12:03	igr_180	47
18047514 20-10-2024 Note:-Generated Through eSearch Module,For original report please contact concern SRO office.	सूची क्र.2	दुय्यम निबंधक : सह दु.नि. अंधेरी 7 दस्त क्रमांक : 18047/2024 नोदंणी :
contact concern SNO office.	गावाचे नाव : कोलेकल्या	Regn:63m
())विलेखाचा प्रकार	करारनामा	<u> </u>
(2)मोबदला	21000000	
(3) बाजारभाव(भाडेपटटयाच्या बाबतितपटटाकार आकारणी देतो की पटटेदार ते नमुद करावे)	11788784.35	
(4) भू-मापन,पोटहिस्सा व घरक्रमांक(असल्यास)	1) पालिकेचे नाव:Mumbai Ma.na.pa. इतर वर्णन :, इतर माहिती: सदिनका क्र 301,3 रा मजला,सी विंग बिल्डिंग नं 2 इमराल्ड बाय ग्लोबल इंफ्राप्रोजेक्टस सुंदर नगर रोड नं.2 किलना सांताक्रूझ पूर्व मुंबई - 400098. सदिनकेचे रेरा प्रमाणे क्षेत्रफळ 641.75 चौ.फूट कारपेट आणि बाल्कनी क्षेत्र 22.28 चौ.फूट कारपेट,सोबत 1 कारपार्किंग सहित.इतर माहिती व मिळकतीचे वर्णन दस्तात नमूद केल्याप्रमाणे.((C.T.S. Number: 4840 A, 4840 B, 4840C;))	
(5) क्षेत्रफळ	67.88 चौ.मीटर	
(6)आकारणी किंवा जुडी देण्यात असेल तेव्हा.		
(७) दस्तऐवज करुन देणा-या/लिहून ठेवणा-या पक्षकाराचे नाव किंवा दिवाणी न्यायालयाचा हुकुमनामा किंवा आदेश असल्यास,प्रतिवादिचे नाव व पत्ता.	दीपक तळ्ये वय:-54 पत्ता:-प्लॉट नं: शॉप न	ार नीरज सुरेंद्र जैन तर्फे कबुलीजबाबकरिता मुखत्यार i 1, माळा नं: -, इमारतीचे नाव: प्रथम को ऑप हौ सो ली, ii समाज रोड, महाराष्ट्र, मुम्बई. पिन कोड:-400057 पॅन
(8)दस्तऐवज करुन घेणा-या पक्षकाराचे व किंवा दिवाणी न्यायालयाचा हुकुमनामा किंवा आदेश असल्यास,प्रतिवादिचे नाव व पत्ता	सुलेख बंगलोज, ब्लॉक नं: भरुच,गुजरात, रे नं:-CAGPP8858M 2): नाव:-यथार्थ सुरेशचंद्र सिन्हाल वय:	.30; पत्ता:-प्लॉट नं: एए/29, माळा नं:-, इमारतीचे नाव: गेड नं: भोलाव, गुजरात, भरुच. िपन कोड:-392001 ॉन -30; पत्ता:-प्लॉट नं: एए/29, माळा नं:-, इमारतीचे नाव: गेड नं: भोलाव, गुजरात, भरुच. िपन कोड:-392001 ॉन
(9) दस्तऐवज करून दिल्याचा दिनांक	11/10/2024	
(10)दस्त नोंदणी केल्याचा दिनांक	11/10/2024	
(11)अनुक्रमांक,खंड व पृष्ठ	18047/2024	
(12)बाजारभावाप्रमाणे मुद्रांक शुल्क	1260000	·
(13)बाजारभावाप्रमाणे नोंदणी शुल्क	30000	





Sale Instances

Property	Sunder Nagar, Santacro	Sunder Nagar, Santacruz East		
Source	Index no.2	Index no.2		
Floor	10th	10th		
	Carpet	Built Up	Saleable	
Area	779.00	934.80	-	
Percentage	-	20%	-	
Rate Per Sq. Ft.	₹35,800.00	₹29,833.00	-	

2/2025, 11:57	igr_136	86
386514 28-01-2025 Note:-Generated Through eSearch Module,For original report please contact concern SRO office.	सूची क्र.2	दुय्यम निबंधक : सह दु.नि. अंधेरी 7 दस्त क्रमांक : 1386/2025 नोदंणी : Regn:63m
	गावाचे नाव : कोलेकल्या	ाण
(1)विलेखाचा प्रकार	करारनामा	
(2)मोबदला	27887842	
(3) बाजारभाव(भाडेपटटयाच्या बाबतितपटटाकार आकारणी देतो की पटटेदार ते नमुद करावे)	14384041.65	
(4) भू-मापन,पोटहिस्सा व घरक्रमांक(असल्यास)	1) पालिकेचे नाव:Mumbai Ma.na.pa. इतर वर्णन :सदिनका नं: 1004 ए विंग, माळा नं: 10 वा मजला, इमारतीचे नाव: एलोरा,गोल्डन पेबल्स को ऑप हौ सो लि, ब्लॉक नं: सुंदर नगर रोड नं 2 विद्यानगरी, रोड : किलना सांताक्रूझ पूर्व मुंबई 400098, इतर माहिती: मिळकतीचे एकूण क्षेत्र 72.37 चौ मी रेरा कारपेट एरिया— सोबत 1 कार पार्किंग स्पेस नं बी 2-010((C.T.S. Number : 5653A, 5657A, 5779, 5788, 5784, 5785 and 5798 ;))	
(5) क्षेत्रफळ	79.61 चौ.मीटर	
(6)आकारणी किंवा जुडी देण्यात असेल तेव्हा.		
(७) दस्तऐवज करुन देणा-या/लिहून ठेवणा-या पक्षकाराचे नाव किंवा दिवाणी न्यायालयाचा हुकुमनामा किंवा आदेश असल्यास,प्रतिवादिचे नाव व पत्ता.	 नाव:-कोलते पाटील डेव्हलपर्स िल चे ऑथोराईज सिग्नेटरी नेल्सन केविन मिस्किथ तर्फे मुखत्यार नितीन माने वय:-50 पत्ता:-प्लॉट नं: -, माळा नं: 8 वा मजला, इमारतीचे नाव: सिटी बाय, ब्लॉक नं: सी टी एस 14 पी 17 बोट क्लब रोड , रोड नं: पुणे , महाराष्ट्र, पुणे. पिन कोड:-411001 पॅन नं:- AAACK7310G 	
(8)दस्तऐवज करून घेणा-या पक्षकाराचे व किंवा दिवाणी न्यायालयाचा हुकुमनामा किंवा आदेश असल्यास,प्रतिवादिचे नाव व पत्ता	स्प्रिंग्स कॉ ऑप हो सो लि, ब्लॉक नं: सुंदर मुम्बई. पिन कोड:-400098 पॅन नं:-AEII 2): नाव:-कस्तुरी बंगेरा वय:-53; पत्ता:-प	ज़ॉट नं: ए -7, माळा नं: -, इमारतीचे नाव: गोल्डन स्प्रिंग् विलना, रोड नं: सांताकूझ पूर्व मुंबई, महाराष्ट्र, मुम्बई.
(9) दस्तऐवज करुन दिल्याचा दिनांक	24/01/2025	
(10)दस्त नोंदणी केल्याचा दिनांक	27/01/2025	
(11)अनुक्रमांक,खंड व पृष्ठ	1386/2025	
(12)बाजारभावाप्रमाणे मुद्रांक शुल्क	1673400	
(13)बाजारभावाप्रमाणे नोंदणी शुल्क	30000	





DEFINITION OF VALUE FOR THIS SPECIFIC PURPOSE

This exercise is to assess Fair Market Value of the property under reference as on 21st February 2025

The term Value is defined as:

"The most probable price, as of a specified date, in cash, terms equivalent to cash, or in other precisely revealed terms for which the specified property rights would sell after reasonable exposure in a competitive market under all conditions requisite to a fair sale, with the buyer and seller each acting prudently knowledgeably and for self interest assuming that neither is under undue duress".

Fundamental assumptions and conditions presumed in this definition are:

- 1. Buyer and seller are motivated by self-interest.
- 2. Buyer and seller are well informed and are acting prudently.
- 3. The property is exposed for a reasonable time on the open market.
- 4. Payment is made in cash or equivalent or in specified financing terms.

UNDER LYING ASSUMPTIONS

- 1. We assume no responsibility for matters of legal nature affecting the property appraised or the title thereto, nor do we render our opinion as to the title, which is assumed to be good and marketable.
- 2. The property is valued as though under responsible ownership.
- 3. It is assumed that there are no hidden or unapparent conditions of the subsoil or structure that would render it more or less valuable. No responsibility is assumed for such conditions or for engineering that might be required to discover such factors.
- 4. There is no direct/ indirect interest in the property valued.
- 5. The rates for valuation of the property are in accordance with the Govt. approved rates and prevailing market rates.





DECLARATION OF PROFESSIONAL FEES CHARGED

We hereby declare that, our professional fees are not contingent upon the valuation findings. However, if the statute AND/OR clients demands that, the fees should be charged on the percentage of assessed value then, with the full knowledge of the AND/OR end user, it is being charged accordingly.

VALUATION OF THE PROPERTY PREMISES

Considering various parameters recorded herein above, existing economic scenario, and the information that is available with reference to the development of neighborhood and method selected for valuation, we are of the opinion that, the property premises can be assessed and valued for banking purpose as on day for ₹ 1,41,90,120.00 (Rupees One Crore Forty One Lakhs Ninety Thousands One Hundred And Twenty Only).

For VASTUKALA CONSULTANTS (I) PVT. LTD.





