

Vastukala Consultants (I) Pvt. Ltd.

Valuation Report of the Immovable Property



Details of the property under consideration:

Name of Owner: Mr. Suresh Shriram Yadav

Residential Flat No. 506, 5th Floor, Building No 1, "Shri Tirupati Balaji SRA Co-Op. Hsg. Soc. Ltd.", Sahar Road, Koldongri, Village - Vile Parle, Andheri (East), Taluka - Andheri , Mumbai, 400 069, State - Maharashtra, India.

Latitude Longitude: 19°6'48.4"N 72°50'55.7"E

Intended User:

Cosmos Bank

Dadar Branch

Horizon Bldg.,1st Floor, Ranade Road & Gokhale Road, Dadar (West), Mumbai -400 028, State - Maharashtra, Country - India.



Our Pan India Presence at:

Nanded

Aurangabad Pune

Mumbai

Thane

Ahmedabad Opelhi NCR Nashik

Rajkot

💡 Raipur Jaipur

Regd. Office

B1-001, U/B Floor, BOOMERANG, Chandivali Farm Road, Powai, Andheri East, Mumbai: 400072, (M.S), India

+91 2247495919

🚩 mumbai@vastukala.co.in www.vastukala.co.in



Vastukala Consultants (I) Pvt. Ltd.

Page 2 of 18

Vastu/Mumbai/02/2025/014220/2310522 13/11-172-SOVS

Date: 12.02.2025

VALUATION OPINION REPORT

This is to certify that the property bearing Residential Flat No. 506, 5th Floor, Building No 1, "Shri Tirupati Balaji SRA Co-Op. Hsg. Soc. Ltd.", Sahar Road, Koldongri, Village - Vile Parle, Andheri (East), Taluka - Andheri , Mumbai, 400 069, State - Maharashtra, India belongs to Mr. Suresh Shriram Yadav.

Boundaries of the property

North : Residential Building & Internal Road

South Building No. 2

East Slum Area

West Internal Road & D' Mart

Considering various parameters recorded, existing economic scenario, and the information that is available with reference to the development of neighbourhood and method selected for valuation, we are of the opinion that, the property premises can be assessed for this particular purpose at ₹ 60,17,400.00 (Rupees Sixty Lakhs Seventeen Thousands Four Hundred Only).

The valuation of the property is based on the documents produced by the concern. Legal aspects have not been taken into considerations while preparing this report.

Hence certified

For VASTUKALA CONSULTANTS (I) PVT. LTD.

Director Auth. Sign.



Manoj Chalikwar

Govt. Reg. Valuer Chartered Engineer (India) Reg. No. IBBI/RV/07/2018/10366

Cosmos Bank Empanelment No.: HO/Credit/87/2022-23

Encl.: Valuation report



Our Pan India Presence at:

Nanded Mumbai

💡 Aurangabad 🛛 🦓 Pune

Thane Nashik Ahmedabad Opelhi NCR Rajkot

💡 Raipur

💡 Jaipur

Regd. Office

B1-001, U/B Floor, BOOMERANG, Chandivali Farm Road, Powai, Andheri East, Mumbai: 400072, (M.S), India

+91 2247495919

mumbai@vastukala.co.in www.vastukala.co.in

Residential Flat No. 506, 5th Floor, Building No 1, "Shri Tirupati Balaji SRA Co-Op. Hsg. Soc. Ltd.", Sahar Road, Koldongri, Village - Vile Parle, Andheri (East), Taluka - Andheri , Mumbai, 400 069, State - Maharashtra, India Form 0-1

(See Rule 8 D)

REPORT OF VALUATION OF IMMOVABLE PROPERTY (OTHER THAN AGRICULTURAL LANDS, PLANTATIONS, FORESTS, MINES AND QUARRIES)

GENERAL:

1	Purpose for which the valuation is made	To assess Fair Market Value as on 12.02.2025 for Bank Loan Purpose.
1	Date of inspection	11.02.2025
3	Name of the owner / owners	Mr. Suresh Shriram Yadav
4	If the property is under joint ownership / co-ownership, share of each such owner. Are the shares undivided?	Sole Ownership
5	Brief description of the property	Address: Residential Flat No. 506, 5 th Floor, Building No 1, "Shri Tirupati Balaji SRA Co-Op. Hsg. Soc. Ltd.", Sahar Road, Koldongri, Village - Vile Parle, Andheri (East), Taluka - Andheri , Mumbai, 400 069, State - Maharashtra, India. Contact Person: Mr. Suresh Shriram Yadav (Owner) Contact No. 7506199559
6	Location, Street, ward no	Sahar Road, Koldongri Village - Vile Parle, Andheri (East)
7	Survey / Plot No. of land	CTS No - 38, 38/1 to 3, 40, 40/1 to 129 of Village - Vile Parle
8	Is the property situated in residential/ commercial/ mixed area/ Residential area?	Residential Area
9	Classification of locality-high class/ middle class/poor class	Middle Class
10	Proximity to civic amenities like schools, Hospitals, Units, market, cinemas etc.	All the amenities are available in the vicinity
11	Means and proximity to surface communication by which the locality is served	Served by Buses, Taxies, Auto and Private Cars
	LAND	
12	Area of Unit supported by documentary proof. Shape, dimension and physical features	Carpet Area in Sq. Ft. = 256.02 (Area as per Site measurement) Carpet Area in Sq. Ft. = 225.00 (Area As Per Agreement for sale) Built Up Area in Sq. Ft. = 270.00 (Carpet Area + 20%)
13	Roads, Streets or lanes on which the land is abutting	Village - Vile Parle, Andheri (East)Taluka - Andheri , Pin - 400 069



An ISO 9001: 2015 Certified Company

14	If freehold or leasehold land	Free Hold.				
15	If leasehold, the name of Lessor/lessee, nature of lease, date of commencement and termination of lease and terms of renewal of lease. (i) Initial Premium (ii) Ground Rent payable per annum (iii) Unearned increased payable to the Lessor in the event of sale or transfer	N.A.				
16	Is there any restriction covenant in regard to use of land? If so, attach a copy of the covenant.	As per documents				
17	Are there any agreements of easements? If so, attach a copy of the covenant	Information not available				
18	Does the land fall in an area included in any Town Planning Scheme or any Development Plan of Government or any statutory body? If so, give Particulars.	Information not available				
19	Has any contribution been made towards development or is any demand for such contribution still outstanding?	Information not available				
20	Has the whole or part of the land been notified for acquisition by government or any statutory body? Give date of the notification.	No				
	Attach a dimensioned site plan	N.A.				
	IMPROVEMENTS					
22	Attach plans and elevations of all structures standing on the land and a lay-out plan.	Information not available				
23	Furnish technical details of the building on a separate sheet (The Annexure to this form may be used)	Attached				
24	Is the building owner occupied/ tenanted/ both?	Tenant Occupied - Mr. Ganesh Choudhary				
	If the property owner occupied, specify portion and extent of area under owner-occupation	Fully Tenant Occupied				
25	What is the Floor Space Index permissible and Percentage actually utilized?	Floor Space Index permissible - Information not available Percentage actually utilized – Details not available				
26	RENTS					
	(i) Names of tenants/ lessees/ licensees, etc	Tenant Occupied - Mr. Ganesh Choudhary				
	(ii) Portions in their occupation	Fully Tenant Occupied				
	(iii) Monthly or annual rent/compensation/license fee, etc. paid by each	12,900.00 (Expected rental income per month)				
	(iv) Gross amount received for the whole property	N.A.				



Since 1989



27	Are any of the occupants related to, or close to business associates of the owner?	Information not available
28	Is separate amount being recovered for the use of fixtures, like fans, geysers, refrigerators, cooking ranges, built-in wardrobes, etc. or for services charges? If so, give details	N. A.
29	Give details of the water and electricity charges, If any, to be borne by the owner	N. A.
30	Has the tenant to bear the whole or part of the cost repairs and maintenance? Give particulars	N. A.
31	If a lift is installed, who is to bear the cost of maintenance and operation- owner or tenant?	N. A.
32	If a pump is installed, who is to bear the cost of maintenance and operation- owner or tenant?	N. A.
33	Who has to bear the cost of electricity charges for lighting of common space like entrance hall, stairs, passage, compound, etc. owner or tenant?	N. A.
34	What is the amount of property tax? Who is to bear it? Give details with documentary proof	Information not available
35	Is the building insured? If so, give the policy no., amount for which it is insured and the annual premium	Information not available
36	Is any dispute between landlord and tenant regarding rent pending in a court of rent?	N. A.
37	Has any standard rent been fixed for the premises under any law relating to the control of rent?	N. A.
26	SALES	
37	Give instances of sales of immovable property in the locality on a separate sheet, indicating the Name and address of the property, registration No., sale price and area of land sold.	As per sub registrar of assurance records
38	Land rate adopted in this valuation	N. A. as the property under consideration is a Residential in a building. The rate is considered as composite rate.
39	If sale instances are not available or not relied up on, the basis of arriving at the land rate	N. A.
40	COST OF CONSTRUCTION	
41	Year of commencement of construction and year of completion	Year of Completion – 2010 (As per agreement)
42	What was the method of construction, by contract/By employing Labour directly/ both?	N. A.
43	For items of work done on contract, produce copies of agreements	N. A.
	•	•



Vastukala Consultants (I) Pvt. Ltd.



44	For items of work done by engaging Labour directly, give basic rates of materials and Labour supported by documentary proof.	N. A.
	Remark:	

PART II- VALUATION

GENERAL:

Under the instruction of Cosmos Bank, Dadar Branch Branch to assess Fair Market Value as on 12.02.2025 for Residential Flat No. 506, 5th Floor, Building No 1, **"Shri Tirupati Balaji SRA Co-Op. Hsg. Soc. Ltd."**, Sahar Road, Koldongri, Village - Vile Parle, Andheri (East), Taluka - Andheri , Mumbai, 400 069, State - Maharashtra, India belongs to **Mr. Suresh Shriram Yadav**.

We are in receipt of the following documents:

1)	Copy of Agreement for sale Document No.918/2025 Dated 20.01.2025 between Mrs. Roshani Rajendra Manjrekar(The Vendor) And Mr. Suresh Shriram Yadav(The Purchaser).
2)	Copy of Approved Building Plan No.SRA/ENG/1283/KE/STGL/AP Dated 29.05.2012 issued by Slum Rehabiliation Authority (SRA).
3)	Copy of Full Occupation Certificate No.SRA/ENG/1283/KE/STGL/AP Dated 29.05.2012 issued by Slum Rehabiliation Authority (SRA).

Location

The said building is located at Village - Vile Parle, Andheri (East), Taluka - Andheri , 400 069. The property falls in Residential Zone. It is at a traveling distance 900 Mtr. from Andheri Railway Station.

Building

The building under reference is having Ground + 7 Upper Floors. It is a R.C.C. Framed Structure with 9" thick external walls and 6" Thk. Brick Masonery walls. The external condition of building is Good. The building is used for Residential purpose. 5th Floor is having 11 Residential Flat. The building is having 1 lift.

Residential Flat:

The Residential Flat under reference is situated on the 5th Floor The composition of Residential Flat is Living Room + Kitchen + Passage + Bathroom + WC. This Residential Flat is Vitrified Tile Flooring, Teak Wood Door frame with Solid flush door, Alluminum sliding windows with M. S. Grills, Concealed plumbing with C.P. fittings. Electrical wiring with concealed etc.

Valuation as on 12th February 2025

The Carpet Area of the Residential Flat	:	225.00 Sq. Ft.
---	---	----------------

Deduct Depreciation:

Year of Construction of the building	:	2010 (As per agreement)
Expected total life of building	:	60 Years



CONSULTANT STANDARD CONSUL

Age of the building as on 2024	:	15 Years		
Cost of Construction		270.00 Sq. Ft. X ₹ 2,800.00 = ₹ 7,56,000.00		
Depreciation {(100 - 10) X (15 / 60)}	:	22.50%		
Amount of depreciation	:	₹ 1,70,100.00		
Guideline rate obtained from the Stamp Duty Ready Reckoner for new property		₹ 1,86,480/- per Sq. M. i.e. ₹ 17,325/- per Sq. Ft.		
Guideline rate (after depreciate)	:	₹ 1,75,005/- per Sq. M. i.e. ₹ 16,259/- per Sq. Ft.		
Value of property	:	225.00 Sq. Ft. X ₹ 27,500 = ₹61,87,500		
Total Value of property as on 12th February 2025		₹61,87,500.00		

(Area of property x market rate of developed land & Residential premises as on 2025 - 2026 published in The Indian Valuer's Directory and Reference Book for purpose of valuation. – Depreciation)

Fair value of the property as on 12th February 2025		₹ 61,87,500.00 - ₹ 1,70,100.00 = ₹ 60,17,400.00
Total Value of the property	:	₹ 60,17,400.00
The realizable value of the property	:	₹54,15,660.00
Distress value of the property	À	₹48,13,920.00
Insurable value of the property (270.00 X 2,800.00)	:,	₹7,56,000.00
Guideline value of the property (270.00 X 16259.00)	X	₹43,89,930.00

Taking into consideration above said facts, we can evaluate the value of Valuation Report of Residential Flat No. 506, 5th Floor, Building No 1, **"Shri Tirupati Balaji SRA Co-Op. Hsg. Soc. Ltd."**, Sahar Road, Koldongri, Village - Vile Parle, Andheri (East), Taluka - Andheri , Mumbai, 400 069, State - Maharashtra, India for this particular purpose at ₹ 60,17,400.00 (Rupees Sixty Lakhs Seventeen Thousands Four Hundred Only) as on 12th February 2025

NOTES

- I, Manoj Chalikwar with my experience and ability to judgment I am of the considered opinion that the fair market value of the property as on 12th February 2025 is ₹ 60,17,400.00 (Rupees Sixty Lakhs Seventeen Thousands Four Hundred Only) Value varies with time and purpose and hence this value should not be referred for any purpose other than mentioned in this report.
- 2. This valuation is done on the basis of information, which the valuer has obtained by information provided by the client about the premises and location of the surrounding area and also prevailing rates in the surrounding area, and further subject to document as mentioned in valuation report.
- 3. This valuer should not be held responsible for authentication of documents, clear title and other such related matters. For that purpose Latest Legal Opinion should be sought.



Valuers & Appraisers
Architect & Service Servi

PART III- VALUATION

I, hereby declare that

- a. The information furnished in part I is true and correct to the best of my knowledge and belief;
- b. I have no direct or indirect interest in the property valued:

ANNEXURE TO FORM 0-1

Technical details

Main Building

1	No. of floors and height of each floor	1.	Ground + 7 Upper Floors				
		+	(1 IVI)				
2	Plinth area floor wise as per IS 3361-1966		N.A. as the said property is a Residential Flat Situated or Floor				
3	Year of construction	:	2010 (As per agreement)				
4	Estimated future life	:	45 Years Subject to proper, preventive periodic maintenanc & structural repairs				
5	Type of construction- load bearing walls/RCC frame/ steel frame		R.C.C. Framed Structure				
6	Type of foundations	V	R.C.C. Foundation				
7	Walls		All external walls are 9" thick and partition walls are 6" The Brick Masonery.				
8	Partitions	-	6" Thk. Brick Masonery.				
9	Doors and Windows		Teak Wood Door frame with Solid flush door, Alluminum sliding windows with M. S. Grills, .				
10	Flooring	:	Vitrified Tile Flooring.				
11	Finishing	:	Cement Plastering + POP Finish.				
12	Roofing and terracing		R. C. C. Slab.				
13	Special architectural or decorative features, if any		No				
14	(i) Internal wiring – surface or conduit		Concealed plumbing with C.P. fittings. Electrical wiring with				
	(ii) Class of fittings: Superior/Ordinary/ Poor.		concealed				





Technical details

Main Building

15	Sanitary installations		:	As per Requirement		
	(i)	No. of water closets				
	(ii)	No. of lavatory basins				
	(iii)	No. of urinals				
	(iv)	No. of sink				
16	Class of f white/ordi	ittings: Superior colored / superior inary.	:	Ordinary		
17	Compound wall Height and length Type of construction		:	6'.0" High, R.C.C. column with B. B. masonry wall		
18	No. of lifts	s and capacity	:	1Lift (TM)		
19	Underground sump – capacity and type of construction		:	RCC Tank		
20	Over-head Location, Type of co		:	RCC Tank on Terrace		
21	Pumps- n	o. and their horse power	:	May be provided as per requirement		
22		d paving within the compound ate area and type of paving	į	Chequred tiles in open spaces, etc.		
23	•	disposal – whereas connected to public septic tanks provided, no. and capacity	:	Connected to Municipal Sewerage System		





Actual Site Photographs











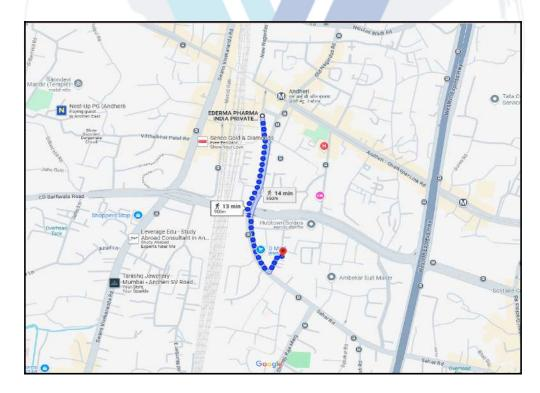




Route Map of the property



Note: Red Place mark shows the exact location of the property



Longitude Latitude: 19°6'48.4"N 72°50'55.7"E

Note: The Blue line shows the route to site distance from nearest Railway Station (Andheri - 900 Mtr.).



Valuers & Appraisers

Walters & Appraisers

Chartered Engineers (1)

Lander's Engineer

WH2010 PVLD

Ready Reckoner Rate



Stamp Duty Ready Reckoner Market Value Rate for Flat	177600			
Increase by 5% on Flat Located on 5 th Floor	8880		TM	
Stamp Duty Ready Reckoner Market Value Rate (After Increase/Decrease) (A)	1,86,480.00	Sq. Mtr.	17,325.00	Sq. Ft.
Stamp Duty Ready Reckoner Market value Rate for Land (B)	109980			
The difference between land rate and building rate(A-B=C)	76,500.00			
Percentage after Depreciation as per table(D)	15%			
Rate to be adopted after considering depreciation [B + (C X D)]	1,75,005.00	Sq. Mtr.	16,259.00	Sq. Ft.

Multi-Storied building with Lift

For residential premises / commercial unit / office on above floor in multistoried building, the rate mentioned in the ready reckoner will be increased as under:

	Location of Flat / Commercial Unit in the building	Rate	
a)	On Ground to 4 Floors	No increase for all floors from ground to 4 floors	
b)	5 Floors to 10 Floors	Increase by 5% on units located between 5 to 10 floors	
c)	11 Floors to 20 Floors	Increase by 10% on units located between 11 to 20 floors	
d)	21 Floors to 30 Floors	Increase by 15% on units located between 21 to 30 floors	
e)	31 Floors and above	Increase by 20% on units located on 31 and above floors	

Depreciation Percentage Table

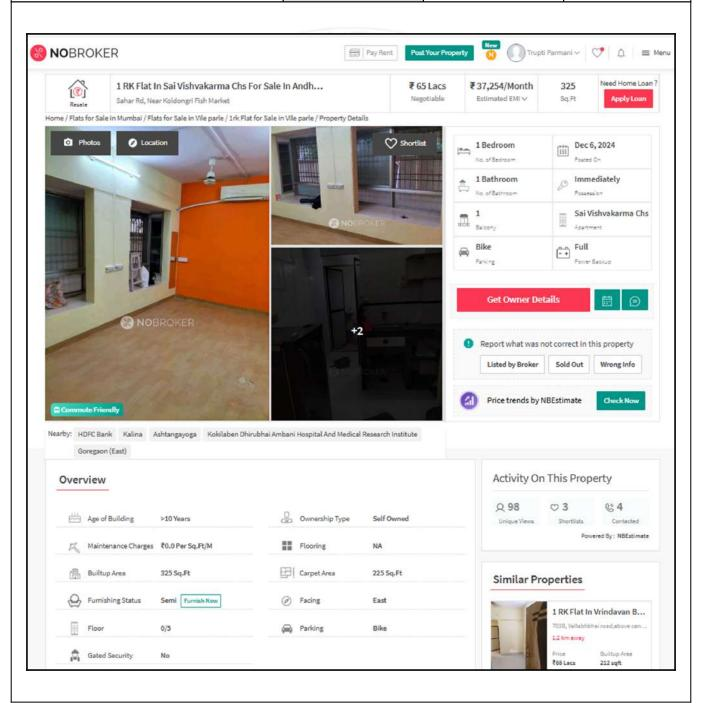
Completed Age of Building in Years	Value in percent after depreciation		
	R.C.C Structure / other Pukka Structure	Cessed Building, Half or Semi-Pukka Structure & Kaccha Structure.	
0 to 2 Years	100%	100%	
Above 2 & up to 5 Years	95%	95%	
Above 5 Years		After initial 5 year for every year 1.5% depreciation is to be considered. However maximum deduction available as per this shall be 85% of Market Value rate	





Price Indicators

Property	Flat		
Source	Nobroker.com		
Floor	-		
	Carpet	Built Up	Saleable
Area	225.00	270.00	-
Percentage	-	20%	-
Rate Per Sq. Ft.	₹28,889.00	₹24,074.00	-

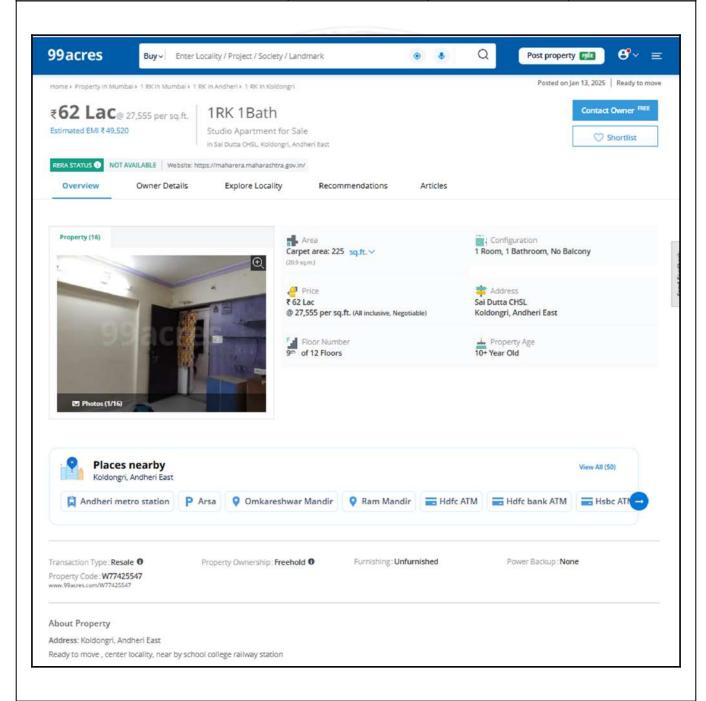






Price Indicators

Property	Flat		
Source	https://www.99acres.com/		
Floor	-		
	Carpet	Built Up	Saleable
Area	225.00	270.00	-
Percentage	-	20%	-
Rate Per Sq. Ft.	₹27,556.00	₹22,963.00	-







Sale Instances

Property	Flat		
Source	Index no.2		
Floor	-		
	Carpet	Built Up	Saleable
Area	225.00	270.00	-
Percentage	-	20%	-
Rate Per Sq. Ft.	₹26,667.00	₹22,222.00	-

5175514 27-03-2024

Note:-Generated Through eSearch Module,For original report please contact concern SRO office. सूची क्र.2

दुय्यम निबंधक : सह दु.नि. अंधेरी 7 दस्त क्रमांक : 5175/2024

नोदंणी : Regn:63m

गावाचे नाव: विलेपार्ले

(1)विलेखाचा प्रकार	करारनामा
(2)मोबदला	6000000
(3) बाजारभाव(भाडेपटटयाच्या बाबतितपटटाकार आकारणी देतो की पटटेदार ते नमुद करावे)	4678783.2
(4) भू.मापन,पोटहिस्सा व घरक्रमांक(असत्यास)	1) पालिकेचे नाव:Mumbai Ma.na.pa. इतर वर्णन :, इतर माहिती: सदनिका नं.ए -605,6 वा मजला,बिल्डिंग नं.4,श्री तिरुपती बालाजी एस आर ए को -ऑप.हौ.सो.ली,सहार रोड,कोलडोंगरी,विजय नगर हॉल जवळ,अंधेरी पूर्व,मुंबई - 400069,सदनिकेचे क्षेत्र 225 चौरस फुट कार्पेट((C.T.S. Number : 38,40 ;))
(5) क्षेत्रफळ	25.09 चौ.मीटर
(6)आकारणी किंवा जुडी देण्यात असेल तेव्हा.	
(7) दस्तऐवज करुन देणा-या/लिहून ठेवणा-या पक्षकाराचे नाव किंवा दिवाणी न्यायालयाचा हुकुमनामा किंवा आदेश असल्यास,प्रतिवादिचे नाव व पत्ता.	1): नाव:-नटवरलाल पुंजालाल सापरिया वय:-74 पत्ता:-प्लॉट नं: ए -605,बिल्डिंग नं.4, माळा नं: 6 वा मजला, इमारतीचे नाव: श्री तिरुपती बालाजी एस आर ए को -ऑप.ही.सो.ली , ब्लॉक नं: अंधेरी पूर्व, मुंबई , रोड नं: सहार रोड,कोलडोंगरी,विजय नगर हॉल जवळ , महाराष्ट्र, मुम्बई. पिन कोड:-400069 पॅन नं:-GLRPS2011D
(8)दस्तऐवज करुन घेणा-या पक्षकाराचे व किंवा दिवाणी न्यायालयाचा हुकुमनामा किंवा आदेश असल्यास,प्रतिवादिचे नाव व पत्ता	1): नाव:-स्रेहल प्रकाश जोईल वय:-34; पत्ता:-प्लॉट नं: बी/508, माळा नं: -, इमारतीचे नाव: वैशाली को -ऑप.हौ.सो.ली , ब्लॉक नं: बोरीवली पश्चिम,मुंबई , रोड नं: देविदास लेन,साईनाथ नगर,एक्सर, महाराष्ट्र, मुम्बई. पिन कोड:-400103 पॅन नं:-ATQPB9663H 2): नाव:-प्रकाश सुरेश जोईल वय:-36; पत्ता:-प्लॉट नं: बी/508, माळा नं: -, इमारतीचे नाव: वैशाली को -ऑप.हौ.सो.ली, ब्लॉक नं: बोरीवली पश्चिम,मुंबई, रोड नं: देविदास लेन,साईनाथ नगर,एक्सर, महाराष्ट्र, मुम्बई. पिन कोड:-400103 पॅन नं:-AISPJ9219J
(९) दस्तऐवज करुन दिल्याचा दिनांक	22/03/2024
(10)दस्त नोंदणी केल्याचा दिनांक	22/03/2024
(11)अनुक्रमांक,खंड व पृष्ठ	5175/2024
(12)बाजारभावाप्रमाणे मुद्रांक शुल्क	360000
(13)बाजारभावाप्रमाणे नोंदणी शुल्क	30000
(14)शेरा	
मुल्यांकनासाठी विचारात घेतलेला तपशील:-:	
मुद्रांक शुल्क आकारताना निवडलेला अनुच्छेद :- :	(i) within the limits of any Municipal Corporation or any Cantonment area annexed to it.





Sale Instances

Property	Flat		
Source	Index no.2		
Floor	-		
	Carpet	Built Up	Saleable
Area	225.00	270.00	-
Percentage	-	20%	-
Rate Per Sq. Ft.	₹26,889.00	₹22,407.00	-

1640322 08-02-2024 Note:-Generated Through eSearch Module,For original report please contact concern SRO office.

सूची क्र.2 दुय्यम निबंधक : सह दु.नि. अंधेरी 1 दस्त क्रमांक : 1640/2024

> नोदंणी : Regn:63m

गावाचे नाव: विलेपार्ले

(1)विलेखाचा प्रकार	करारनामा
(2)मोबदला	6050000
(3) बाजारभाव(भाडेपटटयाच्या बाबतितपटटाकार आकारणी देतो की पटटेदार ते नमुद करावे)	5686447.78
(4) भू.मापन,पोटहिस्सा व घरक्रमांक(असत्यास)	1) पालिकचे नाव:मुंबई मनपाइतर वर्णन :, इतर माहिती: सदिनका नं. 702,बिल्डिंग नं. 03,7 वा मजला, श्री तिरूपती बालाजी(एसआरए)को. ऑप. हौ. सो. लि.,सहार रोड,कोलडोंगरी,अंधेरी पूर्व,मुंबई- 400069,सदिनकेचे एकूण क्षेत्रफळ 225 चौरस फुट कारपेट.31 मार्च 2021 चे शासन आदेश क्र. मुद्रांक-2021 / अनै. स.क्र. 12/व्य. क्र. 107 /म-1(धोरण)व दि. 26 मे 2023(असाधरण क्र 208)अन्वये सुधारीत धोरण या नुसार दस्तऐवजास महिला खरेदीदारास 1% मुद्रांक शुल्काची सवलत देण्यात आली आहे.((C.T.S. Number : 38, 38/1 to 3, 40/1 to 64, 73 to 129;))
(5) क्षेत्रफळ	25.09 चौ.मीटर
(6)आकारणी किंवा जुडी देण्यात असेल तेव्हा.	
(7) दस्तऐवज करुन देणा-या/लिहून ठेवणा-या पक्षकाराचे नाव किंवा दिवाणी न्यायालयाचा हुकुमनामा किंवा आदेश असत्यास,प्रतिवादिचे नाव व पत्ता.	1): नाव:-रोशन राजाराम पाटील वय:-35 पत्ता:-प्लॉट नं: 702, बिल्डिंग नं. 03, माळा नं: -, इमारतीचे नाव: श्री तिरूपती बालाजी (एसआरए) को. ऑप. हौ. सो. लि., ब्लॉक नं: कोलडोंगरी, अंधेरी पूर्व, मुंबई, रोड नं: सहार रोड, महाराष्ट्र, मुम्बई. पिन कोड:-400069 पॅन नं:-BCXPP0706Q
(8)द्रस्तऐवज करुन घेणा-या पक्षकाराचे व किंवा दिवाणी न्यायालयाचा हुकुमनामा किंवा आदेश असत्यास,प्रतिवादिचे नाव व पत्ता	1): नाव:-अॅडवोकेट जागृती दिगंबर दिपाली गावकर वय:-37; पत्ता:-प्लॉट नं: सदनिका नं. 902, माळा नं: -, इमारतीचे नाव: घनश्याम पॅराडाईस को. ऑप. हौ. सो. लि., ब्लॉक नं: सरस्वती बाग, नटवर नगर, जोगेश्वरी पूर्व, मुंबई , रोड नं: हिंदू फ्रेंड सोसायटी रोड , महाराष्ट्र, MUMBAI. पिन कोड:-400060 पॅन नं:-BIYPG0728G
(९) दस्तऐवज करुन दित्याचा दिनांक	31/01/2024
(10)दस्त नोंदणी केल्याचा दिनांक	07/02/2024
(11)अनुक्रमांक,खंड व पृष्ठ	1640/2024
(12)बाजारभावाप्रमाणे मुद्रांक शुल्क	302500
(13)बाजारभावाप्रमाणे नोंदणी शुल्क	30000
(14)शेरा	
मुल्यांकनासाठी विचारात घेतलेला तपशील:-:	
मुद्रांक शुल्क आकारताना निवडलेला अनुच्छेद :- :	(i) within the limits of any Municipal Corporation or any Cantonment area annexed to it.



Since 1989





DEFINITION OF VALUE FOR THIS SPECIFIC PURPOSE

This exercise is to assess Fair Market Value of the property under reference as on 12th February 2025

The term Value is defined as:

"The most probable price, as of a specified date, in cash, terms equivalent to cash, or in other precisely revealed terms for which the specified property rights would sell after reasonable exposure in a competitive market under all conditions requisite to a fair sale, with the buyer and seller each acting prudently knowledgeably and for self interest assuming that neither is under undue duress".

Fundamental assumptions and conditions presumed in this definition are:

- 1. Buyer and seller are motivated by self-interest.
- 2. Buyer and seller are well informed and are acting prudently.
- 3. The property is exposed for a reasonable time on the open market.
- 4. Payment is made in cash or equivalent or in specified financing terms.

UNDER LYING ASSUMPTIONS

- 1. We assume no responsibility for matters of legal nature affecting the property appraised or the title thereto, nor do we render our opinion as to the title, which is assumed to be good and marketable.
- 2. The property is valued as though under responsible ownership.
- 3. It is assumed that there are no hidden or unapparent conditions of the subsoil or structure that would render it more or less valuable. No responsibility is assumed for such conditions or for engineering that might be required to discover such factors.
- 4. There is no direct/ indirect interest in the property valued.
- 5. The rates for valuation of the property are in accordance with the Govt. approved rates and prevailing market rates.





DECLARATION OF PROFESSIONAL FEES CHARGED

We hereby declare that, our professional fees are not contingent upon the valuation findings. However, if the statute AND/OR clients demands that, the fees should be charged on the percentage of assessed value then, with the full knowledge of the AND/OR end user, it is being charged accordingly.

VALUATION OF THE PROPERTY PREMISES

Considering various parameters recorded herein above, existing economic scenario, and the information that is available with reference to the development of neighborhood and method selected for valuation, we are of the opinion that, the property premises can be assessed and valued for banking purpose as on day for ₹ 60,17,400.00 (Rupees Sixty Lakhs Seventeen Thousands Four Hundred Only).

For VASTUKALA CONSULTANTS (I) PVT. LTD.

Director Auth. Sign.

Manoj Chalikwar

Govt. Reg. Valuer Chartered Engineer (India)

Reg. No. IBBI/RV/07/2018/10366

Cosmos Bank Empanelment No.: HO/Credit/87/2022-23



