

# Vastukala Consultants (I) Pvt. Ltd.

# Valuation Report of the Immovable Property



## Details of the property under consideration:

Name of Owner: Mr. Vikas Suresh Khanvilkar

Residential Flat No. 605, 6th Floor, "Sonal Paradise / Sonal Siddhi Co-Op. Hsg. Soc. Ltd.", Samarth Nagar, Anand Nagar, Village - Majas, Jogeshwari (East), Taluka - Andheri, District - Mumbai Suburban, PIN - 400 060, State - Maharashtra, Country - India.

Latitude Longitude: 19°8'22.0"N 72°51'35.0"E

## **Intended User:**

## **Cosmos Bank** Ghatkopar (West) Branch

S. No. 73, Plot No. 958, P.T. 4, Mira Sagar Building, Nauroji Lane, Ghatkopar (West), Mumbai - 400 086, State - Maharashtra, Country - India.



#### Our Pan India Presence at:

Nanded Mumbai

💡 Aurangabad 💡 Pune

Thane

Ahmedabad Opelhi NCR

Nashik Rajkot 

💡 Raipur Jaipur

#### Regd. Office

B1-001, U/B Floor, BOOMERANG, Chandivali Farm Road, Powai, Andheri East, Mumbai: 400072, (M.S), India

+91 2247495919

🔀 mumbai@vastukala.co.in www.vastukala.co.in



# Vastukala Consultants (I) Pvt. Ltd.

Page 2 of 19

Vastu/Mumbai/11/2024/012562/2309276 30/17-361-PRBS Date: 29.11.2024

## **VALUATION OPINION REPORT**

This is to certify that the property bearing Residential Flat No. 605, 6th Floor, "Sonal Paradise / Sonal Siddhi Co-Op. Hsg. Soc. Ltd. ", Samarth Nagar, Anand Nagar, Village - Majas, Jogeshwari (East), Taluka - Andheri, District -Mumbai Suburban, PIN - 400 060, State - Maharashtra, Country - India belongs to Mr. Vikas Suresh Khanvilkar.

Boundaries of the property

North : Jogeshwari Vikhroli Link Road

Internal Road South

East Raj Tower

West Internal Road

Considering various parameters recorded, existing economic scenario, and the information that is available with reference to the development of neighbourhood and method selected for valuation, we are of the opinion that, the property premises can be assessed for this particular purpose at ₹ 81,93,564.00 (Rupees Eighty One Lakhs Ninety Three Thousands Five Hundred And Sixty Four Only).

The valuation of the property is based on the documents produced by the concern. Legal aspects have not been taken into considerations while preparing this report.

Hence certified

For VASTUKALA CONSULTANTS (I) PVT. LTD.

Director Auth. Sign.



#### Manoj Chalikwar

Govt. Reg. Valuer Chartered Engineer (India) Reg. No. IBBI/RV/07/2018/10366

Cosmos Bank Empanelment No.: HO/Credit/87/2022-23

Encl.: Valuation report



#### Our Pan India Presence at:

Nanded Mumbai

💡 Aurangabad 🛛 🦓 Pune

Thane Nashik Ahmedabad Opelhi NCR 💡 Rajkot

💡 Raipur 💡 Jaipur

#### Regd. Office

B1-001, U/B Floor, BOOMERANG, Chandivali Farm Road, Powai, Andheri East, Mumbai: 400072, (M.S), India

+91 2247495919

mumbai@vastukala.co.in www.vastukala.co.in

Residential Flat No. 605, 6<sup>th</sup> Floor, **"Sonal Paradise / Sonal Siddhi Co-Op. Hsg. Soc. Ltd."**, Samarth Nagar, Anand Nagar, Village - Majas, Jogeshwari (East), Taluka - Andheri, District - Mumbai Suburban, PIN - 400 060, State - Maharashtra, Country -

India Form 0-1

(See Rule 8 D)

REPORT OF VALUATION OF IMMOVABLE PROPERTY (OTHER THAN AGRICULTURAL LANDS, PLANTATIONS, FORESTS, MINES AND QUARRIES)

## **GENERAL**:

1	Purpose for which the valuation is made	To assess Fair Market Value as on 29.11.2024 for Housing Loan Purpose.
1	Date of inspection	28.11.2024
3	Name of the owner / owners	Mr. Vikas Suresh Khanvilkar
4	If the property is under joint ownership / co-ownership, share of each such owner. Are the shares undivided?	Sole Ownership
5	Brief description of the property	Address: Residential Flat No. 605, 6 <sup>th</sup> Floor, "Sonal Paradise / Sonal Siddhi Co-Op. Hsg. Soc. Ltd. ", Samarth Nagar, Anand Nagar, Village - Majas, Jogeshwari (East), Taluka - Andheri, District - Mumbai Suburban, PIN - 400 060, State - Maharashtra, Country - India.  Contact Person: Mr. Sanket Pagare (Tenant) Contact No. 9004197787
6	Location, Street, ward no	Samarth Nagar Village - Majas, Jogeshwari (East) District - Mumbai Suburban
7	Survey / Plot No. of land	CTS No - 365, 365/1 to 365/18 of Village - Majas
8	Is the property situated in residential/ commercial/ mixed area/ Residential area?	Residential Area
9	Classification of locality-high class/ middle class/poor class	Middle Class
10	Proximity to civic amenities like schools, Hospitals, Units, market, cinemas etc.	All the amenities are available in the vicinity
11	Means and proximity to surface communication by which the locality is served	Served by Buses, Taxies, Auto and Private Cars
	LAND	
12	Area of Unit supported by documentary proof. Shape, dimension and physical features	Carpet Area in Sq. Ft. = 374.12 (Area as per Site measurement) Built Up Area in Sq. Ft. = 474.00
		(Area As Per Article of Agreement)





13	Roads, Streets or lanes on which the land is abutting	Village - Majas, Jogeshwari (East)Taluka - Andheri, District - Mumbai Suburban, Pin - PIN - 400 060
14	If freehold or leasehold land	Free Hold.
15	If leasehold, the name of Lessor/lessee, nature of lease, date of commencement and termination of lease and terms of renewal of lease.  (i) Initial Premium  (ii) Ground Rent payable per annum  (iii) Unearned increased payable to the Lessor in the event of sale or transfer	N.A.
16	Is there any restriction covenant in regard to use of land? If so, attach a copy of the covenant.	As per documents
17	Are there any agreements of easements? If so, attach a copy of the covenant	Information not available
18	Does the land fall in an area included in any Town Planning Scheme or any Development Plan of Government or any statutory body? If so, give Particulars.	Information not available
19	Has any contribution been made towards development or is any demand for such contribution still outstanding?	Information not available
20	Has the whole or part of the land been notified for acquisition by government or any statutory body? Give date of the notification.	No
	Attach a dimensioned site plan	N.A.
	IMPROVEMENTS	
22	Attach plans and elevations of all structures standing on the land and a lay-out plan.	Information not available
23	Furnish technical details of the building on a separate sheet (The Annexure to this form may be used)	Attached
24	Is the building owner occupied/ tenanted/ both?	Tenant Occupied - Mr. Sanket Pagare
	If the property owner occupied, specify portion and extent of area under owner-occupation	Fully Tenant Occupied
25	What is the Floor Space Index permissible and Percentage actually utilized?	Floor Space Index permissible - As per SRA norms Percentage actually utilized – Details not available
26	RENTS	
	(i) Names of tenants/ lessees/ licensees, etc	Tenant Occupied - Mr. Sanket Pagare
	(ii) Portions in their occupation	Fully Tenant Occupied
	(iii) Monthly or annual rent/compensation/license fee, etc. paid by each	23,000/- Present rental income per month



Since 1989





	(iv)	Gross amount received for the whole property	N.A.
27		of the occupants related to, or close to associates of the owner?	Information not available
28	fixtures ranges	rate amount being recovered for the use of , like fans, geysers, refrigerators, cooking , built-in wardrobes, etc. or for services s? If so, give details	N. A.
29		etails of the water and electricity charges, If any, orne by the owner	N. A.
30		e tenant to bear the whole or part of the cost and maintenance? Give particulars	N. A.
31		s installed, who is to bear the cost of nance and operation- owner or tenant?	N. A.
32		np is installed, who is to bear the cost of nance and operation- owner or tenant?	N. A.
33	lighting	as to bear the cost of electricity charges for of common space like entrance hall, stairs, e, compound, etc. owner or tenant?	N. A.
34		the amount of property tax? Who is to bear it? etails with documentary proof	Information not available
35		uilding insured? If so, give the policy no., for which it is insured and the annual premium	Information not available
36	-	dispute between landlord and tenant regarding nding in a court of rent?	N. A.
37		y standard rent been fixed for the premises any law relating to the control of rent?	N. A.
26	SALES		
37	locality address	stances of sales of immovable property in the on a separate sheet, indicating the Name and s of the property, registration No., sale price and land sold.	As per sub registrar of assurance records
38	Land ra	ate adopted in this valuation	N. A. as the property under consideration is a Residential in a building. The rate is considered as composite rate.
39		nstances are not available or not relied up on, is of arriving at the land rate	N. A.
40	COST	OF CONSTRUCTION	
41	Year of comple	commencement of construction and year of tion	Year of Completion – 2007 (Approx.)
42		ras the method of construction, by contract/By ing Labour directly/ both?	N. A.



CONSULTANTS

Valuers & Appraisers

Architects & Interior Designers

IT Gonsultants

Lander's Engineers

APRAILED OF TOTAL

43	For items of work done on contract, produce copies of agreements	N. A.
44	For items of work done by engaging Labour directly, give basic rates of materials and Labour supported by documentary proof.	N. A.
	Remark: At the time of site visit, building external renovation work	is in progress.

#### PART II- VALUATION

## **GENERAL**:

Under the instruction of Cosmos Bank, Ghatkopar (West) Branch Branch to assess Fair Market Value as on 29.11.2024 for Residential Flat No. 605, 6th Floor, "Sonal Paradise / Sonal Siddhi Co-Op. Hsg. Soc. Ltd. ", Samarth Nagar, Anand Nagar, Village - Majas, Jogeshwari (East), Taluka - Andheri, District - Mumbai Suburban, PIN - 400 060, State - Maharashtra, Country -India belongs to Mr. Vikas Suresh Khanvilkar.

## We are in receipt of the following documents:

1)	Copy of Article of Agreement Dated 14.01.2006 between M/s. Sonal Contractors Pvt. Ltd. (The Developers) And Mr. Vikas Suresh Khanvilkar (The Purchaser).
2)	Copy of Commencement Certificate No.SRA / ENG / 1525 / KE / PL / AP Dated 25.10.2005 issued by Slum Rehabiliation Authority (SRA).

#### Location

The said building is located at Village - Majas, Jogeshwari (East), Taluka - Andheri, District - Mumbai Suburban, PIN - 400 060. The property falls in Residential Zone. It is at a traveling distance 1.00 Km. from Jogeshwari Metro Station.

#### Building

The building under reference is having 1 basement + Ground + 6 Upper Floors. It is a R.C.C. Framed Structure with 9" thick external walls and 6" Thk. Brick Masonery walls. The external condition of building is Normal. The building is used for Residential purpose. 6th Floor is having 5 Residential Flat. The building is having 1 lift.

## **Residential Flat:**

The Residential Flat under reference is situated on the 6th Floor The composition of Residential Flat is 1 Bedroom + Living Room + Kitchen + 2 Toilet. This Residential Flat is Vitrified Tile Flooring, Teak Wood Door frame with Solid flush door, Aluminium Sliding Windows with window grills, Concealed plumbing with C.P. fittings. Electrical wiring with concealed etc.

## Valuation as on 29th November 2024

The Built Up Area of the Residential Flat	:	474.00 Sq. Ft.
---	---	----------------

#### **Deduct Depreciation:**

|--|



Since 1989





Expected total life of building	:	60 Years
Age of the building as on 2024	:	17 Years
Cost of Construction	:	474.00 Sq. Ft. X ₹ 2,800.00 = ₹ 13,27,200.00
Depreciation {(100 - 10) X (17 / 60)}	:	25.50%
Amount of depreciation	:	₹ 3,38,436.00
Guideline rate obtained from the Stamp Duty Ready Reckoner for new property	:	₹ 1,43,073/- per Sq. M. i.e. ₹ 13,292/- per Sq. Ft.
Guideline rate (after depreciate)	:	₹ 1,27,080/- per Sq. M. i.e. ₹ 11,806/- per Sq. Ft.
Value of property		474.00 Sq. Ft. X ₹ 18,000 = ₹85,32,000
Total Value of property as on 29th November 2024	:	₹85,32,000.00

(Area of property x market rate of developed land & Residential premises as on 2024 - 2025 published in The Indian Valuer's Directory and Reference Book for purpose of valuation. – Depreciation)

Fair value of the property as on 29th November 2024	:	₹ 85,32,000.00 - ₹ 3,38,436.00 = ₹ 81,93,564.00
Total Value of the property	:	₹ 81,93,564.00
The realizable value of the property	:	₹73,74,208.00
Distress value of the property	:,	₹65,54,851.00
Insurable value of the property (474.00 X 2,800.00)	X	₹13,27,200.00
Guideline value of the property (474.00 X 11806.00)	(:	₹57,01,746.00

Taking into consideration above said facts, we can evaluate the value of Valuation Report of Residential Flat No. 605, 6th Floor, "Sonal Paradise / Sonal Siddhi Co-Op. Hsg. Soc. Ltd. ", Samarth Nagar, Anand Nagar, Village - Majas, Jogeshwari (East), Taluka - Andheri, District - Mumbai Suburban, PIN - 400 060, State - Maharashtra, Country - India for this particular purpose at ₹ 81,93,564.00 (Rupees Eighty One Lakhs Ninety Three Thousands Five Hundred And Sixty Four Only) as on 29th November 2024

### **NOTES**

- 1. I, Manoj Chalikwar with my experience and ability to judgment I am of the considered opinion that the fair market value of the property as on 29th November 2024 is ₹ 81,93,564.00 (Rupees Eighty One Lakhs Ninety Three Thousands Five Hundred And Sixty Four Only) Value varies with time and purpose and hence this value should not be referred for any purpose other than mentioned in this report.
- 2. This valuation is done on the basis of information, which the valuer has obtained by information provided by the client about the premises and location of the surrounding area and also prevailing rates in the surrounding area, and further subject to document as mentioned in valuation report.
- 3. This valuer should not be held responsible for authentication of documents, clear title and other such related matters. For that purpose Latest Legal Opinion should be sought.



An ISO 9001: 2015 Certified Company

## **PART III- VALUATION**

## I, hereby declare that

- a. The information furnished in part I is true and correct to the best of my knowledge and belief;
- b. I have no direct or indirect interest in the property valued:

## **ANNEXURE TO FORM 0-1**

## **Technical details**

## **Main Building**

1	No. of flo	ors and height of each floor	:	1 basement + Ground + 6 Upper Floors			
2	Plinth are	ea floor wise as per IS 3361-1966	:	N.A. as the said property is a Residential Flat Situated on 6 <sup>th</sup> Floor			
3	Year of c	onstruction	:	2007 (Approx.)			
4	Estimated	d future life	:	43 Years Subject to proper, preventive periodic maintenance & structural repairs			
5	Type of c	onstruction- load bearing walls/RCC eel frame	:	R.C.C. Framed Structure			
6	Type of fo	oundations	V	R.C.C. Foundation			
7	Walls			All external walls are 9" thick and partition walls are 6" Thk. Brick Masonery.			
8	Partitions		:	6" Thk. Brick Masonery.			
9	Doors an	d Windows	:/	Teak Wood Door frame with Solid flush door, Aluminium Sliding Windows with window grills, .			
10	Flooring		:	Vitrified Tile Flooring.			
11	Finishing		:	Cement Plastering + POP Finish.			
12	Roofing a	and terracing		R. C. C. Slab.			
13	Special architectural or decorative features, if any		:	No			
14	(i)	Internal wiring – surface or conduit  Class of fittings: Superior/Ordinary/ Poor.	:	Concealed plumbing with C.P. fittings. Electrical wiring with concealed			





## **Technical details**

## **Main Building**

15	Sanitary installations		:	As per Requirement
	(i)	No. of water closets		
	(ii)	No. of lavatory basins		
	(iii)	No. of urinals		
	(iv)	No. of sink		
16	Class of f white/ordi	ittings: Superior colored / superior inary.	:	Ordinary
17	Compoun Height an Type of co		:	All external walls are 9" thick and partition walls are 6" thick.
18	No. of lifts and capacity		:	1Lift (TM)
19	Undergro constructi	und sump – capacity and type of ion	:	RCC Tank
20	Over-hea Location, Type of co		:	RCC Tank on Terrace
21	Pumps- n	o. and their horse power	:	May be provided as per requirement
22		d paving within the compound ate area and type of paving	į	Chequred tiles in open spaces, etc.
23	•	disposal – whereas connected to public septic tanks provided, no. and capacity	:	Connected to Municipal Sewerage System





# **Actual Site Photographs**















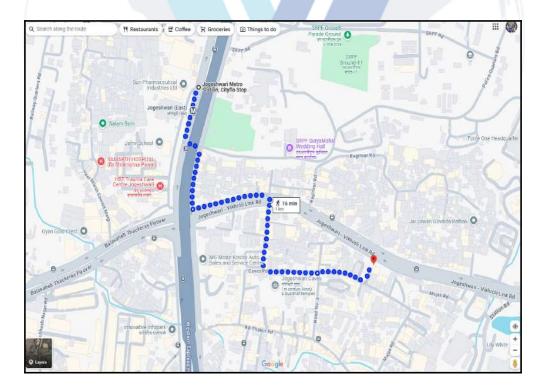




# **Route Map of the property**



Note: Red Place mark shows the exact location of the property



Longitude Latitude: 19°8'22.0"N 72°51'35.0"E

Note: The Blue line shows the route to site distance from nearest Metro Station (Jogeshwari - 1.00 Km.).



Valuers & Appraisers

Architects & 
Machiners (1)

Chartered Engineers (1)

Lender's Engineer

MH2010 PVCLTM

# **Ready Reckoner Rate**

	111111	nual State बाजारमूल्य						
<del>lome</del>					3	aluation G	uidelin	es   User Mar
Year 2024-202	Selected District	MumbaiSubU	rban			Language	English	h
	Select Village Search By	मजास ( अंधेरी •Survey No.	)	OLocation .				
	Enter Survey No	365			Search			
विभाग			खुली जमीन	निवासी सदनिका	ॉफ़ीस दुकाने	औद्योगिक	एकक (Rs./)	Attribute
ॉलनीचे पश्चिमेकडील दरि	वॉर्ड सीमा व गाव सीमा, इंणोत्तर 18.30 मि.रुंद वि मा व पश्चिमेस द्रुतगती मा	.यो. रस्ता, दक्षिणेस	63110	136260 1	56690 17032	0 136260	ची. मीटर	सि.टी.एस. नंबर

Stamp Duty Ready Reckoner Market Value Rate for Flat	136260			
Increase by 5% on Flat Located on 6 <sup>th</sup> Floor	6813			
Stamp Duty Ready Reckoner Market Value Rate (After Increase/Decrease) (A)	1,43,073.00	Sq. Mtr.	13,292.00	Sq. Ft.
Stamp Duty Ready Reckoner Market value Rate for Land (B)	63110			
The difference between land rate and building rate(A-B=C)	79,963.00			
Percentage after Depreciation as per table(D)	20%			
Rate to be adopted after considering depreciation [B + (C X D)]	1,27,080.00	Sq. Mtr.	11,806.00	Sq. Ft.

## **Multi-Storied building with Lift**

For residential premises / commercial unit / office on above floor in multistoried building, the rate mentioned in the ready reckoner will be increased as under:

Location of Flat / Commercial Unit in the	Poto
building	Rate



Since 1989





An ISO 9001: 2015 Certified Company

a)	On Ground to 4 Floors	No increase for all floors from ground to 4 floors	
b)	5 Floors to 10 Floors	Increase by 5% on units located between 5 to 10 floors	
c)	11 Floors to 20 Floors	Increase by 10% on units located between 11 to 20 floors	
d)	21 Floors to 30 Floors	Increase by 15% on units located between 21 to 30 floors	
e)	31 Floors and above	Increase by 20% on units located on 31 and above floors	

**Depreciation Percentage Table** 

Completed Age of Building in Years	Value in percent after depreciation		
	R.C.C Structure / other Pukka Structure	Cessed Building, Half or Semi-Pukka Structure & Kaccha Structure.	
0 to 2 Years	100%	100%	
Above 2 & up to 5 Years	95%	95%	
Above 5 Years		After initial 5 year for every year 1.5% depreciation is to be considered. However maximum deduction available as per this shall be 85% of Market Value rate	

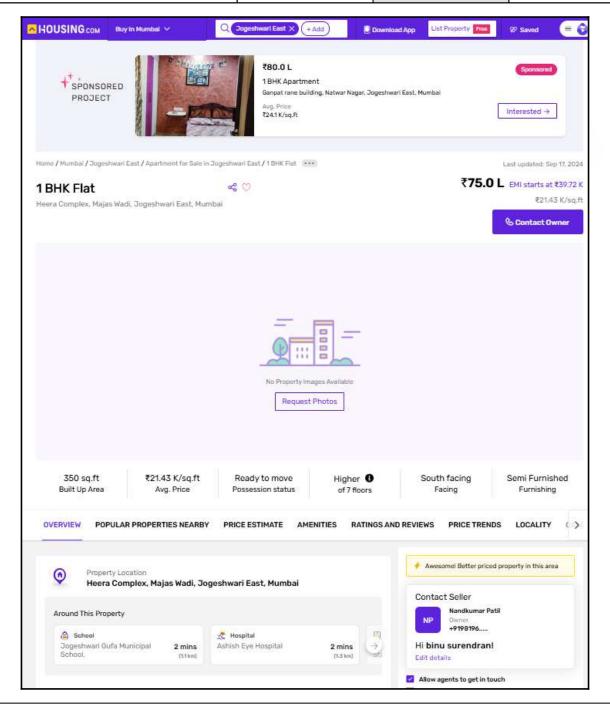






## **Price Indicators**

Property	Flat		
Source	https://www.99acres.com/		
Floor	-		
	Carpet	Built Up	Saleable
Area	291.67	350.00	420.00
Percentage	-	20%	20%
Rate Per Sq. Ft.	₹25,714.00	₹21,429.00	₹17,857.00

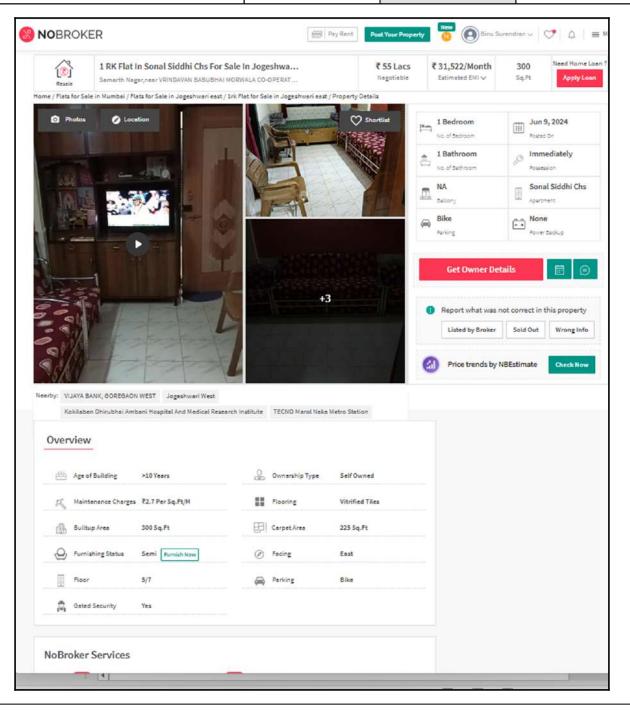






# **Price Indicators**

Property	Flat		
Source	Nobroker.com		
Floor	-		
	Carpet	Built Up	Saleable
Area	250.00	300.00	360.00
Percentage	-	20%	20%
Rate Per Sq. Ft.	₹22,000.00	₹18,333.00	₹15,278.00







# **Sale Instances**

Property	Flat		
Source	Index no.2		
Floor	-		
	Carpet	Built Up	Saleable
Area	329.17	395.00	474.00
Percentage	-	20%	20%
Rate Per Sq. Ft.	₹24,911.00	₹20,759.00	₹17,300.00

9589512

13-04-2024

Note:-Generated Through eSearch Module,For original report please contact

concern SRO office.

सूची क्र.2

दुय्यम निबंधक : सह दु.नि. अंधेरी 5

दस्त क्रमांक : 9589/2021

नोदंणी : Regn:63m

#### गावाचे नाव: मजास

(1)विलेखाचा प्रकार	करारनामा
(2)मोबदला	8200000
(3) बाजारभाव(भाडेपटटयाच्या बाबतितपटटाकार आकारणी देतो की पटटेदार ते नमुद करावे)	6472707.2
(4) भू-मापन,पोटहिस्सा व परक्रमांक(असल्यास)	1) पालिकेचे नाव:मुंबई मनपाइतर वर्णन :, इतर माहिती: गाव मौजे माजास,येथील सदिनका क्र ए/3,तळ मजला,क्षेत्र 395 चौ फूट म्हणजे क्षेत्र 36.71 चौ मी बिल्ट अप,जोगेश्वरी गुंफा दर्शन को -ऑप हौ सो लि,मजास वाडी,समर्थ नगर,जोगेश्वरी पूर्व( ( C.T.S. Number : 40, 41, 42 ; ) )
(5) क्षेत्रफळ	36.71 चौ.मीटर
(6)आकारणी किंवा जुडी देण्यात असेल तेव्हा	
-	1): नाव:-विलास शांताराम सावंत वय:-65 पत्ता:-प्लॉट नं: बी/24, माळा नं: तळ मजला , इमारतीचे नाव: गुंका दर्शन सोसायटी , ब्लॉक नं: समर्थ नगर, मजास वाठी , रोठ नं: जोगेश्वरी पूर्व , महाराष्ट्र, मुम्बई. पिन कोठ:-400060 पॅन नं:-AGZPS8688R
(8)दस्तऐवज करुन घेणा-या पक्षकाराचे व किंवा दिवाणी न्यायालयाचा हुकुमनामा किंवा आदेश असल्यास,प्रतिवादिचे नाव व पत्ता	1): नाव:-प्रकाश श्रीकृष्ण पावसकर वय:-48; पत्ता:-प्लॉट नं: 1/2, माळा नं: -, इमारतीचे नाव: कुरेशी चाळ , ब्लॉक नं: समर्थ नगर, मजास रोड , रोड नं: भटवाडी, जोगेश्वरी पूर्व , महाराष्ट्र, मुम्बई. पिन कोड:-400060 पॅन नं:-AGOPP6617J
(९) दस्तऐवज करुन दिल्याचा दिनांक	11/10/2021
(10)दस्त नोंदणी केल्याचा दिनांक	11/10/2021
(11)अनुक्रमांक,खंड व पृष्ठ	9589/2021
(12)बाजारभावाप्रमाणे मुद्रांक शुल्क	410000
(13)बाजारभावाप्रमाणे नोंदणी शुल्क	30000
(14)शेरा	
मुल्यांकनासाठी विचारात घेतलेला तपशील:-:	
- मुद्रांक गुल्क आकारताना निवडलेला अनुच्छेद :- :	(i) within the limits of any Municipal Corporation or any Cantonment area annexed to it.





# **Sale Instances**

Property	Flat		
Source	Index no.2		
Floor	-		
	Carpet	Built Up	Saleable
Area	225.06	270.07	324.08
Percentage	-	20%	20%
Rate Per Sq. Ft.	₹19,995.00	₹16,662.00	₹13,885.00

12390513

17-07-2024

Note:-Generated Through eSearch Module,For original report please contact concern SRO office. सूची क्र.2

दुय्यम निबंधक : सह दु.नि. अंधेरी 6 दस्त क्रमांक : 12390/2024

नोदंणी : Regn:83m

गावाचे नाव: मजास

(1)विलेखाचा प्रकार	करारनामा
(2)मोबदला	4500000
<ul><li>(3) बाजारभाव(भाठेपटटयाच्या बाबतितपटटाकार आकारणी देतो की पटटेदार ते नमुद करावे)</li></ul>	4157413
(4) भू-मापन,पोटहिस्सा व घरक्रमांक(असल्पास)	1) पालिकेचे नाव:मुंबई मनपाइतर वर्णन :सदिनका नं: 25, ए विंग, माळा नं: 2रा मजला,बिल्डिंग न. आर /04, इमारतीचे नाव: अंगारिका सी एच एस लिमिटेड,अजगावकर प्लॉट, ब्लॉक नं: जोगेश्वरी ईस्ट,मुंबई - 400060, रोड : वेस्टर्न एक्सप्रेस हाईवे,साई सिद्धी कॉम्प्लेक्स( ( C.T.S. Number : 50(PT), 51(PT), 52(PT) ; ) )
(5) क्षेत्रफळ	25.09 चौ.मीटर
(६)आकारणी किंवा जुडी देण्यात असेल तेव्हा.	
(7) दस्तऐवज करुन देणा-या/लिहून ठेवणा-या पक्षकाराचे नाव किंवा दिवाणी न्यायालयाचा हुकुमनामा किंवा आदेश असल्यास,प्रतिवादिचे नाव व पत्ता.	1): नाव:-देव नारायण पांडे वय:-86 पत्ता:-प्लॉट नं: -, माळा नं: -, इमारतीचे नाव: -, ब्लॉक नं: कंसापूर, प्रतापगढ, उत्तर प्रदेश , रोड नं: -, उत्तर प्रदेश, PRATAPGARH. पिन कोड:-230136 पॅन नं:-GCYPP3394C
(8)दस्तऐवज करुन घेणा-या पक्षकाराचे व किंवा दिवाणी न्यायालयाचा हुकुमनामा किंवा आदेश असल्यास,प्रतिवादिचे नाव व पत्ता	1): नाव:-संतोष दत्ताराम शिंदे वय:-39; पत्ता:-प्लॉट नं: रूम नं १ , माळा नं: तळ मजता , इमारतीचे नाव: नवनीत सी एच एस लि., ब्लॉक नं: बोरिवली वेस्ट, मुंबई , रोड नं: प्लॉट न. 164, गोराई खाडी, गोराई -२, महाराष्ट्र, MUMBAI. पिन्कोड:-400092 पॅन नं:-BNSPS3241P 2): नाव:-सान्वी संतोष शिंदे वय:-36; पत्ता:-प्लॉट नं: रूम नं 03 , माळा नं: -, इमारतीचे नाव: 33/ए , दूधगंगा बिल्डिंग, ब्लॉक नं: एस आर पी एफ कॅम्प., गोरेगाव ईस्ट, मुंबई, रोड नं: -, महाराष्ट्र, मुम्बई. पिन कोड:-400065 पॅन नं:-BJQPK8580F
(९) दस्तऐवज करुन दिल्याचा दिनांक	15/07/2024
(10)दस्त नोंदणी केल्याचा दिनांक	15/07/2024
(11)अनुक्रमांक,खंड व पृष्ठ	12390/2024
(12)बाजारभावाप्रमाणे मुद्रांक शुल्क	270000
(13)बाजारभावाप्रमाणे नोंदणी शुल्क	30000
(14)शेरा	
मुल्यांकनासाठी विचारात घेतलेला तपशील:-:	
मुद्रांक शुल्क आकारताना निवडलेला अनुच्छेद :- ;	<ul> <li>(i) within the limits of any Municipal Corporation or any Cantonment area annexed to it.</li> </ul>





## **DEFINITION OF VALUE FOR THIS SPECIFIC PURPOSE**

This exercise is to assess Fair Market Value of the property under reference as on 29th November 2024

The term Value is defined as:

"The most probable price, as of a specified date, in cash, terms equivalent to cash, or in other precisely revealed terms for which the specified property rights would sell after reasonable exposure in a competitive market under all conditions requisite to a fair sale, with the buyer and seller each acting prudently knowledgeably and for self interest assuming that neither is under undue duress".

Fundamental assumptions and conditions presumed in this definition are:

- 1. Buyer and seller are motivated by self-interest.
- 2. Buyer and seller are well informed and are acting prudently.
- 3. The property is exposed for a reasonable time on the open market.
- 4. Payment is made in cash or equivalent or in specified financing terms.

## **UNDER LYING ASSUMPTIONS**

- 1. We assume no responsibility for matters of legal nature affecting the property appraised or the title thereto, nor do we render our opinion as to the title, which is assumed to be good and marketable.
- 2. The property is valued as though under responsible ownership.
- 3. It is assumed that there are no hidden or unapparent conditions of the subsoil or structure that would render it more or less valuable. No responsibility is assumed for such conditions or for engineering that might be required to discover such factors.
- 4. There is no direct/ indirect interest in the property valued.
- 5. The rates for valuation of the property are in accordance with the Govt. approved rates and prevailing market rates.





## <u>DECLARATION OF PROFESSIONAL FEES CHARGED</u>

We hereby declare that, our professional fees are not contingent upon the valuation findings. However, if the statute AND/OR clients demands that, the fees should be charged on the percentage of assessed value then, with the full knowledge of the AND/OR end user, it is being charged accordingly.

## **VALUATION OF THE PROPERTY PREMISES**

Considering various parameters recorded herein above, existing economic scenario, and the information that is available with reference to the development of neighborhood and method selected for valuation, we are of the opinion that, the property premises can be assessed and valued for banking purpose as on day for ₹ 81,93,564.00 (Rupees Eighty One Lakhs Ninety Three Thousands Five Hundred And Sixty Four Only).

For VASTUKALA CONSULTANTS (I) PVT. LTD.

Director Auth. Sign.

Manoj Chalikwar
Govt. Reg. Valuer
Chartered Engineer (India)
Reg. No. IBBI/RV/07/2018/10366
Cosmos Bank Empanelment No.: HO/Credit/87/2022-23



