


# Vastukala Consultants (I) Pvt. Ltd.

# Valuation Report of the Immovable Property



### **Details of the property under consideration:**

Name of Owner: Mr. Pankaj G. Yadav & Mr. Gulabchand P. Yadav

Commercial Shop No. 8, Ground Floor, Wing - F3, "HDIL Residency Park 'F' Wing Co-Op. Hsg. Soc. Ltd. ", Residency Park, New/Current Survey No. 217(76), 218(80), 226(74), 214, Village -Dongare, Virar (West), Taluka - Vasai, District - Palghar, PIN - 401 303, State - Maharashtra, Country - India.

Latitude Longitude: 19°27'59.3"N 72°48'36.6"E

# **Intended User:**

### **Cosmos Bank Borivali Branch (West)**

Shop No. 12 & 14, Mayfair, Ramdas Sutrale Marg, Opp. Chandawarkar Road, Borivali (West), Mumbai - 400 092, State - Maharashtra, Country - India.



#### Our Pan India Presence at:

Nanded Mumbai

Aurangabad
Pune

Thane

Ahmedabad Opelhi NCR Nashik

 Rajkot 

💡 Raipur Jaipur

### Regd. Office

B1-001, U/B Floor, BOOMERANG, Chandivali Farm Road, Powai, Andheri East, Mumbai: 400072, (M.S), India

+91 2247495919

🔀 mumbai@vastukala.co.in www.vastukala.co.in

CIN: U74120MH2010P



# Vastukala Consultants (I) Pvt. Ltd.

Page 2 of 19

Vastu/Mumbai/11/2024/012555/2309197 26/3-282-PRSH Date: 26.11.2024

### **VALUATION OPINION REPORT**

This is to certify that the property bearing Commercial Shop No. 8, Ground Floor, Wing - F3, "HDIL Residency Park 'F' Wing Co-Op. Hsg. Soc. Ltd. ", Residency Park, New/Current Survey No. 217(76), 218(80), 226(74), 214, Village - Dongare, Virar (West), Taluka - Vasai, District - Palghar, PIN - 401 303, State - Maharashtra, Country -India belongs to Mr. Pankaj G. Yadav & Mr. Gulabchand P. Yadav .

Boundaries of the property

North Open Plot

South Wing - G

East Railway Track

West Internal Road

Considering various parameters recorded, existing economic scenario, and the information that is available with reference to the development of neighbourhood and method selected for valuation, we are of the opinion that, the property premises can be assessed for this particular purpose at ₹ 25,83,450.00 (Rupees Twenty Five Lakhs Eighty Three Thousands Four Hundred And Fifty Only).

The valuation of the property is based on the documents produced by the concern. Legal aspects have not been taken into considerations while preparing this report.

Hence certified

For VASTUKALA CONSULTANTS (I) PVT. LTD.

Director Auth. Sign.



#### Manoj Chalikwar

Govt. Reg. Valuer Chartered Engineer (India) Reg. No. IBBI/RV/07/2018/10366

Cosmos Bank Empanelment No.: HO/Credit/87/2022-23

💡 Aurangabad 💡 Pune

Encl.: Valuation report



#### Our Pan India Presence at:

Nanded Mumbai

Thane Nashik Ahmedabad Opelhi NCR Rajkot

### 💡 Raipur Jaipur

#### Regd. Office

B1-001, U/B Floor, BOOMERANG, Chandivali Farm Road, Powai, Andheri East, Mumbai: 400072, (M.S), India



mumbai@vastukala.co.in www.vastukala.co.in

Commercial Shop No. 8, Ground Floor, Wing - F3, "HDIL Residency Park 'F' Wing Co-Op. Hsg. Soc. Ltd. ", Residency Park, New/Current Survey No. 217(76), 218(80), 226(74), 214, Village - Dongare, Virar (West), Taluka - Vasai, District - Palghar, PIN - 401 303, State - Maharashtra, Country - India

Form 0-1 (See Rule 8 D)

REPORT OF VALUATION OF IMMOVABLE PROPERTY (OTHER THAN AGRICULTURAL LANDS, PLANTATIONS, FORESTS, MINES AND QUARRIES)

#### **GENERAL**:

1	Purpose for which the valuation is made	To assess Fair Market Value as on 26.11.2024 for SME Loan Purpose.		
1	Date of inspection	25.11.2024		
3	Name of the owner / owners	Mr. Pankaj G. Yadav & Mr. Gulabchand P. Yadav		
4	If the property is under joint ownership / co-ownership, share of each such owner. Are the shares undivided?	Joint Ownership Details of ownership share is not available		
5	Brief description of the property	Address: Commercial Shop No. 8, Ground Floor, Wing - F3, "HDIL Residency Park 'F' Wing Co-Op. Hsg. Soc. Ltd. ", Residency Park, New/Current Survey No. 217(76), 218(80), 226(74), 214, Village - Dongare, Virar (West), Taluka - Vasai, District - Palghar, PIN - 401 303, State - Maharashtra, Country - India.  Contact Person:  Mr. Mohammed Shafiq Shaikh (Tenant) Contact No. 9518583804		
6	Location, Street, ward no	Village - Dongare, Virar (West) District - Palghar		
7	Survey / Plot No. of land	Village - Dongare New Survey No - 217(76), 218(80), 226(74), 214		
8	Is the property situated in residential/ commercial/ mixed area/ Residential area?	Mixed Area		
9	Classification of locality-high class/ middle class/poor class	Middle Class		
10	Proximity to civic amenities like schools, Hospitals, Units, market, cinemas etc.	All the amenities are available in the vicinity		
11	Means and proximity to surface communication by which the locality is served	Served by Buses, Taxies, Auto and Private Cars		
	LAND			





12	Area of Unit supported by documentary proof. Shape, dimension and physical features	Carpet Area in Sq. Ft. = 179.29 (Area as per Site measurement)  Carpet Area in Sq. Ft. = 177.00 (Area As Per Articles Of Agreement)  Built Up Area in Sq. Ft. = 212.40 (Carpet Area + 20%)
13	Roads, Streets or lanes on which the land is abutting	Village - Dongare, Virar (West)Taluka - Vasai, District - Palghar, Pin - PIN - 401 303
14	If freehold or leasehold land	Free Hold.
15	If leasehold, the name of Lessor/lessee, nature of lease, date of commencement and termination of lease and terms of renewal of lease.  (i) Initial Premium  (ii) Ground Rent payable per annum  (iii) Unearned increased payable to the Lessor in the event of sale or transfer	N.A.
16	Is there any restriction covenant in regard to use of land? If so, attach a copy of the covenant.	As per documents
17	Are there any agreements of easements? If so, attach a copy of the covenant	Information not available
18	Does the land fall in an area included in any Town Planning Scheme or any Development Plan of Government or any statutory body? If so, give Particulars.	Information not available
19	Has any contribution been made towards development or is any demand for such contribution still outstanding?	Information not available
20	Has the whole or part of the land been notified for acquisition by government or any statutory body? Give date of the notification.	No
	Attach a dimensioned site plan	N.A.
	IMPROVEMENTS	
22	Attach plans and elevations of all structures standing on the land and a lay-out plan.	Information not available
23	Furnish technical details of the building on a separate sheet (The Annexure to this form may be used)	Attached
24	Is the building owner occupied/ tenanted/ both?	Tenant Occupied - Mr. Mohammed Shafiq Shaikh Occupied Since - Last 5 Years
	If the property owner occupied, specify portion and extent of area under owner-occupation	Fully Tenant Occupied





25	What is the Floor Space Index permissible and Percentage actually utilized?		Floor Space Index permissible - As per VVCMC norms Percentage actually utilized – Details not available
26	RENTS	S	
	(i) Names of tenants/ lessees/ licensees, etc		Tenant Occupied - Mr. Mohammed Shafiq Shaikh Occupied Since - Last 5 Years
	(ii) Portions in their occupation		Fully Tenant Occupied
	(iii)	Monthly or annual rent/compensation/license fee, etc. paid by each	6,000/- Present rental income per month
	(iv)	Gross amount received for the whole property	N.A.
27		y of the occupants related to, or close to ss associates of the owner?	N.A.
28	fixtures ranges	arate amount being recovered for the use of s, like fans, geysers, refrigerators, cooking , built-in wardrobes, etc. or for services s? If so, give details	N. A.
29		etails of the water and electricity charges, If any, orne by the owner	N. A.
30	Has the tenant to bear the whole or part of the cost repairs and maintenance? Give particulars		N. A.
31	If a lift is installed, who is to bear the cost of maintenance and operation- owner or tenant?		N. A. emenu
32	If a pump is installed, who is to bear the cost of maintenance and operation- owner or tenant?		N. A.
33	Who has to bear the cost of electricity charges for lighting of common space like entrance hall, stairs, passage, compound, etc. owner or tenant?		N. A.
34	What is the amount of property tax? Who is to bear it? Give details with documentary proof		Information not available
35		ouilding insured? If so, give the policy no., t for which it is insured and the annual premium	Information not available
36	Is any dispute between landlord and tenant regarding rent pending in a court of rent?		N. A.
37	Has any standard rent been fixed for the premises under any law relating to the control of rent?		N. A.
26	SALES	3	
37	Give instances of sales of immovable property in the locality on a separate sheet, indicating the Name and address of the property, registration No., sale price and area of land sold.		As per sub registrar of assurance records
38	Land ra	ate adopted in this valuation	N. A. as the property under consideration is a Commercial Shop in a building. The rate is considered as composite rate



CONSULTANT STATE OF THE STATE O

39	If sale instances are not available or not relied up on, the basis of arriving at the land rate	N. A.
40	COST OF CONSTRUCTION	
41	Year of commencement of construction and year of completion	Year of Completion – 2015 (As per occupancy certificate)
42	What was the method of construction, by contract/By employing Labour directly/ both?	N. A.
43	For items of work done on contract, produce copies of agreements	N. A.
44	For items of work done by engaging Labour directly, give basic rates of materials and Labour supported by documentary proof.	N. A.
	Remark:	(TM)

#### **PART II- VALUATION**

#### **GENERAL**:

Under the instruction of Cosmos Bank, Borivali (West) Branch to assess Fair Market Value as on 26.11.2024 for Commercial Shop No. 8, Ground Floor, Wing - F3, "HDIL Residency Park 'F' Wing Co-Op. Hsg. Soc. Ltd. ", Residency Park, New/Current Survey No. 217(76), 218(80), 226(74), 214, Village - Dongare, Virar (West), Taluka - Vasai, District - Palghar, PIN - 401 303, State - Maharashtra, Country - India belongs to Mr. Pankaj G. Yadav & Mr. Gulabchand P. Yadav.

#### We are in receipt of the following documents:

1)	Copy of Articles Of Agreement Dated 22.11.2024 between Mr. Saqib Qasim Kapadia & Mrs. Rubina Saqib Kapadia (The Transferor) And Mr. Pankaj G. Yadav & Mr. Gulabchand P. Yadav (The Transferee).
2)	Copy of Occupancy Certificate No.VVCMC / TP / OC / VP - 0693 / 2015 - 16 Dated 14.10.2015 issued by Vasai Virar City Municipal Corporation.
3)	Copy of Electricity Bill Consumer No.001526610209 dated 22.11.2024 in the name of Mr. Saqib Qasim Kapadia issued by MSEDCL.

#### Location

The said building is located at Village - Dongare, Virar (West), Taluka - Vasai, District - Palghar, PIN - 401 303. The property falls in Commercial Zone. It is at a traveling distance 2.7 Km. from Virar Railway Station.

#### **Building**

The building under reference is having Part Ground + Part Stilt + 7 Upper Floors. It is a R.C.C. Framed Structure with 9" thick external walls and 6" Thk. Brick Masonery walls. The external condition of building is Good. The building is used for Residential cum Commercial purpose. Ground Floor is having 14 Commercial Shop. The building is having 1 lift.

#### Commercial Shop:



Since 1989



The Commercial Shop under reference is situated on the Ground Floor The Composition of Commercial Shop is storage area. This Commercial Shop is Vitrified Tile Flooring, MS Rolling Shutter, N.A., Concealed Electrification etc.

#### Valuation as on 26th November 2024

The Carpet Area of the Commercial Shop	:	177.00 Sq. Ft.
--	---	----------------

#### **<u>Deduct Depreciation:</u>**

Year of Construction of the building	:	2015 (As per occupancy certificate)
Expected total life of building		60 Years
Age of the building as on 2024	:	9 Years
Cost of Construction		212.40 Sq. Ft. X ₹ 2,500.00 = ₹ 5,31,000.00
Depreciation {(100 - 10) X (9 / 60)}	:	13.50%
Amount of depreciation	:	₹ 71,550.00
Guideline rate obtained from the Stamp Duty Ready Reckoner for new property	:	₹ 79,000/- per Sq. M. i.e. ₹ 7,339/- per Sq. Ft.
Guideline rate (after depreciate)	:	₹ 73,348/- per Sq. M. i.e. ₹ 6,814/- per Sq. Ft.
Value of property		177.00 Sq. Ft. X ₹ 15,000 = ₹26,55,000
Total Value of property as on 26th November 2024	4	₹26,55,000.00

(Area of property x market rate of developed land & Residential premises as on 2024 - 2025 published in The Indian Valuer's Directory and Reference Book for purpose of valuation. — Depreciation)

Fair value of the property as on 26th November 2024	:	₹ 26,55,000.00 - ₹ 71,550.00 = ₹ 25,83,450.00
Total Value of the property	:	₹ 25,83,450.00
The realizable value of the property	:	₹23,25,105.00
Distress value of the property	:	₹20,66,760.00
Insurable value of the property (212.40 X 2,500.00)	:	₹5,31,000.00
Guideline value of the property (212.40 X 6814.00)	1	₹14,47,294.00

Taking into consideration above said facts, we can evaluate the value of Valuation Report of Commercial Shop No. 8, Ground Floor, Wing - F3, "HDIL Residency Park 'F' Wing Co-Op. Hsg. Soc. Ltd. ", Residency Park, New/Current Survey No. 217(76), 218(80), 226(74), 214, Village - Dongare, Virar (West), Taluka - Vasai, District - Palghar, PIN - 401 303, State - Maharashtra, Country - India for this particular purpose at ₹ 25,83,450.00 (Rupees Twenty Five Lakhs Eighty Three Thousands Four Hundred And Fifty Only) as on 26th November 2024

#### **NOTES**

1. I, Manoj Chalikwar with my experience and ability to judgment I am of the considered opinion that the fair market value of the property as on 26th November 2024 is ₹ 25,83,450.00 (Rupees Twenty Five Lakhs Eighty Three Thousands



Vastukala Consultants (I) Pvt. Ltd.

An ISO 9001: 2015 Certified Company



**Four Hundred And Fifty Only)** Value varies with time and purpose and hence this value should not be referred for any purpose other than mentioned in this report.

- This valuation is done on the basis of information, which the valuer has obtained by information provided by the client about the premises and location of the surrounding area and also prevailing rates in the surrounding area, and further subject to document as mentioned in valuation report.
- 3. This valuer should not be held responsible for authentication of documents, clear title and other such related matters. For that purpose Latest Legal Opinion should be sought.

#### **PART III- VALUATION**

#### I, hereby declare that

- a. The information furnished in part I is true and correct to the best of my knowledge and belief;
- b. I have no direct or indirect interest in the property valued:

#### **ANNEXURE TO FORM 0-1**

#### **Technical details**

### **Main Building**

1	No. of floors and height of each floor	V	Part Ground + Part Stilt + 7 Upper Floors	
2	Plinth area floor wise as per IS 3361-1966		N.A. as the said property is a Commercial Shop Situated on Ground Floor	
3	Year of construction	:	2015 (As per occupancy certificate)	
4	Estimated future life	/	51 Years Subject to proper, preventive periodic maintenance & structural repairs	
5	Type of construction- load bearing walls/RCC frame/ steel frame		R.C.C. Framed Structure	
6	Type of foundations		R.C.C. Foundation	
7	Walls	-:	All external walls are 9" thick and partition walls are 6" Thk. Brick Masonery.	
8	Partitions	:	6" Thk. Brick Masonery.	
9	Doors and Windows	:	MS Rolling Shutter, N.A., .	
10	Flooring	:	Vitrified Tile Flooring.	
11	Finishing	:	Cement Plastering.	
12	Roofing and terracing	:	R. C. C. Slab.	
13	Special architectural or decorative features, if any	:	No	



Valuers & Appraisers
Architects &
February & Appraisers
Architects &
February & February

### **Technical details**

## **Main Building**

14	(i)	Internal wiring – surface or conduit	:	Concealed Electrification
	(ii)	Class of fittings: Superior/Ordinary/ Poor.		
15	Sanitary	/ installations	:	As per Requirement
	(i)	No. of water closets		
	(ii)	No. of lavatory basins		
	(iii)	No. of urinals		
	(iv)	No. of sink		
16	Class o	f fittings: Superior colored / superior dinary.	-	Ordinary
17	Compound wall Height and length Type of construction		:	All external walls are 9" thick and partition walls are 6" thick.
18	No. of lifts and capacity		:	1Lift
19	Underground sump – capacity and type of construction		:	RCC Tank
20	Over-head tank Location, capacity Type of construction		G	RCC Tank on Terrace
21	Pumps- no. and their horse power		/	May be provided as per requirement
22	Roads and paving within the compound approximate area and type of paving			Chequred tiles in open spaces, etc.
23	Sewage disposal – whereas connected to public sewers, if septic tanks provided, no. and capacity		1	Connected to Municipal Sewerage System
	•			



# **Actual Site Photographs**



















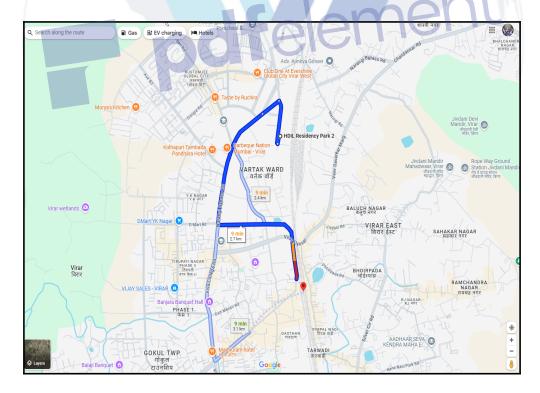




# **Route Map of the property**



Note: Red Place mark shows the exact location of the property



Longitude Latitude: 19°27'59.3"N 72°48'36.6"E

Note: The Blue line shows the route to site distance from nearest Railway Station (Virar - 2.7 Km.).



Valuers & Appraisers

Valuers & Appraisers

Architects & Interest Constitution of the Constitution of the

# **Ready Reckoner Rate**



Stamp Duty Ready Reckoner Market Value Rate for <b>Shop</b>	79000		7/	
No Increase onShop Located on Ground Floor	-	1		
Stamp Duty Ready Reckoner Market Value Rate (After Increase/Decrease) (A)	79,000.00	Sq. Mtr.	7,339.00	Sq. Ft.
Stamp Duty Ready Reckoner Market value Rate for Land (B)	16200			
The difference between land rate and building rate(A-B=C)	62,800.00			
Percentage after Depreciation as per table(D)	9%			
Rate to be adopted after considering depreciation [B + (C X D)]	73,348.00	Sq. Mtr.	6,814.00	Sq. Ft.

#### **Multi-Storied building with Lift**

For residential premises / commercial unit / office on above floor in multistoried building, the rate mentioned in the ready reckoner will be increased as under:

	Location of Flat / Commercial Unit in the building	Rate
a)	On Ground to 4 Floors	No increase for all floors from ground to 4 floors
b)	5 Floors to 10 Floors	Increase by 5% on units located between 5 to 10 floors
c)	11 Floors to 20 Floors	Increase by 10% on units located between 11 to 20 floors
d)	21 Floors to 30 Floors	Increase by 15% on units located between 21 to 30 floors



Since 1989





Remove Watermark No

		·
e)	31 Floors and above	Increase by 20% on units located on 31 and above floors

**Depreciation Percentage Table** 

Completed Age of Building in Years	Value in percent after depreciation		
	R.C.C Structure / other Pukka Structure	Cessed Building, Half or Semi-Pukka Structure & Kaccha Structure.	
0 to 2 Years	100%	100%	
Above 2 & up to 5 Years	95%	95%	
Above 5 Years		After initial 5 year for every year 1.5% depreciation is to be considered. However maximum deduction available as per this shall be 85% of Market Value rate	

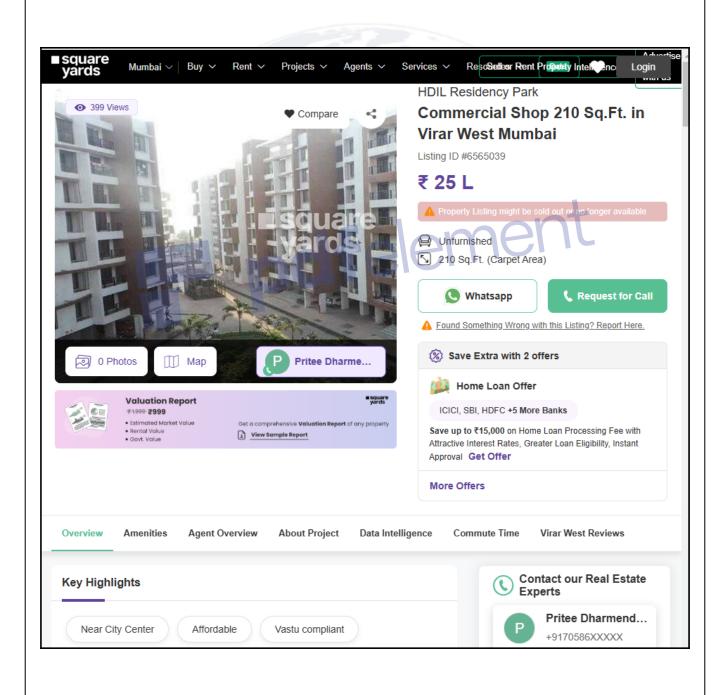






# **Price Indicators**

Property	HDIL Residency Park, Virar West		
Source	square yards		
Floor	Ground		
	Carpet	Built Up	Saleable
Area	210.00	252.00	-
Percentage	-	20%	-
Rate Per Sq. Ft.	₹11,905.00	₹9,921.00	-





CONSULTANTS

Valuers & Appraisers

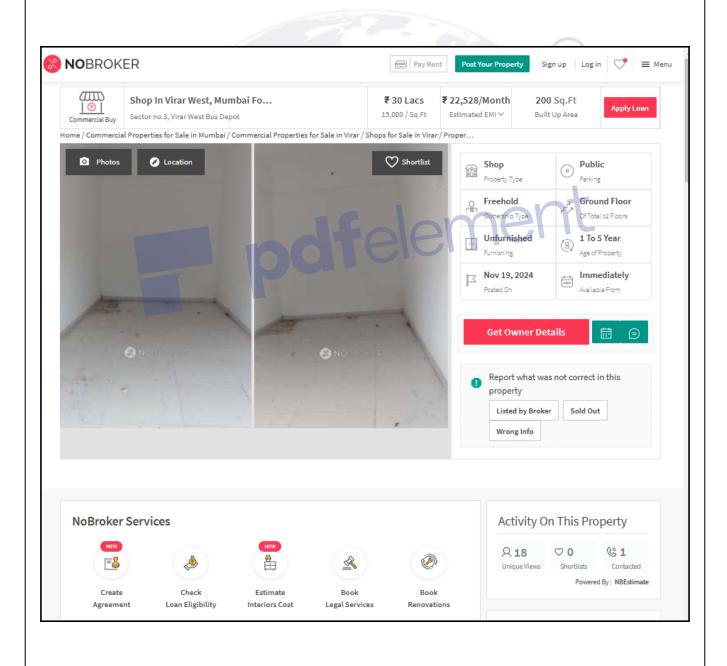
Architects & Appraisers

Architects

#### Remove Watermark N

# **Price Indicators**

Property	Narangi Bypass Road, Virar West		
Source	Nobroker.com		
Floor	Ground		
	Carpet	Built Up	Saleable
Area	166.67	200.00	-
Percentage	-	20%	-
Rate Per Sq. Ft.	₹18,000.00	₹15,000.00	-







# **Sale Instances**

Property	Residency Park, Virar West		
Source	Index no.2		
Floor	Ground		
	Carpet	Built Up	Saleable
Area	244.00	292.80	-
Percentage	-	20%	-
Rate Per Sq. Ft.	₹14,754.00	₹12,295.00	-

1/2024, 10:36	igr_191	3Z
1913280 30-08-2024 Note:-Generated Through eSearch Module,For original report please contact concern SRO office.	सूची क्र.2	दुय्यम निबंधक : सह दु.नि. वसई 2 दस्त क्रमांक : 19132/2024 नोदंणी : Regn:63m
	गावाचे नाव : डोंगरे	
(1)विलेखाचा प्रकार	करारनामा	
(2)मोबदला	3600000	
(3) बाजारभाव(भाडेपटटयाच्या बाबतितपटटाकार आकारणी देतो की पटटेदार ते नमुद करावे)	2150100	ment
(4) भू-मापन,पोटहिस्सा व घरक्रमांक(असल्यास)	मौजे - डोंगरे,विभाग क्र. 1,सर्व्हें नं. नं. 215(जुना सर्व्हें नं. 79),हिस्सा नं नं. 5,वरील इमारत रेसिडेन्सी पार्क क्र. 5,तळ मजला,ए-1 विंग,एचडीअ	नगरपालिकाइतर वर्णन:, इतर माहिती: गाव 215(जुना सर्व्हे नं. 79),हिस्सा नं. 1 पार्ट,सर्व्हें : 4 पार्ट,सर्व्हें नं. 215(जुना सर्व्हें नं. 79),हिस्सा बिल्डींग नं. ए-1,बिल्डींग टाईप ए - 20,शॉप आयएल रेसिडेन्सी पार्क बिल्डींग नं. अे को- चौ.मी.,(कारपेट एरिया).( ( Survey Number ) )
(5) क्षेत्रफळ 22.68 चौ.मीटर		
(6)आकारणी किंवा जुडी देण्यात असेल तेव्हा.		
(७) दस्तऐवज करून देणा-या/लिहून ठेवणा-या पक्षकाराचे नाव किंवा दिवाणी न्यायालयाचा हुकुमनामा किंवा आदेश असल्यास,प्रतिवादिचे नाव व पत्ता.	जगदिश श्रुष्टी, जैन मंदिर रोड, विरार पश्चिम पिन कोड:-401303 पॅन नं:-ADZPJ78241 2): नाव:-ललिता शौकिनकुमार जैन वय:-5	52 पत्ता:-प्लॉट नं: -, माळा नं: -, इमारतीचे नाव: -, ब्लॉक श्विम, तालुका वसई, जि. पालघर. , रोड नं: -, महाराष्ट्र,
(8)दस्तऐवज करुन घेणा-या पक्षकाराचे व किंवा दिवाणी न्यायालयाचा हुकुमनामा किंवा आदेश असल्यास,प्रतिवादिचे नाव व पत्ता	1): नाव:-स्वपान कुमार तमाल सेन वय:-4 नं: सी / 303, एचडीआयएल रेसिडेन्सी पार्व महाराष्ट्र,, रोड नं: -, महाराष्ट्र, ठाणे. पिन व	12; पत्ताः-प्लॉट नं: -, माळा नं: -, इमारतीचे नाव: -, ब्लॉव ठं, नारंगी बायपास रोड, विरार पश्चिम, वसई, पालघर, कोड:401303  पॅन नं:-DYGPS1471G
(9) दस्तऐवज करुन दिल्याचा दिनांक 28/08/2024		
(10)दस्त नोंदणी केल्याचा दिनांक	28/08/2024	
(11)अनुक्रमांक,खंड व पृष्ठ	19132/2024	
(12)बाजारभावाप्रमाणे मुद्रांक शुल्क	252000	
(13)बाजारभावाप्रमाणे नोंदणी शुल्क	30000	





# **Sale Instances**

Property	Residency Park, Virar West		
Source	Index no.2		
Floor Ground			
	Carpet	Built Up	Saleable
Area	315.00	378.00	-
Percentage	-	20%	-
Rate Per Sq. Ft.	₹15,556.00	₹12,963.00	-

/2024, 10:38	igr_100	
0077350	सूची क्र.2	दुय्यम निबंधक : सह दु.नि.वसई 3
7-07-2024		दस्त क्रमांक : 10077/2024
lote:-Generated Through eSearch flodule,For original report please		नोदंणी :
ontact concern SRO office.		Regn:63m
	गावाचे नाव : डोंगरे	
(1)विलेखाचा प्रकार	करारनामा	
(2)मोबदला	4900000	
(3) बाजारभाव(भाडेपटटयाच्या	2774000	1
बाबिततपटटाकार आकारणी देतो की पटटेदार ते नमुद करावे)		ment
(4) भू-मापन,पोटहिस्सा व	1) पालिकेचे नाव:पालघरइतर वर्णन	न :, इतर माहिती: दुकान क्र. 08,ई विंग,तळ
घरक्रमांक(असल्यास)	मजला,रेसिडेन्सी पार्क,बिल्डींग नं.	ई,दुकानाचे क्षेत्र 29.26 चौ. मी. कारपेट,गाव
	मौजे डोंगरे,विभाग क्र. 1.( ( Surve	y Number : 212 ; ) )
(5) क्षेत्रफळ	35.11 चौ.मीटर	
(६)आकारणी किंवा जुडी देण्यात असेल		
तेव्हा.		
(७) दस्तऐवज करुन देणा-या/लिहून ठेवणा-या पक्षकाराचे नाव किंवा दिवाणी न्यायालयाचा हुकुमनामा किंवा आदेश असल्यास,प्रतिवादिचे नाव व पत्ता.	1): नाव:-मे. हौसिंग डेव्हलपमेंट अॅण्ड इन्फ्रास्ट्रक्वर ति. तर्फे ऑधोराईज्ड सिग्नेटरी आनंद आत्मेडा - वय:-47 पत्ता:-प्लॉट नं:-, माळा नं: नववा मजला, इमारतीचे नाव: एचडीआयएल टॉवर्स ब्लॉक नं: -, रोड नं: अनंत काणेकर मार्ग, स्टेशन रोड, बांद्रा पूर्व, मुंबई., महाराष्ट्र, मुम्बई. पिन कोड:-400051 पॅन नं:-AAACH5443F 2): नाव:-मे. हौसिंग डेव्हलपमेंट अॅण्ड इन्फ्रास्ट्रक्वर ति. तर्फे ऑधोराईज्ड सिग्नेटरी नितिन डी. वैरकर - वय:-57 पत्ता:-प्लॉट नं:-, माळा नं: नववा मजला, इमारतीचे नाव: एचडीआयएल टॉवर्स, ब्लॉक नं: -, रोड नं: अनंत काणेकर मार्ग, स्टेशन रोड, बांद्रा पूर्व, मुंबई., महाराष्ट्र, मुम्बई. पिन कोड:-400051 पॅन नं:-AAACH5443F	
(8)दस्तऐवज करून घेणा-या पक्षकाराचे व किंवा दिवाणी न्यायालयाचा हुकुमनामा किंवा आदेश असल्यास,प्रतिवादिचे नाव व पत्ता	अजमेरा प्रीस्टाईन को-ऑप.हौ.सो., ब्लॉक मुम्बई. पिन कोड:-400092 पॅन नं:-AGP 2): नाव:-सभाष हरिभाऊ चौधरी - वय:-6	12; पत्ता:-प्लॉट नं: 1001/ए, माळा नं: -, इमारतीचे नाव नं: -, रोड नं: योगी नगर, बोरिवली प., मुंबई, महाराष्ट्र,
(9) दस्तऐवज करुन दिल्याचा दिनांक	22/05/2024	
(10)दस्त नोंदणी केल्याचा दिनांक	22/05/2024	
(11)अनुक्रमांक,खंड व पृष्ठ	10077/2024	
(12)बाजारभावाप्रमाणे मुद्रांक शुल्क	343000	
(13)बाजारभावाप्रमाणे नोंदणी शुल्क	30000	





### **DEFINITION OF VALUE FOR THIS SPECIFIC PURPOSE**

This exercise is to assess Fair Market Value of the property under reference as on 26th November 2024

The term Value is defined as:

"The most probable price, as of a specified date, in cash, terms equivalent to cash, or in other precisely revealed terms for which the specified property rights would sell after reasonable exposure in a competitive market under all conditions requisite to a fair sale, with the buyer and seller each acting prudently knowledgeably and for self interest assuming that neither is under undue duress".

Fundamental assumptions and conditions presumed in this definition are:

- 1. Buyer and seller are motivated by self-interest.
- 2. Buyer and seller are well informed and are acting prudently.
- 3. The property is exposed for a reasonable time on the open market.
- 4. Payment is made in cash or equivalent or in specified financing terms.

### **UNDER LYING ASSUMPTIONS**

- 1. We assume no responsibility for matters of legal nature affecting the property appraised or the title thereto, nor do we render our opinion as to the title, which is assumed to be good and marketable.
- 2. The property is valued as though under responsible ownership.
- 3. It is assumed that there are no hidden or unapparent conditions of the subsoil or structure that would render it more or less valuable. No responsibility is assumed for such conditions or for engineering that might be required to discover such factors.
- 4. There is no direct/ indirect interest in the property valued.
- 5. The rates for valuation of the property are in accordance with the Govt. approved rates and prevailing market rates.





### **DECLARATION OF PROFESSIONAL FEES CHARGED**

We hereby declare that, our professional fees are not contingent upon the valuation findings. However, if the statute AND/OR clients demands that, the fees should be charged on the percentage of assessed value then, with the full knowledge of the AND/OR end user, it is being charged accordingly.

### **VALUATION OF THE PROPERTY PREMISES**

Considering various parameters recorded herein above, existing economic scenario, and the information that is available with reference to the development of neighborhood and method selected for valuation, we are of the opinion that, the property premises can be assessed and valued for banking purpose as on day for ₹ 25,83,450.00 (Rupees Twenty Five Lakhs Eighty Three Thousands Four Hundred And Fifty Only).

For VASTUKALA CONSULTANTS (I) PVT. LTD.





