MSME Reg No: UDYAM-MH-18-0083617 An ISO 9001 : 2015 Certified Company CIN: U74120MH2010PTC207869



Vastukala Consultants (I) Pvt. Ltd.

# Valuation Report of the Immovable Property



Details of the property under consideration:

Name of Proposed Purchaser : Shri. Nandlal Ravindra Patil & Smt. Purtata Nandlal Patil Name of Owner : M/s. S.J. Developers

Residential Flat No. 402, 4<sup>th</sup> Floor, **"Shalom Arcade"**, Plot No. 85, Sector 52, Village - Dronagiri, Navi Mumbai, Taluka - Uran, District - Raigad, PIN - 400 702, State - Maharashtra, India.

#### Latitude Longitude : 18°52'2.9"N 72°57'58.4"E

## **Intended User:**

#### State Bank of India RACPC Sion

B-603 & 604, Kohinoor City, Commercial-1, 6th Floor, Kirol Road, Off L.B.S. Marg, Kurla (West), Mumbai, Pin Code - 400 070, State - Maharashtra, Country - India.



#### Our Pan India Presence at :

Nanded
Thane
Mumbai
Nashik
Aurangabad
Pune

- e VAhmeo ik QRajkot Indore
- ♀Ahmedabad
   ♀ Delhi NCR
   ♀ Rajkot
   ♀ Raipur

V Jaipur

#### **Regd. Office**

BI-001, U/B Floor, BOOMERANG, Chandivali Farm Road, Powai, Andheri East, **Mumbai**: 400072, (M.S), India +91 2247495919 mumbai@vastukala.co.in @www.vastukala.co.in



MSME Reg No: UDYAM-MH-18-0083617 An ISO 9001 : 2015 Certified Company CIN: U74120MH2010PTC207869

## Vastukala Consultants (I) Pvt. Ltd.

Page 2 of 28

Vastu/Mumbai/11/2024/012290/2309048 14/12-133-BHV Date: 14.11.2024

## VALUATION OPINION REPORT

This is to certify that the property bearing Residential Flat No. 402, 4th Floor, "Shalom Arcade", Plot No. 85, Sector 52, Village - Dronagiri, Navi Mumbai, Taluka - Uran, District - Raigad, PIN - 400 702, State - Maharashtra, India belongs to M/s. S.J. Developers. Name of Proposed Purchaser is Shri. Nandlal Ravindra Patil & Smt. Purtata Nandlal Patil.

Boundaries of the property	
North	: Prime CHSL
South	: Om Arch Villa
East	: Open Plot
West	: Internal Road & Open Plot

Considering various parameters recorded, existing economic scenario, and the information that is available with reference to the development of neighbourhood and method selected for valuation, we are of the opinion that, the property premises can be assessed for this particular purpose at ₹ 58,23,500.00 (Rupees Fifty Eight Lakh Twenty Three Thousand Five Hundred Only).

The valuation of the property is based on the documents produced by the concern. Legal aspects have not been taken into considerations while preparing this report.

Hence certified

For VASTUKALA CONSULTANTS (I) PVT. LTD.

### Director

Auth. Sign.



Manoj Chalikwar Govt. Reg. Valuer Chartered Engineer (India) Reg. No. IBBI/RV/07/2018/10366 State Bank of India Empanelment No.: SME/TCC/38/IBBI/3

Encl.: Valuation report

### Our Pan India Presence at :

Nanded **Q** Thane Q Mumbai **Q** Nashik ♀ Aurangabad 🛛 💡 Pune

💡 Rajkot ♀Indore

♀Ahmedabad ♀Delhi NCR 💡 Raipur 💡 Jaipur

#### **Regd. Office**

B1-001, U/B Floor, BOOMERANG, Chandivali Farm Road, Powai, Andheri East, Mumbai: 400072, (M.S), India +91 2247495919 mumbai@vastukala.co.in www.vastukala.co.in

### Vastukala Consultants India Pvt. Ltd.

B1-001, U/B Floor, Boomerang, Chandivali Farm Road, Powai, Andheri(East), Mumbai - 400 072.

To, **The Branch Manager, State Bank of India RACPC Sion** B-603 & 604, Kohinoor City, Commercial-1, 6th Floor, Kirol Road, Off L.B.S. Marg, Kurla (West), Mumbai, Pin Code -

400 070, State - Maharashtra, Country - India.

### VALUATION REPORT (IN RESPECT OF FLAT)

	Gener	al		
1	Purpose for which the valuation is made			To assess Fair Market Value of the property for Housing Loan Purpose.
2	a)	Date of inspection	:	13.11.2024
	b)	Date of which the valuation is made	:	14.11.2024
3	List of I) II) III) IV)	Smt. Purtata Nandlal Patil(The Allottee). Copy of Tripartite Agreement Dated 03.11. Copy of Occupancy Certificate No.BP-1292	201 25 /8	
4	with Ph	of the owner(s) and his / their address (es) none no. (details of share of each owner in f joint ownership)		Name of Owner :         M/s. S.J. Developers         Name of Proposed Purchaser :         Shri. Nandlal Ravindra Patil & Smt. Purtata Nandlal Patil         Residential Flat No. 402, 4 <sup>th</sup> Floor, "Shalom Arcade", Plot         No. 85, Sector 52, Village - Dronagiri, Navi Mumbai, Taluka -         Uran, District - Raigad, PIN - 400 702, State - Maharashtra,         India.         Contact Person :         Mr. Vinayak Patil (Builder's Staff)         Mobile No. 9773616161         company ownership         Details of ownership share is not available
5		escription of the property (Including nold / freehold etc.)	:	The property is a Residential Flat located on 4 <sup>th</sup> Floor. The composition of Residential Flat is 2 Bedroom + Living Room + Kitchen + Dining + 2 Toilet. <b>(2 BHK)</b> The property is at 1.5 Km distance from Dronagiri Railway Station.
6	Locatio	on of property		



Since 1989



An ISO 9001 : 2015 Certified Company

b)       Door No.       :       Residential Flat No. 402         c)       C.T.S. No. / Village       :       Village - Dronagiri         d)       Ward / Taluka       :       Taluka - Uran         e)       Mandal / District       :       District - Raigad         f)       Date of issue and validity of layout of approved map / plan       :       As Occupancy Certificate is available it may be assumed that the construction is as per Sanctioned Plan.         g)       Approved map / plan issuing authority       :       N.A         h)       Whether genuineness or authenticity of approved map / plan is verified       :       N.A         i)       Any other comments by our empanelled valuers on authentic of approved plan       :       N.A         7       Postal address of the property       :       Residential Flat No. 402, 4 <sup>th</sup> Floor, "Shalom Arcade", Ploo	a)	Plot No. / Survey No.		Plot No - 85				
c)       C.T.S. No. / Village       :       Village - Dronagiri         d)       Ward / Taluka       :       Taluka - Uran         e)       Mandal / District       :       District - Raigad         f)       Date of issue and validity of layout of approved map / plan issuing authority       :       As Occupancy Certificate is available it may be assumed that the construction is as per Sanctioned Plan.         g)       Approved map / plan issuing authority       :       NA         h)       Whether genuineness or authenticity of approved map / plan is verified       :       NA         g)       Approved map / plan is using authority       :       NA         h)       Any other comments by our empanelled valuers on authentic of approved plan       :       NA         7       Postal address of the property       :       Residential Flat No. 402, 4 <sup>th</sup> Floor, "Shalom Arcade", Plo No. 85, Sector 52, Village - Dronagiri, Navi Mumbai, Taluka Uran, District - Raigad, PlN - 400 702, State - Maharashtra India.         8       City / Town       :       No         9       Classification of the area       :       No         9       Classification of the area       :       No         9       Classification of the area       :       Village - Dronagiri CHDO         10       Commercial area       :	,							
d)       Ward / Tatuka       :       Tatuka - Uran         e)       Mandal / District       :       District - Raigad         f)       Date of issue and validity of layout of approved map / plan       :       As Occupancy Certificate is available it may be assumed that the construction is as per Sanctioned Plan.         g)       Approved map / plan issuing authority       :       N A         g)       Approved map / plan issuing authority       :       N A         nauthentic of approved plan       :       N A         on authentic of approved plan       :       N A         7       Postal address of the property       :       N A         8       City / Town       :       Residential area         8       City / Town       :       No         9       Classification of the area       :       No         9       Classification of the area       :       No         10       Urban / Semi Urban / Rura       :       Semi Urban / Central Govt, enantments (e.g., Urban Land Celling Act) or notified under agnecy area/ scheduled area / cantoment area       :       No         10       Coming under Corporation limit / Village       :       No       Semi Urban / Choo         11       Whether covered under any State / Central Govt, enantment area	,							
e)       Mandal / District       :       District - Raigad         f)       Date of issue and validity of layout of approved map / plan       :       As Cocupancy Certificate is available it may be assumed that the construction is as per Sanctioned Plan.         g)       Approved map / plan issuing authority       :       NA         g)       Approved map / plan issuing authority       :       NA         g)       Any other comments by our empanelled valuers on authentic of approved plan       :       NA         77       Postal address of the property       :       Residential Flat No. 402, 4 <sup>a</sup> Floor, "Shalom Arcade", Plo No. 85, Sector 52, Village - Dronagiri, Navi Murnbai, Taluka Uran, District - Raigad, PlN - 400 702, State - Maharashtra India.         8       City / Town       :       No         1       Industrial area       :       Yes         0       Commercial area       :       No         9       Classification of the area       :       No         10       Urban / Semi Urban       :       Semi Urban         11       Whether covered under any State / Central Govt. enactionagiri (CIDCO       :       No         12       Boundaries of the property       :       Semi Urban       :       No         12       Boundaries of the property       :       As per site<	,							
1       Date of issue and validity of layout of approved map / plan       :       As Occupancy Certificate is available it may be assumed that the construction is as per Sanctioned Plan.         9)       Approved map / plan issuing authority       :       N.A         1)       Whether genuineness or authenticity of approved map/ plan is verified       :       N.A         1)       Any other comments by our empanelled valuers on authentic of approved plan       :       N.A         7       Postal address of the property       :       Residential Flat No. 402, 4 <sup>b</sup> Floor, "Shalom Arcade", Plo No. 85, Sector 52, Village – Dronagiri, Navi Mumbai, Taluka Uran, District - Raigad, PlN - 400 702, State - Maharashtra India.         8       City / Town       :       No         9       Classification of the area       :       No         10       Industrial area       :       No         9       Classification of the area       :       No         10       Coming under Corporation limit / Village Panchayat / Municipality       :       No         11       Whether covered under any State / Central Gov : anoment area       :       No         12       Boundaries of the property       :       As per site       As per Document         12       Boundaries of the property       :       As per site       As per Document	,							
n)       Whether genuineness or authenticity of approved map/ plan is verified       i       N.A         ii)       Any other comments by our empanelled valuers on authentic of approved plan       i       N.A         7       Postal address of the property       i       Residential Flat No. 402, 4 <sup>th</sup> Floor, "Shalom Arcade", Plo No. 85, Sector 52, Village - Dronagiri, Navi Mumbai, Taluka Uran, District - Raigad, PIN - 400 702, State - Maharashtra India.         8       City / Town       i       Yes         Commercial area       i       Yes         Commercial area       i       No         9       Classification of the area       i         i) High / Middle / Poor       Middle Class         ii) Urban / Semi Urban / Rura       Semi Urban         10       Coming under Corporation limit / Village Plonoagiri CIDCO         11       Whether gency area/ scheduled area / cantonment area       i         12       Boundaries of the property       i       As per site       As per Document         12       Boundaries of the property       i       Orn Arch Villa       Plot No. 84A-83B         East       Open Plot       22 Mts. wide road       is under coad         13       Dimensions of the site       i       N.A. as property under consideration is a Residential Flat in a building.	,	Date of issue and validity of layout of approved	:	As Occupancy Certificate is av	-			
imap/ plan is verified       imap/ plan is verified         i)       Any other comments by our empanelled valuers on authentic of approved plan       i       N.A         7       Postal address of the property       i:       Residential Flat No. 402, 4" Floor, "Shalom Arcade", Plo No. 85, Sector 52, Village - Dronagiri, Navi Mumbai, Taluka Uran, District - Raigad, PlN - 400 702, State - Maharashtra India.         8       City / Town       iiiia         8       City / Town       iiiiia         9       Classification of the area       iiiiiiiiiiiiiiiiiiiiiiiiiiiiiiiiiiii	g)	Approved map / plan issuing authority	:					
on authentic of approved plan       Residential Flat No. 402, 4" Floor, "Shalom Arcade", Plo         7       Postal address of the property       :       Residential Flat No. 402, 4" Floor, "Shalom Arcade", Plo         8       City / Town       :       No. 85, Sector 52, Village - Dronagiri, Navi Mumbai, Taluka Uran, District - Raigad, PIN - 400 702, State - Maharashtra India.         8       City / Town       :       Ves         Commercial area       :       Yes         0       Industrial area       :       No         9       Classification of the area       :       No         10       Industrial Area       :       Semi Urban         10       Coming under Corporation limit / Village       :       Village - Dronagiri CIDCO         11       Whether covered under any State / Central Govt. enactments (e.g., Urban Land Ceiling Act) or notified under agency area/ scheduled area / cantonment area       :       No         12       Boundaries of the property       :       As per site       As per Document         12       Boundaries of the property       :       Om Arch Villa       Plot No. 86         13       Dimensions of the site       :       N. A. as property under consideration is a Residential Flat in a building.	h)	• • • • • • • • • • • • • • • • • • • •	:	N.A				
No. 85, Sector 52, Village - Dronagiri, Navi Mumbai, Taluka Uran, District - Raigad, PIN - 400 702, State - Maharashtra India.       8     City / Town       8     City / Town       1     Residential area       2     Sector 52, Village - Dronagiri, Navi Mumbai, Taluka Uran, District - Raigad, PIN - 400 702, State - Maharashtra India.       1     Residential area     1       2     Commercial area     1       1     Industrial area     1       9     Classification of the area     1       9     Classification of the area     1       10     Coming under Corporation limit / Village Panchayat / Municipality     2       11     Whether covered under any State / Central Govt. enactments (e.g., Urban Land Ceiling Act) or notified under agency area/ scheduled area / cantonment area     1       12     Boundaries of the property     1     No       12     Boundaries of the property     1     North       13     North     1     Open Plot     22 Mts. wide road       13     Dimensions of the site     1     N.A. as property under consideration is a Residential Flat in a building.	i)	· · · · · · · · · · · · · · · · · · ·	:	N.A	(TM)			
Residential area       :       Yes         Commercial area       :       No         Industrial area       :       No         9       Classification of the area       :       No         9       Classification of the area       :       Middle Class         ii) High / Middle / Poor       :       Middle Class         ii) Urban / Semi Urban / Rura       :       Semi Urban         10       Coming under Corporation limit / Village Panchayat / Municipality       :       Village - Dronagiri CIDCO         11       Whether covered under any State / Central Govt. enactments (e.g., Urban Land Ceiling Act) or notified under agency area/ scheduled area / cantonment area       :       No         12       Boundaries of the property       :       As per site       As per Document         12       Boundaries of the property       :       Om Arch Villa       Plot No. 86         South       :       Om Arch Villa       Plot No. 84A-83B         East       :       Open Plot       :22 Mts. wide road         West       :       Internal Road & Open Plot       Plot No. 99         13       Dimensions of the site       :       N. A. as property under consideration is a Residential Flat in a building.	7	Postal address of the property	:	Residential Flat No. 402, 4 <sup>th</sup> Floor, <b>"Shalom Arcade"</b> , Plot No. 85, Sector 52, Village - Dronagiri, Navi Mumbai, Taluka - Uran, District - Raigad, PIN - 400 702, State - Maharashtra, India				
Commercial area       :       No         Industrial area       :       No         9       Classification of the area       :       No         9       Classification of the area       :       Middle Class         ii) High / Middle / Poor       :       Middle Class         ii) Urban / Semi Urban / Rura       :       Semi Urban         10       Coming under Corporation limit / Village       :       Village - Dronagiri         Panchayat / Municipality       :       Village - Dronagiri       CIDCO         11       Whether covered under any State / Central Govt. enactments (e.g., Urban Land Ceiling Act) or notified under agency area/ scheduled area / cantonment area       :       No         12       Boundaries of the property       :       As per site       As per Document         12       South       :       Orn Arch Villa       Plot No. 86         South       :       Om Arch Villa       Plot No. 84A-83B         East       :       Open Plot       :22 Mts. wide road         West       :       Internal Road & Open Plot       Plot No. 99         13       Dimensions of the site       :       N. A. as property under consideration is a Residential Flat in a building.	8	City / Town						
Industrial area       :       No         9       Classification of the area       :         i) High / Middle / Poor       i       Middle Class         ii) Urban / Semi Urban / Rura       i       Semi Urban         10       Coming under Corporation limit / Village Panchayat / Municipality       :       Village - Dronagiri CIDCO         11       Whether covered under any State / Central Govt. enactments (e.g., Urban Land Ceiling Act) or notified under agency area/ scheduled area / cantonment area       :       No         12       Boundaries of the property       :       As per site       As per Document         12       Boundaries of the property       :       Om Arch Villa       Plot No. 86         South       :       Open Plot       22 Mts. wide road         West       :       Internal Road & Open Plot       Plot No. 99         13       Dimensions of the site       :       N. A. as property under consideration is a Residential Flat in a building.		Residential area	:	Yes				
9       Classification of the area       Image: Middle / Poor       Middle Class         i) High / Middle / Poor       Middle Class       Image: Middle / Poor         ii) Urban / Semi Urban / Rura       Semi Urban       Semi Urban         10       Coming under Corporation limit / Village Panchayat / Municipality       Village - Dronagiri CIDCO         11       Whether covered under any State / Central Govt. enactments (e.g., Urban Land Ceiling Act) or notified under agency area/ scheduled area / cantonment area       No         12       Boundaries of the property       Image: Middle CHSL       Prime CHSL       Plot No. 86         12       South       Image: Middle CHSL       Prime CHSL       Plot No. 86         13       South       Image: Middle CHSL       Image: Middle CHSL       Plot No. 99         13       Dimensions of the site       Image: Middle CHSL       Image: Middle CHSL       Plot No. 99		Commercial area	:	No				
i) High / Middle / Poor       i       Middle Class         ii) Urban / Semi Urban / Rura       ii) Coming under Corporation limit / Village Panchayat / Municipality       iii       Village - Dronagiri CIDCO         10       Coming under corporation limit / Village Panchayat / Municipality       i:       Village - Dronagiri CIDCO         11       Whether covered under any State / Central Govt. enactments (e.g., Urban Land Ceiling Act) or notified under agency area/ scheduled area / cantonment area       i:       No         12       Boundaries of the property       i:       As per site       As per Document         12       Boundaries of the property       i:       Om Arch Villa       Plot No. 86         13       Dimensions of the site       i:       Internal Road & Open Plot       Plot No. 99         13       Dimensions of the site       i:       N. A. as property under consideration is a Residential Flat in a building.		Industrial area	2	No				
ii) Urban / Semi Urban / Rura       Semi Urban         10       Coming under Corporation limit / Village Panchayat / Municipality       Village - Dronagiri CIDCO         11       Whether covered under any State / Central Govt. enactments (e.g., Urban Land Ceiling Act) or notified under agency area/ scheduled area / cantonment area       i       No         12       Boundaries of the property       i       As per site       As per Document         12       Boundaries of the property       i       Prime CHSL       Plot No. 86         South       i       Om Arch Villa       Plot No. 84A-83B         East       :       Open Plot       22 Mts. wide road         West       :       Internal Road & Open Plot       Plot No. 99         13       Dimensions of the site       :       N.A. as property under consideration is a Residential Flat in a building.	9	Classification of the area			14			
10       Coming under Corporation limit / Village Panchayat / Municipality       :       Village - Dronagiri CIDCO         11       Whether covered under any State / Central Govt. enactments (e.g., Urban Land Ceiling Act) or notified under agency area/ scheduled area / cantonment area       :       No         12       Boundaries of the property       :       As per site       As per Document         12       Boundaries of the property       :       Prime CHSL       Plot No. 86         South       :       Om Arch Villa       Plot No. 84A-83B         East       :       Open Plot       22 Mts. wide road         13       Dimensions of the site       :       N. A. as property under consideration is a Residential Flat in a building.		i) High / Middle / Poor		Middle Class	7			
Panchayat / Municipality       CIDCO         11       Whether covered under any State / Central Govt. enactments (e.g., Urban Land Ceiling Act) or notified under agency area/ scheduled area / cantonment area       :       No         12       Boundaries of the property       :       As per site       As per Document         12       Boundaries of the property       :       Prime CHSL       Plot No. 86         13       Dimensions of the site       :       Internal Road & Open Plot       Plot No. 99		ii) Urban / Semi Urban / Rura		Semi Urban				
enactments (e.g., Urban Land Ceiling Act) or notified under agency area/ scheduled area / cantonment areaImage: Constraint of the propertyImage: Constraint of the property12Boundaries of the propertyImage: Constraint of the propertyImage: Constraint of the propertyImage: Constraint of the property12Boundaries of the propertyImage: Constraint of the propertyImage: Constraint of the propertyImage: Constraint of the property12Boundaries of the propertyImage: Constraint of the propertyImage: Constraint of the property13Dimensions of the siteImage: Constraint of the property under constderImage: Constraint of the property13Image: Constraint of the propertyImage: Constraint of the propertyImage: Constraint of the property	10	<b>o</b> 1 <b>o</b>	:					
North       :       Prime CHSL       Plot No. 86         South       :       Om Arch Villa       Plot No. 84A-83B         East       :       Open Plot       22 Mts. wide road         West       :       Internal Road & Open Plot       Plot No. 99         13       Dimensions of the site       :       N. A. as property under consideration is a Residential Flat in a building.	11	enactments (e.g., Urban Land Ceiling Act) or notified under agency area/ scheduled area /	:	No				
South       :       Om Arch Villa       Plot No. 84A-83B         East       :       Open Plot       22 Mts. wide road         West       :       Internal Road & Open Plot       Plot No. 99         13       Dimensions of the site       :       N. A. as property under consideration is a Residential Flat in a building.	12	Boundaries of the property	:	As per site	As per Document			
East       :       Open Plot       22 Mts. wide road         West       :       Internal Road & Open Plot       Plot No. 99         13       Dimensions of the site       :       N. A. as property under consideration is a Residential Flat in a building.		North	:	Prime CHSL	Plot No. 86			
West       :       Internal Road & Open Plot       Plot No. 99         13       Dimensions of the site       :       N. A. as property under consideration is a Residential Flat in a building.		South	:	Om Arch Villa	Plot No. 84A-83B			
13       Dimensions of the site       :       N. A. as property under consideration is a Residential Flat in a building.		East	:	Open Plot	22 Mts. wide road			
a building.		West	:	Internal Road & Open Plot	Plot No. 99			
: As per the Deed As per Actuals	13	Dimensions of the site	:		eration is a Residential Flat in			
			:	As per the Deed	As per Actuals			





An ISO 9001 : 2015 Certified Company

	North	:	
	South	:	
	East	:	
	West	:	
14	Extent of the site	:	Carpet Area in Sq. Ft. = 682.72 (Area as per Site measurement)
			Carpet Area in Sq. Ft. = 613.00 (Area As Per Draft Agreement) Built Up Area in Sq. Ft. = 674.30
			(Carpet Area + 10%)
14.1	Latitude, Longitude & Co-ordinates of Flat	:	18°52'2.9"N 72°57'58.4"E
15	Extent of the site considered for Valuation (least of 13A& 13B)	:	Carpet Area in Sq. Ft. = 613.00 ( Area As Per Agreement of Resale)
16	Whether occupied by the owner / tenant? If occupied by tenant since how long? Rent received per month.	:	Vacant
II	APARTMENT BUILDING		
1.	Nature of the Apartment	:	Residential
2.	Location		
	C.T.S. No.	:	
	Block No.		-
	Ward No.	:	
	Village / Municipality / Corporation		Village - Dronagiri, CIDCO
	Door No., Street or Road (Pin Code)	:	Residential Flat No. 402, 4 <sup>th</sup> Floor, <b>"Shalom Arcade"</b> , Plot No. 85, Sector 52, Village - Dronagiri, Navi Mumbai, Taluka - Uran, District - Raigad, PIN - 400 702, State - Maharashtra, India
3.	Description of the locality Residential / Commercial / Mixed	:	Residential
4.	Year of Construction	:	2021 (As per occupancy certificate)
5.	Number of Floors	:	Part Ground + Part Stilt + 6 Upper Floors
6.	Type of Structure	:	R.C.C. Framed Structure
7.	Number of Dwelling units in the building	:	4 <sup>th</sup> Floor is having 4 Flats
8.	Quality of Construction	:	Good





An ISO 9001 : 2015 Certified Company

10.	Maintenance of the Building	:	Good
11.	Facilities Available		
	Lift	:	1Lift
	Protected Water Supply	:	Municipal Water Supply
	Underground Sewerage	:	Connected to Municipal Sewerage System
	Car parking - Open / Covered	:	Stilt Parking
	Is Compound wall existing?	:	Yes
	Is pavement laid around the Building	:	Yes
III	Residential Flat		
1.	The floor in which the Flat is situated	5	4 <sup>th</sup> Floor
2.	Door No. of the Flat	:	Residential Flat No. 402
3.	Specifications of the Flat		
	Roof	:	R. C. C. Slab
	Flooring	:	Vitrified Tile Flooring
	Doors	:	Teak Wood Door frame with Solid flush door
	Windows	:	Powder coated Aluminum sliding windows with M. S. Grills
	Fittings		Concealed plumbing with C.P. fittings. Electrical wiring with concealed
	Finishing		Cement Plastering
4.	House Tax		
	Assessment No.	:	Details not available
	Tax paid in the name of	1/	Details not available
	Tax amount	:	Details not available
5.	Electricity Service connection No.	:	Details not available
	Meter Card is in the name of	÷	Details not available
6.	How is the maintenance of the Flat?		Good
7.	Sale Deed executed in the name of	:	<u>Name of Owner :</u> M/s. S.J. Developers <u>Name of Proposed Purchaser :</u> Shri. Nandlal Ravindra Patil & Smt. Purtata Nandlal Patil
8.	What is the undivided area of land as per Sale Deed?	:	Details not available
9.	What is the plinth area of the Flat?	:	Built Up Area in Sq. Ft. = 674.00 (Carpet Area + 10%)
10.	What is the floor space index (app.)	:	As per CIDCO norms





An ISO 9001 : 2015 Certified Company

11.	What is the Carpet area of the Flat?	:	Carpet Area in Sq. Ft. = 682.72 (Area As per actual site measurement) Carpet Area in Sq. Ft. = 573.00 Terrace & Balcony Area in Sq. Ft. = 110.00 Total Carpet Area i Sq. Ft. = 682.00 Carpet Area in Sq. Ft. = 613.00 (Area As Per Draft Agreement) Carpet Area in Sq. Ft. = 491.00 Enclosed Balcony Area in Sq. Ft. = 73.00 Cupboard Area in Sq. Ft. = 48.00 Total Carpet Area i Sq. Ft. = 613.00
12.	Is it Posh / I Class / Medium / Ordinary?	:	Middle Class
13.	Is it being used for Residential or Commercial purpose?		Residential Purpose
14.	Is it Owner-occupied or let out?	:	Vacant
15.	If rented, what is the monthly rent?	:	12,100/- (Expected rental income per month)
IV	MARKETABILITY		
1.	How is the marketability?	:	Good
2.	What are the factors favoring for an extra Potential Value?	:	Located in Developing Area
3.	Any negative factors are observed which affect the market value in general?	:	No
V	Rate		
1.	After analyzing the comparable sale instances, what is the composite rate for a similar Flat with same specifications in the adjoining locality? - (Along with details / reference of at - least two latest deals / transactions with respect to adjacent properties in the areas)	:	₹ 7831/- to ₹ 9667/- per Sq. Ft. on Carpet Area ₹ 7119/- to ₹ 8788/- per Sq. Ft. on Built Up Area
2.	Assuming it is a new construction, what is the adopted basic composite rate of the Flat under valuation after comparing with the specifications and other factors with the Flat under comparison (give details).	:	₹ 9,500/- per Sq. Ft. on Carpet Area
3.	Break – up for the rate	:	
	I. Building + Services	:	₹ 2,500/- per Sq. Ft.
	II. Land + others	:	₹ 7,000/- per Sq. Ft.
4.	Guideline rate obtained from the Registrar's Office for new property (an evidence thereof to be enclosed)	:	₹ 51,500/- per Sq. M. i.e. ₹ 4,785/- per Sq. Ft.
	Guideline rate(an evidence thereof to be enclosed)	:	N.A. Age of Property below 5 year





An ISO 9001 : 2015 Certified Company

5.	In case of variation of 20% or more in the valuation proposed by the Valuer and the Guideline value provided in the State Govt. notification or Income Tax Gazette justification on variation has to be given	:	It is a foregone conclusion that market value is always more than the RR price. As the RR Rates area Fixed by respective State Government for computing Stamp Duty / Rgstn. Fees. Thus the differs from place to place and Location, Amenities per se as evident from the fact than even RR Rates Decided by Government Differs.
VI	COMPOSITE RATE ADOPTED AFTER DEPRECIATION		
a	Depreciated building rate		
	Replacement cost of Flat with Services (v(3)i)	:	₹ 2,500/- per Sq. Ft.
	Age of the building	:	3 years
	Life of the building estimated		57 years Subject to proper, preventive periodic maintenance & structural repairs.
	Depreciation percentage assuming the salvage value as 10%	:	N.A. Age of Property below 5 year
	Depreciation Ratio of the building		-
b	Total composite rate arrived for Valuation		
	Depreciated building rate VI (a)	:	₹ 2,500/- per Sq. Ft.
	Rate for Land & other V (3) ii		₹ 7,000/- per Sq. Ft.
	Total Composite Rate	:	₹ 9,500/- per Sq. Ft.
	Remarks		As per Site Inspection, Actual Total Carpet Area - 682.00 Sq. Ft (including Dry Balcony Area, Balcony Area & Terrace Area) is more than Carpet Area 613.00 Sq. Ft. (including Enclosed Balcony Area, Cupboard Area) mentioned in the documents. We have considered area mentioned in the documents. Hence, to give proper weightage to the value of the property, higher rate i.e. 9,500.00 per Sq. Ft. on Carpet Area (After Depreciation) is considered.

#### **Details of Valuation:**

No.	Description	Qty.	Rate per unit (₹)	Estimated Value (₹)
1	Present value of the Flat	613.00 Sq. Ft.	9,500.00	58,23,500.00
2	Wardrobes			
3	Showcases			
4	Kitchen arrangements			
5	Superfine finish			
6	Interior Decorations			
7	Electricity deposits / electrical fittings, etc.			

Vastukala Consultants (I) Pvt. Ltd.



Since 1989



8	Extra collapsible gates / grill works, etc.	
9	Potential value, if any	
10	Others / Car Parking	
	Total value / Fair market value of the property	58,23,500.00
	Realizable value of the property	57,07,030.00
	Distress value of the property	46,58,800.00
	Insurable value of the property (674.30 X 2,500.00)	16,85,750.00
	Guideline value of the property (674.30 X 4,614.00)	31,11,220.00

## Justification for Price / Rate

The Market Value of the property is based on facts of markets discovered by us during our enquiries, however the government rate value in this case is less than the market value arrived by us. We are of the opinion that the value arrive by us will prove to be correct if an Auction of the subject property is carried out. As far as Market Value in Index II is concerned, it is not possible to comment on same, may be government rates are fixed by sampling during same point of time in part and whereas, Market values change every month.

In most of the cases the actual deal amount or Transaction value is not reflected in Index II because of various Market practices. As Valuer, we always try to give a value which is correct reflection of actual transaction value irrespective of any factors in market.

## Method of Valuation / Approach

The sales comparison approach uses the market data of sale prices to estimate the value of a real estate property. Property valuation in this method is done by comparing a property to other similar properties that have been recently sold. Comparable properties, also known as comparables, or comps, must share certain features with the property in question. Some of these include physical features such as square footage, number of rooms, condition, and age of the building; however, the most important factor is no doubt the location of the property. Adjustments are usually needed to account for differences as no two properties are exactly the same. To make proper adjustments when comparing properties, real estate appraisers must know the differences between the comparable properties and how to value these differences. The sales comparison approach is commonly used for Residential Flat, where there are typically many comparables available to analyze. As the property is a Residential Flat, we have adopted Sale Comparison Approach Method for the purpose of valuation . The Price for similar type of property in the nearby vicinity is in the range of ₹ 7,831/- to ₹ 9,667/- per Sq. Ft. on Carpet Area / ₹ 7,119/- to ₹ 8,788/- per Sq. Ft. on BuiltUp Area. Considering the rate with attached report , current market conditions , demand and supply position, Flat size, location, upswing in real estate prices , sustained demand for Residential Flat, all round development of Residential and Commercial application in the locality etc. We estimate ₹9,500.00 per Sq. Ft. on Carpet Area for valuation.

Impending threat of acquisition by government for road widening / publics service purposes, sub merging & applicability of CRZ provisions (Distance from sea-cost / tidal level must be incorporated) and their effect on	
Saleability	Good
Likely rental values in future	12,100/- (Expected rental income per month)

Vastukala Consultants (I) Pvt. Ltd.



Since 1989




Any likely income it may generate	Rental Income
7 try interv income it may generate	







## **Actual Site Photographs**





18.8

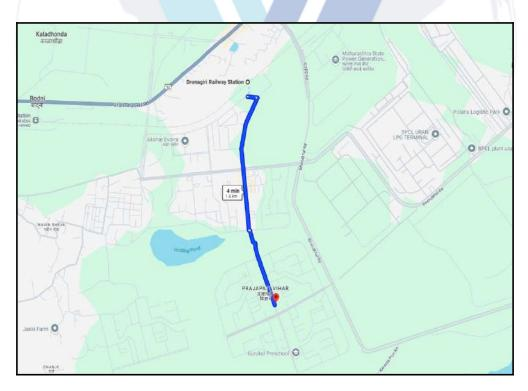




## Route Map of the property



Note: Red Place mark shows the exact location of the property



#### Longitude Latitude: 18°52'2.9"N 72°57'58.4"E

Note: The Blue line shows the route to site distance from nearest Railway Station (Dronagiri - 1.5 Km).



## **Ready Reckoner Rate**

		Government of Ma		amps elle	दणी व म् महाराष	द्राक वि ट्रशासन	101101		
		नोंदण	1	वेभाग, महाराष्ट्र रूय दर पत्रक	शासन				
	Home	Valuation Rules	User Manual			4	Close F		
Year 20242025 ~		9	Innual Sta	tement of Ra	tes			=	Language
	Selected District	रायगढ	~						
	Select Taluka	उरण (SEZ)	~						
	Select Village	मौजे : उरण		~					
	Search By	O Survey No   Location	n						
	Select उपरि	वेभाग	बुली जमीन	निवासी सदनिका	बॉफ्रीस	दुकाने	औद्योगिक	एकक (Rs./)	
	SurveyNo	4/52-द्रोणागिरी नोड,सेक्टर-52	14700	51500	54400	64400	54400	चौ. मीटर	
	SurveyNo	4/53-द्रोणागिरी नोड,सेक्टर-53	17600	54400	60000	67900	60000	चौ. मीटर	
	SurveyNo	4/54-द्रोणागिरी नोड,सेक्टर-54	15600	54100	58700	67000	58700	चौ, मीटर	
	SurveyNo	4/55-द्रोणागिरी नोड,सेक्टर-55	15800	54100	57000	67000	57000	चौ, मीटर	
	SurveyNo	5/56-द्रोणागिरी नोड,सेक्टर-56	12300	48000	52900	60000	52900	चौ. मीटर	
				<u>12 13 14 15 16 17</u>					

Stamp Duty Ready Reckoner Market Value Rate for Flat	51500			
Flat Located on 4 <sup>th</sup> Floor	-			
Stamp Duty Ready Reckoner Market Value Rate (After Increase/Decrease) (A)	51,500.00	Sq. Mtr.	4,785.00	Sq. Ft.
Stamp Duty Ready Reckoner Market value Rate for Land (B)	14700		Pa	
The difference between land rate and building rate(A-B=C)	36,800.00			
Percentage after Depreciation as per table(D)	5%		- 7/	
Rate to be adopted after considering depreciation [B + (C X D)]	49,660.00	Sq. Mtr.	4,614.00	Sq. Ft.

#### Multi-Storied building with Lift

For residential premises / commercial unit / office on above floor in multistoried building, the rate mentioned in the ready reckoner will be increased as under:

	Location of Flat / Commercial Unit in the building	Rate
a)	On Ground to 4 Floors	No increase for all floors from ground to 4 floors
b)	5 Floors to 10 Floors	Increase by 5% on units located between 5 to 10 floors
c)	11 Floors to 20 Floors	Increase by 10% on units located between 11 to 20 floors
d)	21 Floors to 30 Floors	Increase by 15% on units located between 21 to 30 floors
e)	31 Floors and above	Increase by 20% on units located on 31 and above floors

#### **Depreciation Percentage Table**

Completed Age of Building in Years	Value in percent	after depreciation
	R.C.C Structure / other Pukka Structure	Cessed Building, Half or Semi-Pukka Structure & Kaccha Structure.
0 to 2 Years	100%	100%
Above 2 & up to 5 Years	95%	95%

Vastukala Consultants (I) Pvt. Ltd.



Since 1989



Above 5 Years	After initial 5 year for every year 1%	After initial 5 year for every year 1.5%
	depreciation is to be considered. However	depreciation is to be considered. However
	maximum deduction available as per this shall	maximum deduction available as per this shall
	be 70% of Market Value rate	be 85% of Market Value rate



Vastukala Consultants (I) Pvt. Ltd.

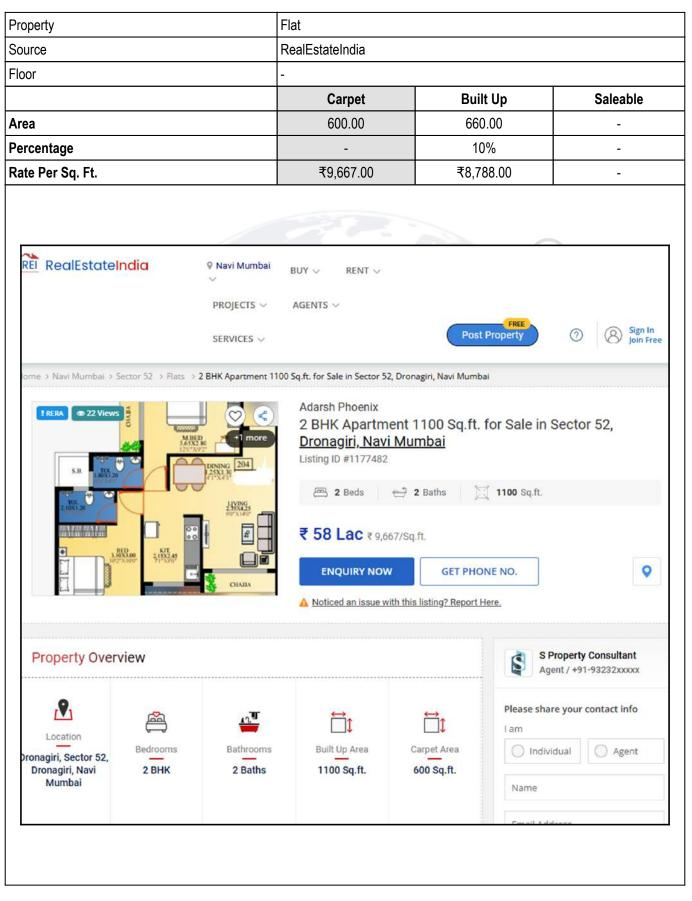
An ISO 9001 : 2015 Certified Company



Since 1989



## **Price Indicators**



Vastukala Consultants (I) Pvt. Ltd.

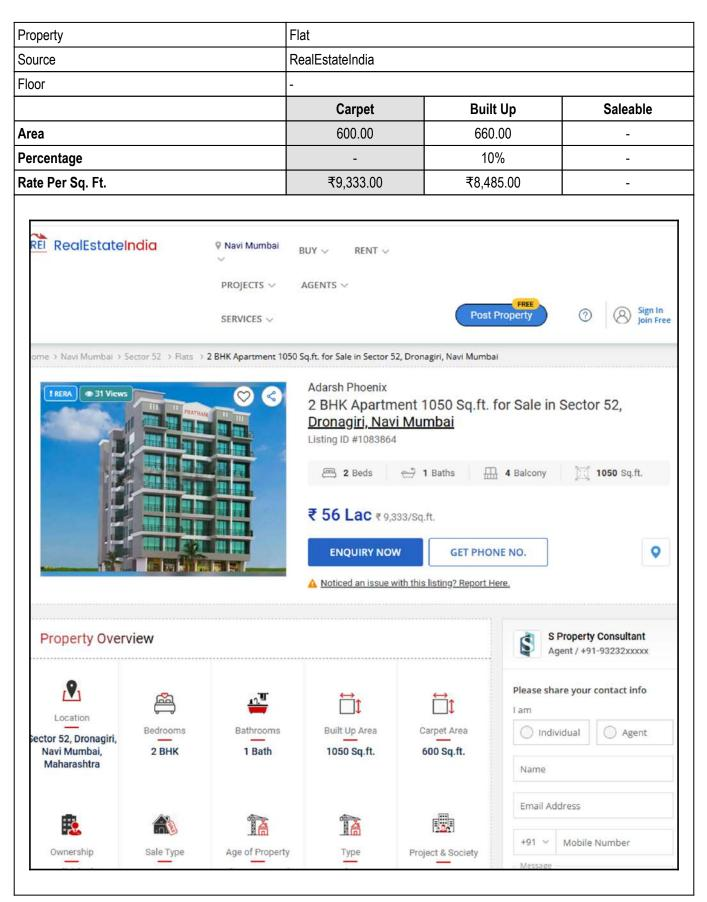
An ISO 9001: 2015 Certified Company



Since 1989



## **Price Indicators**





Since 1989



An ISO 9001: 2015 Certified Company

## Sale Instances

Property		Flat		
Source		Index no.2		
Floor		-		
		Carpet	Built Up	Saleable
Area		613.00	674.30	-
Percentage		-	10%	
•		Ŧ7 000 00		
Rate Per Sq. Ft.		₹7,830.00	₹7,118.00	-
Г				
	11/12/24, 1:06 PM	igr_4281		51
	4281464 28-01-2024 Note:-Generated Through eSearch Module,For original report please contact concern SRO office.	-	दुय्यम निबंधक : दु.नि. उरण दस्त क्रमांक : 4281/2022 नोदंणी : Regn:63m	
	1	गावाचे नाव : उरण		
	(1)विलेखाचा प्रकार	करारनामा		8
	(2)मोबदला	4800000		
	(3) बाजारभाव(भाडेपटटयाच्या	3317068.65		
l.	बाबतितपटटाकार आकारणी देतो की पटटेदार ते नमुद करावे)			
	(4) भू.मापन,पोटहिस्सा व घरक्रमांक(असल्यास)	1) पालिकेचे नावः रायगडइतर वर्णन :, इत प्रती चौ मी सदनिका क्र.603, सहावा मजल 52,द्रोणागिरी,ता.उरण,जि.रायगड क्षेत्र 43 चौ.मी.एनक्लोज बाल्कनी + 4.500 चौ.मी. SECTOR NUMBER : 52 ; ) )	11,शालोम आर्केड,प्लॉट क्र.85,सेक्टर .600 चौ.मी.कारपेट + 8.882	
	(5) क्षेत्रफळ	43.600 चौ.मीटर		
	(6)आकारणी किंवा जुडी देण्यात असेल तेव्हा.			1
	(७) दस्तऐवज करुन देणा-या/लिहून ठेवणा-या पक्षकाराचे नाव किंवा दिवाणी ऱ्यायालयाचा हुकुमनामा किंवा आदेश असल्यास,प्रतिवादिचे नाव व पत्ता.	<ol> <li>नाव:-मे. एस.जे. ठेव्हलपर्स तर्फ प्रो.प्रा. जेकब च इमारतीचे नाव: ठी-४४१, वाशी प्लाझा, प्लॉट क्र.८० नं: -, महाराष्ट्र, ठाणे. पिन कोड:-400703 पॅन नं:-A</li> </ol>	८१, से.१७, वाशी, नवी मुंबई, ब्लॉक नं: -, रोड	/
	(४)दस्तऐवज करून घेणाऱ्या पक्षकाराचे व किंवा दिवाणी न्यायालयाचा हुकुमनामा किंवा आदेश असल्यास,प्रतिवादिचे नाव व पत्ता	1): नाव:-महेश्व विठ्ठलदास लाईन्सवाला वय:-82; पत्ता:-प्लॉट नं: -, माळा नं: -, इमारतीचे नाव: सदनिका क ६०२, लॅंडमार्क सी.एच.एस., प्लॉट क.डी /२, से.१२, खारघर, ता.पनवेल, जि रायगड ब्लॉक नं: -, रोड नं: -, महाराष्ट्र, प्राईपाह:(ः). पिन कोड:-410210 पॅन नं:-AAZPL4943Q 2): नाव:-निर्मला महेश लाईन्सवाला वय:-75; पत्ता:-प्लॉट नं: -, माळा नं: -, इमारतीचे नाव: सदनिका क्र.६०२, लॅंडमार्क सी.एच.एस., प्लॉट क.डी /२, से.१२, खारघर, ता.पनवेल, जि रायगड ब्लॉक नं: -, रोड नं: -, महाराष्ट्र, प्राईपाह:(ः). पिन कोड:-410210 पॅन नं:-AAZPL3128P 3): नाव:-इशिता अमित लाईन्सवाला वय:-19; पत्ता:-प्लॉट नं: -, माळा नं: -, इमारतीचे नाव: सदनिका क्र.६०२, लॅंडमार्क सी.एच.एस., प्लॉट क.डी /२, से.१२, खारघर, ता.पनवेल, जि रायगड ब्लॉक नं: -, रोड नं: -, महाराष्ट्र, प्राईपाह:(ः). पिन कोड:-410210 पॅन नं:-AAXPL3128P 3): नाव:-इशिता अमित लाईन्सवाला - वय:-19; पत्ता:-प्लॉट नं: न, माळा नं: -, इमारतीचे नाव: सदनिका क्र.६०२, लॅंडमार्क सार्थ, प्राइ क्र.डी /२, से.१२, खारघर, ता.पनवेल, जि रायगड		
	(9) दस्तऐवज करुन दिल्याचा दिनांक	21/12/2022		
	(10)दस्त नोंदणी केल्याचा दिनांक	21/12/2022		
	(11)अनुक्रमांक,खंड व पृष्ठ	4281/2022		
	(12)बाजारभावाप्रमाणे मुद्रांक शुल्क	288000		
	(13)बाजारभावाप्रमाणे नोंदणी शुल्क	30000		
	(14) शेरा			
	मुल्यांकनासाठी विचारात घेतलेला तपश्रील:-:			
	मुद्रांक शुल्क आकारताना निवडलेला अनुच्छेद :- :	(ii) within the limits of any Municipal Cantonment Area annexed to it, or any Mumbai Metropolitan Region Develo Urban area not mentioned in sub claus	y rural area within the limits of the pment Authority or any other	
	II https://api.real-value.co.in:5001/lgrSearch/85b5e	a0e43a9642b7a3dbb63	1	/2



Since 1989



An ISO 9001 : 2015 Certified Company

## Sale Instances

Property		Flat			
Source		Index no.2	Index no.2		
Floor		-			
		Carpet	Built Up	Saleable	
Area		483.00	531.30	-	
Percentage		-	10%	-	
Rate Per Sq. Ft		₹8,282.00	₹7,529.00		
	•	(0,202.00	(1,020.00		
	11/14/24, 11:58 AM	pigr_10	090		
	1090464	सूची क्र.2	दुव्यम निबंधक : दु.नि. उरण		
	28-01-2024	· · · · ·	दस्त क्रमांक : 1090/2022		
	Note:-Generated Through eSearch Module,For original report please		नोदणी :		
	contact concern SRO office.		Regn:63m		
		गावाचे नाव: उरण			
	(1)विलेखाचा प्रकार	करारनामा			
	(2)मोबदला	4450000			
	(3) बाजारभाव(भाडेपटटयाच्या बाब्तितपट्टाकार आकारणी देतो की	2774096.325			
	पटटेदार ते नमुद करावे)	0.2		_	
	(4) भू-मापन, पोटहिस्सा व घरक्रमांक(असल्यास)	1) पालिकेचे नाव:रायगडइतर वर्णन :, इतर माहिती: विभाग 4/52 दर 42900/- प्रती चौ.मी. सदनिका क्र.604,सहावा मजला,शालोम आर्केड,प्लॉट क्र.85,सेक्टर 52,द्रोणागिरी,ता.उरण,जि.रायगड क्षेत्र 44.912 चौ.मी.कारपेट + 9.932 चौ.मी.एनक्लोज बाल्कनी + 2.250 चौ.मी.सी.बी( ( Plot Number : 85 ; SECTOR NUMBER : 52 ; ) )		टर	
	(5) क्षेत्रफळ	44.912 चौ.मीटर			
	(6)आकारणी किंवा जुडी देण्यात असेल तेव्हा.				
	(७) दस्तऐवज करुन देणा-या/लिहून ठेवणा-या पक्षकाराचे नाव किंवा दिवाणी न्यायालयाचा हुकुमनामा किंवा आदेश असल्यास,प्रतिवादिचे नाव व पत्ता.	1): नावः-मे. एस.जे. डेव्हलपर्स तर्फे प्रो.प्रा. जेकब जॉर्ज वयः-62 पत्ताः-प्लॉट नं: -, माळा नं: -, इमारतीचे नावः डी-४४१, वाशी प्लाझा, प्लॉट क्र.८०/८१, से.१७, वाशी, नवी मुंबई, ब्लॉक नं: -, रोड नं: -, महाराष्ट्र, ठाणे. पिन कोठ:-400703 पॅन नं:-ABIPG3198C			
	(8)दस्तऐवज करुन घेणा-या पक्षकाराचे व किंवा दिवाणी न्यायालयाचा हुकुमनामा किंवा आदेश असल्यास,प्रतिवादिचे नाव व पत्ता	<ol> <li>नाव:-ज्योती कमळाकर भोईर वय वियान हौसिंग सोसायटी, प्लॉट क्र १, से.४। महाराष्ट्र, राईगाऱ्-(ं:). पिन कोड:-40070</li> </ol>			
	(9) दस्तऐवज करुन दिल्याचा दिनांक	30/03/2022			
	(10)दस्त नोंदणी केल्पाच <mark>ा</mark> दिनांक	30/03/2022			
	(11)अनुक्रमांक,खंड व <mark>पृष्ठ</mark>	1090/2022			
	(12)बाजारभावाप्रमाणे मुद्रांक शुल्क	267000			
	(13)बाजारभावाप्रमाणे नोंदणी शुल्क	30000			
	(14)शेरा				
	मुल्यांकनासाठी विचारात घेतलेला तपशील:				
	मुद्रांक शुल्क आकारताना निवडलेला अनुच्छेद :- :	(i) within the limits of any Mur area annexed to it.	nicipal Corporation or any Cantonment	6	



Since 1989



An ISO 9001 : 2015 Certified Company

As a result of my appraisal and analysis, it is my considered opinion that the value of the above property in the prevailing condition with aforesaid specifications is ₹58,23,500.00 (Rupees Fifty Eight Lakh Twenty Three Thousand Five Hundred Only) .The Realizable Value of the above property is ₹57,07,030.00 (Rupees Fifty Seven Lakh Seven Thousand Thirty Only). The Distress Value is ₹46,58,800.00 (Rupees Forty Six Lakh Fifty Eight Thousand Eight Hundred Only).

Place : Mumbai Date : 14.11.2024

For VASTUKALA CONSULTANTS (I) PVT. LTD.

Director	Auth. S	ign.		
Manoj Chalikwar				TM)
Govt. Reg. Valuer				
Chartered Engineer (India)	6-2			
Reg. No. IBBI/RV/07/2018/103				
State Bank of India Empanelme	ent No.: SME/TCC/38/IB	BI/3		
The undersigned has inspecte	d the property detailed i	in the Valuation Rec	oort dated	
on				rket value of the property is
₹				incervatide of the property is
	(only).			1
Date				
			Signature	
		(Na	me & Designation of the l	
Countersigned				
(BRANCH MANAGER)				
Enclosures				
			1	

Declaration-cum-undertaking from the valuer (Annexure-IV)	Attached
Model code of conduct for valuer - (Annexure V)	Attached



Since 1989



### (Annexure-IV)

### DECLARATION-CUM-UNDERTAKING

- I, Manoj Chalikwar do hereby solemnly affirm and state that:
  - a. I am a citizen of India.
  - b. I will not undertake valuation of any assets in which I have a direct or indirect interest or become so interested at any time during a period of three years prior to my appointment as valuer or three years after the valuation of assets was conducted by me.
  - c. The information furnished in my valuation report dated 14.11.2024 is true and correct to the best of my knowledge and belief and I have made an impartial and true valuation of the property.
  - d. My engineer Nitin Virkar has personally inspected the property on 13.11.2024. The work is not sub contracted to any other valuer and carried out by myself.
  - e. Valuation report is submitted in the format as prescribed by the bank.
  - f. I have not been depanelled / delisted by any other bank and in case any such depanelment by other banks during my empanelment with you, I will inform you within 3 days of such depanelment.
  - g. I have not been removed / dismissed from service / employment earlier.
  - h. I have not been convicted of any offence and sentenced to a term of imprisonment
  - i. I have not been found guilty of misconduct in my professional capacity.
  - j. I have not been declared to be unsound mind
  - k. I am not an undischarged bankrupt, or has not applied to be adjudicated as a bankrupt;
  - I. I am not an undischarged insolvent.
  - m. I have not been levied a penalty under section 271J of Income-tax Act, 1961 (43 of 1961) and time limit for filing appeal before Commissioner of Income-tax (Appeals) or Income-tax Appellate Tribunal, as the case may be has expired, or such penalty has been confirmed by Income-tax Appellate Tribunal, and five years have not elapsed after levy of such penalty
  - n. I have not been convicted of an offence connected with any proceeding under the Income Tax Act 1961, Wealth Tax Act 1957 or Gift Tax Act 1958 and
  - o. My PAN Card number as applicable is AERPC9086P

Since 1989

- p. I undertake to keep you informed of any events or happenings which would make me ineligible for empanelment as a valuer
- q. I have not concealed or suppressed any material information, facts and records and I have made a complete and full disclosure

Vastukala Consultants (I) Pvt.





- r. I have read the Handbook on Policy, Standards and procedure for Real Estate Valuation, 2011 of the IBA and this report is in conformity to the 'Standards' enshrined for valuation in the Part - B of the above handbook to the best of my ability.
- s. I have read the International Valuation Standards (IVS) and the report submitted to the Bank for the respective asset class is in conformity to the 'Standards' as enshrined for valuation in the IVS in 'General Standards' and 'Asset Standards' as applicable. The valuation report is submitted in the prescribed format of the bank.
- t. I abide by the Model Code of Conduct for empanelment of valuer in the Bank. (Annexure V A signed copy of same to be taken and kept along with this declaration)
- u. My CIBIL Score and credit worthiness is as per Bank's guidelines.
- v. I am a Valuer, who is competent to sign this valuation report.
- w. I will undertake the valuation work on receipt of Letter of Engagement generated from the system (i.e. LLMS / LOS) only.
- x. Further, I hereby provide the following information.





No.	Particulars	Valuer comment
1	background information of the asset being valued;	The property under consideration is being purchased by Shri. Nandlal Ravindra Patil & Smt. Purtata Nandlal Patil from M/s. S.J. Developers vide Draft Agreement dated Invalid date.
2	purpose of valuation and appointing authority	As per the request from State Bank of India, RACPC Sion to assess Fair Market Value value of the property for Housing Loan purpose
3	identity of the valuer and any other experts involved in the valuation;	Manoj Chalikwar - Regd. Valuer Nitin Virkar - Valuation Engineer Vinita Surve - Technical Manager Bhavika chavan - Technical Officer
4	disclosure of valuer interest or conflict, if any;	We have no interest, either direct or indirect, in the property valued. Further to state that we do not have relation or any connection with property owner / applicant directly or indirectly. Further to state that we are an independent Valuer and in no way related to property owner / applicant
5	date of appointment, valuation date and date of report;	Date of Appointment - 11.11.2024 Valuation Date - 14.11.2024 Date of Report - 14.11.2024
6	inspections and/or investigations undertaken;	Physical Inspection done on - 13.11.2024
7	nature and sources of the information used or relied upon;	Market Survey at the time of site visit Ready Reckoner rates / Circle rates Online search for Registered Transactions Online Price Indicators on real estate portals Enquiries with Real estate consultants Existing data of Valuation assignments carried out by us
8	Procedures adopted in carrying out the valuation and valuation standards followed;	Sales Comparative Method
9	restrictions on use of the report, if any;	This valuation is for the use of the party to whom it is addressed and for no other purpose. No responsibility is accepted to any third party who may use or rely on the whole or any part of this valuation. The valuer has no pecuniary interest that would conflict with the proper valuation of the property.
10	major factors that were taken into account during the valuation;	current market conditions, demand and supply position, Residential Flat size, location, upswing in real estate prices, sustained demand for Residential Flat, all round development of commercial and Commercial application in the locality etc.
11	major factors that were not taken into account during the valuation;	-
12	Caveats, limitations and disclaimers to the extent they explain or elucidate the limitations faced by valuer, which shall not be for the purpose of limiting his responsibility for the valuation report.	Attached





An ISO 9001 : 2015 Certified Company

### Assumptions, Disclaimers, Limitations & Qualifications

#### Value Subject to Change

The subject appraisal exercise is based on prevailing market dynamics as on **14th November 2024** and does not take into account any unforeseeable developments which could impact the same in the future.

#### **Our Investigations**

We are not engaged to carry out all possible investigations in relation to the subject property. Where in our report we identify certain limitations to our investigations, this is to enable the reliant party to instruct further investigations where considered appropriate or where we recommend as necessary prior to reliance. Mumbai (VCIPL) is not liable for any loss occasioned by a decision not to conduct further investigations.

#### Assumptions

Assumptions are a necessary part of undertaking valuations. Vastukala Consultants India Pvt. Ltd. adopts assumptions for the purpose of providing valuation advice because some matters are not capable of accurate calculations or fall outside the scope of our expertise, or out instructions. The reliant party accepts that the valuation contains certain specific assumptions and acknowledge and accept the risk of that if any of the assumptions adopted in the valuation are incorrect, then this may have an effect on the valuation.

#### Information Supplied by Others

The appraisal is based on the information provided by the client. The same has been assumed to be correct and has been used for appraisal exercise. Where it is stated in the report that another party has supplied information to VCIPL, this information is believed to be reliable but VCIPL can accept no responsibility if this should prove not to be so.

#### **Future Matters**

To the extent that the valuation includes any statement as to a future matter, that statement is provided as an estimate and/or opinion based on the information known to VCIPL at the date of this document. VCIPL does not warrant that such statements are accurate or correct.

#### Map and Plans

Any sketch, plan or map in this report is included to assist the reader while visualising the property and assume no responsibility in connection with such matters.

#### Site Details

Based on inputs received from Client's representative and site visit conducted, we understand that the subject property is Residential Flat, admeasuring 613.00 Sq. Ft. Carpet Area in the name of M/s. S.J. Developers. Name of Proposed Purchaser is Shri. Nandlal Ravindra Patil & Smt. Purtata Nandlal Patil.Further, VCIPL has assumed that the subject property is free from any encroachment and is available as on the date of the appraisal.

Vastukala Consultants (I)

#### **Property Title**



Since 1989



Based on our discussion with the Client, we understand that the subject property is owned by **M/s. S.J. Developers.** Name of Proposed Purchaser is **Shri. Nandlal Ravindra Patil & Smt. Purtata Nandlal Patil.**For the purpose of this appraisal exercise, we have assumed that the subject property has a clear title and is free from any encumbrances, disputes and claims. VCIPL has made no further enquiries with the relevant local authorities in this regard and does not certify the property as having a clear and marketable title. Further, no legal advice regarding the title and ownership of the subject property has been obtained for the purpose of this appraisal exercise. It has been assumed that the title deeds are clear and marketable.

#### **Environmental Conditions**

We have assumed that the subject property is not contaminated and is not adversely affected by any existing or proposed environmental law and any processes which are carried out on the property are regulated by environmental legislation and are properly licensed by the appropriate authorities.

#### Area

Based on the information provided by the Client's representative, we understand that the Residential Flat, admeasuring 613.00 Sq. Ft. Carpet Area.

#### **Condition & Repair**

In the absence of any information to the contrary, we have assumed that there are no abnormal ground conditions, nor archaeological remains present which might adversely affect the current or future occupation, development or value of the property. The property is free from rat, infestation, structural or latent defect. No currently known deleterious or hazardous materials or suspect techniques will be used in the construction of or subsequent alteration or additions to the property and comments made in the property details do not purport to express an opinion about, or advise upon, the condition of uninspected parts and should not be taken as making an implied representation or statement about such parts.

#### Valuation Methodology

For the purpose of this valuation exercise, the valuation methodology used is Direct Comparison Approach Method and proposed Highest and Best Use model is used for analysing development potential.

The Direct Comparison Approach involves a comparison of the property being valued to similar properties that have actually been sold in arms - length transactions or are offered for sale. This approach demonstrates what buyers have historically been willing to pay (and sellers willing to accept) for similar properties in an open and competitive market and is particularly useful in estimating the value of the Flat and properties that are typically traded on a unit basis.

In case of inadequate recent transaction activity in the subject micro-market, the appraiser would collate details of older transactions. Subsequently, the appraiser would analyse rental / capital value trends in the subject micro-market in order to calculate the percentage increase / decrease in values since the date of the identified transactions. This percentage would then be adopted to project the current value of the same.

Where reliance has been placed upon external sources of information in applying the valuation methodologies, unless otherwise specifically instructed by Client and/or stated in the valuation, VCIPL has not independently verified that information and VCIPL does not advise nor accept it as reliable. The person or entity to whom the report is addressed acknowledges and accepts the risk that if any of the unverified information in the valuation is incorrect, then this may have an effect on the

Vastukala Consultants (I) Pvt. L



Since 1989



valuation.

#### Not a Structural Survey

We state that this is a valuation report and not a structural survey.

#### Other

All measurements, areas and ages quoted in our report are approximate.

#### Legal

We have not made any allowances with respect to any existing or proposed local legislation relating to taxation on realization of the sale value of the subject property. VCIPL is not required to give testimony or to appear in court by reason of this appraisal report, with reference to the property in question, unless arrangement has been made thereof. Further, no legal advice on any aspects has been obtained for the purpose of this appraisal exercise.

#### **Property specific assumptions**

Based on inputs received from the client and site visit conducted, we understand that the subject property is Residential Flat, admeasuring 613.00 Sq. Ft. Carpet Area.

### ASSUMPTIONS, CAVEATS, LIMITATION AND DISCLAIMERS

- 1. We assume no responsibility for matters of legal nature affecting the property appraised or the title thereto, nor do we render our opinion as to the title, which is assumed to be good and marketable.
- 2. The property is valued as though under responsible ownership.
- 3. It is assumed that the property is free of liens and encumbrances
- 4. It is assumed that there are no hidden or unapparent conditions of the subsoil or structure that would render it more or less valuable. No responsibility is assumed for such conditions or for engineering that might be required to discover such factors.
- 5. There is no direct/ indirect interest in the property valued.

Since 1989

Vastukala Consultants

The rates for valuation of the property are in accordance with the Govt. approved rates and prevailing market rates.





#### (Annexure-V)

### MODEL CODE OF CONDUCT FOR VALUERS

#### **Integrity and Fairness**

- 1. A valuer shall, in the conduct of his/its business, follow high standards of integrity and fairness in all his/its dealings with his/its clients and other valuers.
- 2. A valuer shall maintain integrity by being honest, straightforward, and forthright in all professional relationships.
- 3. A valuer shall endeavour to ensure that he/it provides true and adequate information and shall not misrepresent any facts or situations.
- 4. A valuer shall refrain from being involved in any action that would bring disrepute to the profession.
- 5. A valuer shall keep public interest foremost while delivering his services.

#### **Professional Competence and Due Care**

- 6. A valuer shall render at all times high standards of service, exercise due diligence, ensure proper care and exercise independent professional judgment.
- 7. A valuer shall carry out professional services in accordance with the relevant technical and professional standards that may be specified from time to time.
- 8. A valuer shall continuously maintain professional knowledge and skill to provide competent professional service based on up-to-date developments in practice, prevailing regulations / guidelines and techniques.
- 9. In the preparation of a valuation report, the valuer shall not disclaim liability for his/its expertise or deny his/its duty of care, except to the extent that the assumptions are based on statements of fact provided by the company or its auditors or consultants or information available in public domain and not generated by the valuer.
- 10. A valuer shall not carry out any instruction of the client insofar as they are incompatible with the requirements of integrity, objectivity and independence.
- 11. A valuer shall clearly state to his client the services that he would be competent to provide and the services for which he would be relying on other valuers or professionals or for which the client can have a separate arrangement with other valuers.

#### Independence and Disclosure of Interest

Since 1989

- 12. A valuer shall act with objectivity in his/its professional dealings by ensuring that his/its decisions are made without the presence of any bias, conflict of interest, coercion, or undue influence of any party, whether directly connected to the valuation assignment or not.
- 13. A valuer shall not take up an assignment if he/it or any of his/its relatives or associates is not independent in terms of association to the company.

Vastukala Consultants (I)





- 14. A valuer shall maintain complete independence in his/its professional relationships and shall conduct the valuation independent of external influences.
- 15. A valuer shall wherever necessary disclose to the clients, possible sources of conflicts of duties and interests, while providing unbiased services
- 16. A valuer shall not deal in securities of any subject company after any time when he/it first becomes aware of the possibility of his / its association with the valuation, and in accordance with the Securities and Exchange Board of India (Prohibition of Insider Trading)Regulations,2015 or till the time the valuation report becomes public, whichever is earlier.
- 17. A valuer shall not indulge in 'mandate snatching' or offering 'convenience valuations' in order to cater to a company or client's needs.
- 18. As an independent valuer, the valuer shall not charge success fee.
- 19. In any fairness opinion or independent expert opinion submitted by a valuer, if there has been a prior engagement in an unconnected transaction, the valuer shall declare the association with the company during the last five years.

#### Confidentiality

20. A valuer shall not use or divulge to other clients orany other party any confidential information about the subject company, which has come to his / itsknowledge without proper and specific authority or unless there is a legal or professional right or duty to disclose.

#### Information Management

- 21. A valuer shall ensure that he/ it maintains written contemporaneous records for any decision taken, the reasons for taking the decision, and the information and evidence in support of such decision. This shall be maintained so as to sufficiently enable a reasonable person to take a view on the appropriateness of his /its decisions and actions.
- 22. A valuer shall appear, co-operate and be available for inspections and investigations carried out by the authority, any person authorised by the authority, the registered valuers organisation with which he/it is registered or any other statutory regulatory body.
- 23. A valuer shall provide all information and records as may be required by the authority, the Tribunal, Appellate Tribunal, the registered valuers organisation with which he/it is registered, or any other statutory regulatorybody.
- 24. A valuer while respecting the confidentiality of information acquired during the course of performing professional services, shall maintain proper working papers for a period of three years or such longer period as required in its contract for a specific valuation, for production before a regulatory authority or for a peer review. In the event of a pending case before the Tribunal or Appellate Tribunal, the record shall be maintained till the disposal of the case.

Vastukala Consultants (I)



Since 1989



#### Gifts and hospitality:

- 25. A valuer or his / its relative shall not accept gifts or hospitality which undermines or affects his independence as a valuer.Explanation: For the purposes of this code the term 'relative' shall have the same meaning as defined in clause (77) of Section 2 of the Companies Act, 2013 (18 of 2013).
- 26. valuer shall not offer gifts or hospitality or a financial or any other advantage to a public servant or any other person with a view to obtain or retain work for himself / itself, or to obtain or retain an advantage in the conduct of profession for himself / itself.

#### **Remuneration and Costs.**

- 27. A valuer shall provide services for remuneration which is charged in a transparent manner, is a reasonable reflection of the work necessarily and properly undertaken, and is not inconsistent with the applicable rules.
- 28. A valuer shall not accept any fees or charges otherthan those which are disclosed in a written contract with the person to whom he would be rendering service.

#### Occupation, employability and restrictions

- 29. A valuer shall refrain from accepting too many assignments, if he/it is unlikely to be able to devote adequate time to each of his/ its assignments.
- 30. A valuer shall not conduct business which in the opinion of the authority or the registered valuer organisation discredits the profession.

#### Miscellaneous

- 31. A valuer shall refrain from undertaking to review the work of another valuer of the same client except under written orders from the bank or housing finance institutions and with knowledge of the concerned valuer.
- 32. A valuer shall follow this code as amended or revised from time to time.

### For VASTUKALA CONSULTANTS (I) PVT. LTD.

### Director

Auth. Sign.

Vastukala Consultants (I) Pvt.

Manoj Chalikwar Govt. Reg. Valuer Chartered Engineer (India) Reg. No. IBBI/RV/07/2018/10366 State Bank of India Empanelment No.: SME/TCC/38/IBBI/3

Since 1989



