

Vastukala Consultants (I) Pvt. Ltd.

Valuation Report of the Immovable Property



Details of the property under consideration:

Name of Owner: Mr. Akshay Goraksha Randhe & Mr. Vinay Goraksha Randhe

Commercial Shop No. 8, Ground Floor, Wing - B, **"Sai Prasad Bhavan Co-op. Hsg. Soc. Ltd."**, Opp. Chetana High School , New/Current Survey No. 61/2, 61/3 & 61/11, Shree Malang Road, Gaodevi Cross Road, Village - Tisgaon, Taluka - Kalyan, District - Thane, Kalyan (East), PIN Code – 421 306, State - Maharashtra, India.

Latitude Longitude: 19°13'14.3"N 73°7'43.1"E

Intended User:

Cosmos Bank Kalyan Khadakpada Branch

Ground floor, Shiv Villa Apt. Opp. gagangiri Soc. Sai Chowk, Khadakpada Kalyan West 421301



Thane: 101, 1st Floor, Beth Shalom, Near Civil Hospital, Thane (W) - 400601, (M.S),INDIA Email :thane@vastukala.co.in | Tel : 80978 82976 / 90216 05621

Our Pan India Presence at:

Nanded
 ↑ Thane
 ↑ Ahmedabad
 ↑ Delhi NCR
 ↑ Mumbai
 ↑ Nashik
 ↑ Rajkot
 ↑ Raipur
 ↑ Aurangabad
 ↑ Pune
 ↑ Indore
 ↑ Jaipur

Regd. Office

B1-001, U/B Floor, BOOMERANG, Chandivali Farm Road, Powai, Andheri East, **Mumbai**:-400072, (M.S), India

+91 2247495919

mumbai@vastukala.co.in

www.vastukala.co.in



Vastukala Consultants (I) Pvt. Ltd.

Page 2 of 19

Vastu/Thane/09/2024/011230/2308245 19/19-251-PSVS Date: 19.09.2024

VALUATION OPINION REPORT

This is to certify that the property bearing Commercial Shop No. 8, Ground Floor, Wing - B, **"Sai Prasad Bhavan Co-op. Hsg. Soc. Ltd."**, Opp. Chetana High School , New/Current Survey No. 61/2, 61/3 & 61/11, Shree Malang Road, Gaodevi Cross Road, Village - Tisgaon, Taluka - Kalyan, District - Thane, Kalyan (East), PIN Code – 421 306, State - Maharashtra, India belongs to **Mr. Akshay Goraksha Randhe & Mr. Vinay Goraksha Randhe** .

Boundaries of the property

North : Gav Devi Mandir Road

South : Internal Road

East : Shanti Kunj Apartment

West : Sai Vinayak Darshan

Considering various parameters recorded, existing economic scenario, and the information that is available with reference to the development of neighbourhood and method selected for valuation, we are of the opinion that, the property premises can be assessed for this particular purpose at ₹ 55,46,875.00 (Rupees Fifty Five Lakhs Forty Six Thousands Eight Hundred And Seventy Five Only).

The valuation of the property is based on the documents produced by the concern. Legal aspects have not been taken into considerations while preparing this report.

Hence certified

For VASTUKALA CONSULTANTS (I) PVT. LTD.

Director Auth. Sign.



Manoj Chalikwar

Govt. Reg. Valuer Chartered Engineer (India) Reg. No. IBBI/RV/07/2018/10366

Cosmos Bank Empanelment No.: HO/CREDIT/67/ 2019-20

Encl.: Valuation report



Thane: 101, 1st Floor, Beth Shalom, Near Civil Hospital, Thane (W) - 400601, (M.S),INDIA Email :thane@vastukala.co.in | Tel : 80978 82976 / 90216 05621

Our Pan India Presence at:

Regd. Office

B1-001, U/B Floor, BOOMERANG, Chandivali Farm Road, Powai, Andheri East, **Mumbai**:-400072, (M.S), India

+91 2247495919

mumbai@vastukala.co.in
www.vastukala.co.in

Commercial Shop No. 8, Ground Floor, Wing - B, "Sai Prasad Bhavan Co-op. Hsg. Soc. Ltd.", Opp. Chetana High School, New/Current Survey No. 61/2, 61/3 & 61/11, Shree Malang Road, Gaodevi Cross Road, Village - Tisgaon, Taluka - Kalyan, District - Thane, Kalyan (East), PIN Code – 421 306, State - Maharashtra, India

Form 0-1 (See Rule 8 D)

REPORT OF VALUATION OF IMMOVABLE PROPERTY (OTHER THAN AGRICULTURAL LANDS, PLANTATIONS, FORESTS, MINES AND QUARRIES)

GENERAL:

1	Purpose for which the valuation is made	To assess Fair Market Value as on 19.09.2024 for Housing Loan Purpose.		
1	Date of inspection	17.09.2024		
3	Name of the owner / owners	Mr. Akshay Goraksha Randhe & Mr. Vinay Goraksha Randhe		
4	If the property is under joint ownership / co-ownership, share of each such owner. Are the shares undivided?	Joint Ownership Details of ownership share is not available		
5	Brief description of the property	Address: Commercial Shop No. 8, Ground Floor, Wing - B, "Sai Prasad Bhavan Co-op. Hsg. Soc. Ltd.", Opp. Chetana High School , New/Current Survey No. 61/2, 61/3 & 61/11, Shree Malang Road, Gaodevi Cross Road, Village - Tisgaon, Taluka - Kalyan, District - Thane, Kalyan (East), PIN Code – 421 306, State - Maharashtra, India. Contact Person: Mr. Akshay Goraksha Randhe (Owner) Contact No. 8108150523		
6	Location, Street, ward no	Shree Malang Road Village - Tisgaon, District - Thane		
7	Survey / Plot No. of land	Village - Tisgaon New Survey No - 61/2, 61/3 & 61/11		
8	Is the property situated in residential/ commercial/ mixed area/ Residential area?	Commercial Area		
9	Classification of locality-high class/ middle class/poor class	Middle Class		
10	Proximity to civic amenities like schools, Hospitals, Units, market, cinemas etc.	All the amenities are available in the vicinity		
11	Means and proximity to surface communication by which the locality is served	Served by Buses, Taxies, Auto and Private Cars		
	LAND			
12	Area of Unit supported by documentary proof. Shape, dimension and physical features	Carpet Area in Sq. Ft. = 287.00 (Area as per Site measurement)		
		Built Up Area in Sq. Ft. = 355.00 (Area As Per Agreement for sale)		



Valuers & Appraisers
Architects & Interior Designers (1)
For Consultants
Lander's Engineer (8)
My 2010 PT (2)

Roads, Streets or lanes on which the land is abutting	Village - Tisgaon, Taluka - Kalyan, District - Thane, Pin - PIN Code – 421 306		
If freehold or leasehold land	Free Hold.		
If leasehold, the name of Lessor/lessee, nature of lease, date of commencement and termination of lease and terms of renewal of lease. (i) Initial Premium (ii) Ground Rent payable per annum (iii) Unearned increased payable to the Lessor in the event of sale or transfer	N.A.		
Is there any restriction covenant in regard to use of land? If so, attach a copy of the covenant.	As per documents		
Are there any agreements of easements? If so, attach a copy of the covenant	Information not available		
Does the land fall in an area included in any Town Planning Scheme or any Development Plan of Government or any statutory body? If so, give Particulars.	Information not available		
Has any contribution been made towards development or is any demand for such contribution still outstanding?	Information not available		
Has the whole or part of the land been notified for acquisition by government or any statutory body? Give date of the notification.	No		
Attach a dimensioned site plan	N.A.		
IMPROVEMENTS			
Attach plans and elevations of all structures standing on the land and a lay-out plan.	Information not available		
Furnish technical details of the building on a separate sheet (The Annexure to this form may be used)	Attached		
Is the building owner occupied/ tenanted/ both?	Vacant		
If the property owner occupied, specify portion and extent of area under owner-occupation	Fully Vacant		
What is the Floor Space Index permissible and Percentage actually utilized?	Floor Space Index permissible - As per KDMC norms Percentage actually utilized – Details not available		
RENTS			
(i) Names of tenants/ lessees/ licensees, etc	Vacant		
(ii) Portions in their occupation	Fully Vacant		
(iii) Monthly or annual rent/compensation/license fee, etc. paid by each	18,900.00 (Expected rental income per month)		
	If freehold or leasehold land If leasehold, the name of Lessor/lessee, nature of lease, date of commencement and termination of lease and terms of renewal of lease. (i) Initial Premium (ii) Ground Rent payable per annum (iii) Unearned increased payable to the Lessor in the event of sale or transfer Is there any restriction covenant in regard to use of land? If so, attach a copy of the covenant. Are there any agreements of easements? If so, attach a copy of the covenant Does the land fall in an area included in any Town Planning Scheme or any Development Plan of Government or any statutory body? If so, give Particulars. Has any contribution been made towards development or is any demand for such contribution still outstanding? Has the whole or part of the land been notified for acquisition by government or any statutory body? Give date of the notification. Attach a dimensioned site plan IMPROVEMENTS Attach plans and elevations of all structures standing on the land and a lay-out plan. Furnish technical details of the building on a separate sheet (The Annexure to this form may be used) Is the building owner occupied/ tenanted/ both? If the property owner occupied/ specify portion and extent of area under owner-occupation What is the Floor Space Index permissible and Percentage actually utilized? RENTS (i) Names of tenants/ lessees/ licensees, etc (iii) Portions in their occupation Monthly or annual rent/compensation/license		



Vastukala Consultants (I) Pvt. Ltd.

An ISO 9001: 2015 Certified Company



	(iv)	Gross amount received for the whole property	N.A.
27		y of the occupants related to, or close to ss associates of the owner?	Information not available
28	Is separate amount being recovered for the use of fixtures, like fans, geysers, refrigerators, cooking ranges, built-in wardrobes, etc. or for services charges? If so, give details		N. A.
29		etails of the water and electricity charges, If any, orne by the owner	N. A.
30		e tenant to bear the whole or part of the cost and maintenance? Give particulars	N. A.
31		s installed, who is to bear the cost of nance and operation- owner or tenant?	N. A.
32		np is installed, who is to bear the cost of nance and operation- owner or tenant?	N. A.
33	lighting	as to bear the cost of electricity charges for of common space like entrance hall, stairs, e, compound, etc. owner or tenant?	N. A.
34	What is the amount of property tax? Who is to bear it? Give details with documentary proof		Information not available
35	Is the building insured? If so, give the policy no., amount for which it is insured and the annual premium		Information not available
36	Is any dispute between landlord and tenant regarding rent pending in a court of rent?		N. A.
37	Has any standard rent been fixed for the premises under any law relating to the control of rent?		N. A.
26	SALES		
37	Give instances of sales of immovable property in the locality on a separate sheet, indicating the Name and address of the property, registration No., sale price and area of land sold.		As per sub registrar of assurance records
38	Land rate adopted in this valuation		N. A. as the property under consideration is a Commercial in a building. The rate is considered as composite rate.
39	If sale instances are not available or not relied up on, the basis of arriving at the land rate		N. A.
40	COST	OF CONSTRUCTION	
41	Year of commencement of construction and year of completion		Year of Completion – 2014 (As per occupancy certificate)
42	What was the method of construction, by contract/By employing Labour directly/ both?		N. A.





43	For items of work done on contract, produce copies of agreements	N. A.
44	For items of work done by engaging Labour directly, give basic rates of materials and Labour supported by documentary proof.	N. A.
	Remark:	

PART II- VALUATION

GENERAL:

Under the instruction of Cosmos Bank, Kalyan Khadakpada Branch Branch to assess Fair Market Value as on 19.09.2024 for Commercial Shop No. 8, Ground Floor, Wing - B, **"Sai Prasad Bhavan Co-op. Hsg. Soc. Ltd."**, Opp. Chetana High School , New/Current Survey No. 61/2, 61/3 & 61/11, Shree Malang Road, Gaodevi Cross Road, Village - Tisgaon, Taluka - Kalyan, District - Thane, Kalyan (East), PIN Code – 421 306, State - Maharashtra, India belongs to **Mr. Akshay Goraksha Randhe** & **Mr. Vinay Goraksha Randhe**.

We are in receipt of the following documents:

1)	Copy of Agreement for sale No.17993/2024 Dated 10.09.2024 between M/s. Shree Sai Construction & Developers(The Promoter) And Mr. Akshay Goraksha Randhe & Mr. Vinay Goraksha Randhe(The purchaser).
2)	Copy of Amended Commencement Certificate No.KDMC / NRV / BP / KV / 2012 – 2013 / 25 / 206 Dated 16.10.2014 issued by Kalyan Dombivli Municipal Corporation.
3)	Copy of Part Occupancy Certificate No.KDMC / NRV / CC / KV / 241 Dated 20.11.2014 issued by Kalyan Dombivli Municipal Corporation.

Location

The said building is located at Village - Tisgaon, Taluka - Kalyan, District - Thane, PIN Code – 421 306. The property falls in Commercial Zone. It is at a traveling distance 4.7 Km from Kalyan Railway Station.

Building

The building under reference is having Ground + 6 Upper Floors. It is a R.C.C. Framed Structure with 9" thick external walls and 6" Thk. Brick Masonery walls. The external condition of building is Good. The building is used for Commercial purpose. Ground Floor is having 8 Commercial Shop. The building is having 1 lift.

Commercial Shop:

The Commercial Shop under reference is situated on the Ground Floor . The composition of shop is Single unit + Toilet + Otla. This Commercial Shop is Vitrified Tile Flooring, MS Rolling Shutter, N.A., Open Electrical Wiringetc.

Valuation as on 19th September 2024

The Built Up Area of the Commercial Shop	<u> </u> :	355.00 Sq. Ft.
--	------------	----------------

Deduct Depreciation:



Since 1989





Year of Construction of the building	:	2014 (As per occupancy certificate)
Expected total life of building	:	60 Years
Age of the building as on 2024	:	10 Years
Cost of Construction	:	355.00 Sq. Ft. X ₹ 2,500.00 = ₹ 8,87,500.00
Depreciation {(100 - 10) X (10 / 60)}	:	15.00%
Amount of depreciation	:	₹ 1,33,125.00
Guideline rate obtained from the Stamp Duty Ready Reckoner for new property	:	₹ 74,600/- per Sq. M. i.e. ₹ 6,931/- per Sq. Ft.
Guideline rate (after depreciate)		₹ 68,610/- per Sq. M. i.e. ₹ 6,374/- per Sq. Ft.
Value of property as on 19th September 2024	:	355.00 Sq. Ft. X ₹ 16,000 = ₹56,80,000.00

(Area of property x market rate of developed land & Residential premises as on 2024 - 2025 published in The Indian Valuer's Directory and Reference Book for purpose of valuation. – Depreciation)

Fair value of the property as on 19th September 2024	:	₹ 56,80,000.00 - ₹ 1,33,125.00 = ₹ 55,46,875.00
Total Value of the property	:	₹₹ 55,46,875.00
The realizable value of the property		₹49,92,188.00
Distress value of the property	:,	₹44,37,500.00
Insurable value of the property (355.00 X 2,500.00	X	₹8,87,500.00
Guideline value of the property (355.00 X 6374.00)		₹22,62,770.00

Taking into consideration above said facts, we can evaluate the value of Valuation Report of Commercial Shop No. 8, Ground Floor, Wing - B, "Sai Prasad Bhavan Co-op. Hsg. Soc. Ltd.", Opp. Chetana High School , New/Current Survey No. 61/2, 61/3 & 61/11, Shree Malang Road, Gaodevi Cross Road, Village - Tisgaon, Taluka - Kalyan, District - Thane, Kalyan (East), PIN Code – 421 306, State - Maharashtra, India for this particular purpose at ₹ 55,46,875.00 (Rupees Fifty Five Lakhs Forty Six Thousands Eight Hundred And Seventy Five Only) as on 19th September 2024

NOTES

- I, Manoj Chalikwar with my experience and ability to judgment I am of the considered opinion that the fair market value
 of the property as on 19th September 2024 is ₹ 55,46,875.00 (Rupees Fifty Five Lakhs Forty Six Thousands Eight
 Hundred And Seventy Five Only) Value varies with time and purpose and hence this value should not be referred for
 any purpose other than mentioned in this report.
- 2. This valuation is done on the basis of information, which the valuer has obtained by information provided by the client about the premises and location of the surrounding area and also prevailing rates in the surrounding area, and further subject to document as mentioned in valuation report.
- 3. This valuer should not be held responsible for authentication of documents, clear title and other such related matters. For that purpose Latest Legal Opinion should be sought.



Valuers & Appraisers
Architects de Services (1)
Constitute (1)
Con

PART III- VALUATION

I, hereby declare that

- a. The information furnished in part I is true and correct to the best of my knowledge and belief;
- b. I have no direct or indirect interest in the property valued:

ANNEXURE TO FORM 0-1

Technical details

Main Building

4	No of fire	are and hairbh of each floor	Γ.	Crayed , Cilman Flagra
1	NO. OT 1100	ors and height of each floor	:	Ground + 6 Upper Floors
2	Plinth area floor wise as per IS 3361-1966		••	N.A. as the said property is a Commercial Shop Situated on Ground Floor
3	Year of co	nstruction	• •	2014 (As per occupancy certificate)
4	Estimated	future life		50 Years Subject to proper, preventive periodic maintenance & structural repairs
5	Type of co	onstruction- load bearing walls/RCC el frame		R.C.C. Framed Structure
6	Type of fo	undations	\geq	R.C.C. Foundation
7	Walls			All external walls are 9" thick and partition walls are 6" Thk. Brick Masonery.
8	Partitions			6" Thk. Brick Masonery.
9	Doors and Windows		7	MS Rolling Shutter, N.A., .
10	Flooring			Vitrified Tile Flooring.
11	Finishing		• •	Cement Plastering + POP Finish.
12	Roofing and terracing		• •	R. C. C. Slab.
13	Special architectural or decorative features, if any		i	No
14	(i)	Internal wiring – surface or conduit	:	Open Electrical Wiring
	(ii)	Class of fittings: Superior/Ordinary/ Poor.		



Technical details

Main Building

15	Sanitary installations		:	As per Requirement
	(i)	No. of water closets		
	(ii)	No. of lavatory basins		
	(iii)	No. of urinals		
	(iv)	No. of sink		
16	Class of f white/ordi	ittings: Superior colored / superior nary.	:	Ordinary
17	Compound wall Height and length Type of construction		:	
18	No. of lifts	s and capacity	:	1Lift (TM)
19	Underground sump – capacity and type of construction		:	Connected to Municipal Sewerage System
20	Over-head Location, Type of co		:	Connected to Municipal Sewerage System
21	Pumps- n	o. and their horse power		May be provided as per requirement
22		d paving within the compound ate area and type of paving	į	Chequred tiles in open spaces, etc.
23	•	disposal – whereas connected to public septic tanks provided, no. and capacity	:	Connected to Municipal Sewerage System





Actual Site Photographs















Actual Site Photographs





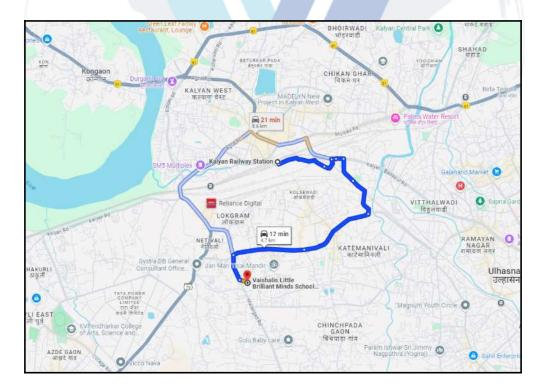




Route Map of the property



Note: Red marks shows the exact location of the property



Longitude Latitude: 19°13'14.3"N 73°7'43.1"E

Note: The Blue line shows the route to site distance from nearest Railway Station (Kalyan - 4.7 Km).



Valuers & Appraisers

Architects & Substruct Explainers (1)

Explainers Explainers (1)

Explainers Explainers (1)

Explainers Explainers (1)

Ready Reckoner Rate



Stamp Duty Ready Reckoner Market Value Rate for Shop	74600			
No Increase onShop Located on Ground Floor	-2		(TM)	
Stamp Duty Ready Reckoner Market Value Rate (After Increase/Decrease) (A)	74,600.00	Sq. Mtr.	6,931.00	Sq. Ft.
Stamp Duty Ready Reckoner Market value Rate for Land (B)	14700			
The difference between land rate and building rate(A-B=C)	59,900.00			
Percentage after Depreciation as per table(D)	10%			
Rate to be adopted after considering depreciation [B + (C X D)]	68,610.00	Sq. Mtr.	6,374.00	Sq. Ft.

Multi-Storied building with Lift

For residential premises / commercial unit / office on above floor in multistoried building, the rate mentioned in the ready reckoner will be increased as under:

	Location of Flat / Commercial Unit in the building	Rate
a)	On Ground to 4 Floors	No increase for all floors from ground to 4 floors
b)	5 Floors to 10 Floors	Increase by 5% on units located between 5 to 10 floors
c)	11 Floors to 20 Floors	Increase by 10% on units located between 11 to 20 floors
d)	21 Floors to 30 Floors	Increase by 15% on units located between 21 to 30 floors
e)	31 Floors and above	Increase by 20% on units located on 31 and above floors

Depreciation Percentage Table

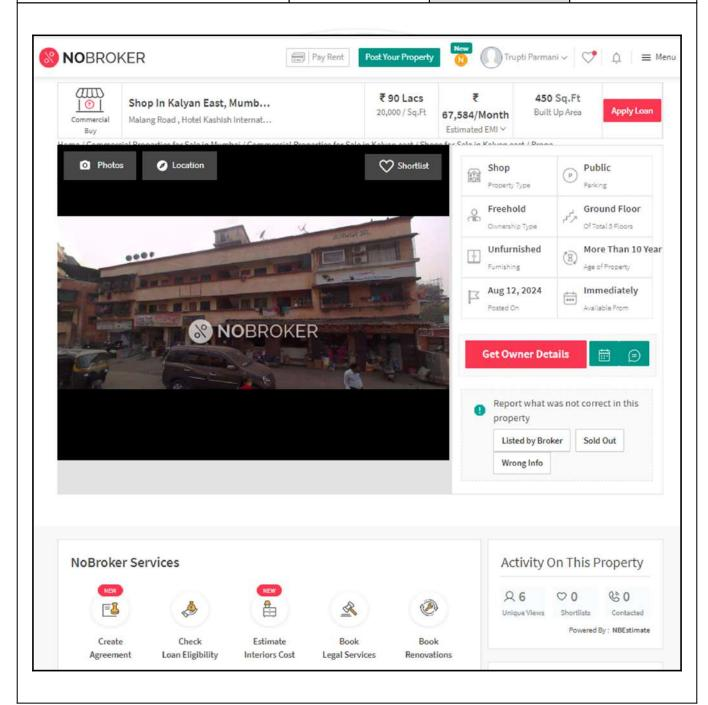
Completed Age of Building in Years	Value in percent after depreciation		
	R.C.C Structure / other Pukka Structure	Cessed Building, Half or Semi-Pukka Structure & Kaccha Structure.	
0 to 2 Years	100%	100%	
Above 2 & up to 5 Years	95%	95%	
Above 5 Years	After initial 5 year for every year 1% depreciation is to be considered. However maximum deduction available as per this shall be 70% of Market Value rate	After initial 5 year for every year 1.5% depreciation is to be considered. However maximum deduction available as per this shall be 85% of Market Value rate	





Price Indicators

Property	Shop	Shop	
Source	Nobroker.com	Nobroker.com	
Floor	-		
	Carpet	Built Up	Saleable
Area	375.00	450.00	-
Percentage	-	20%	-
Rate Per Sq. Ft.	₹24,000.00	₹20,000.00	-

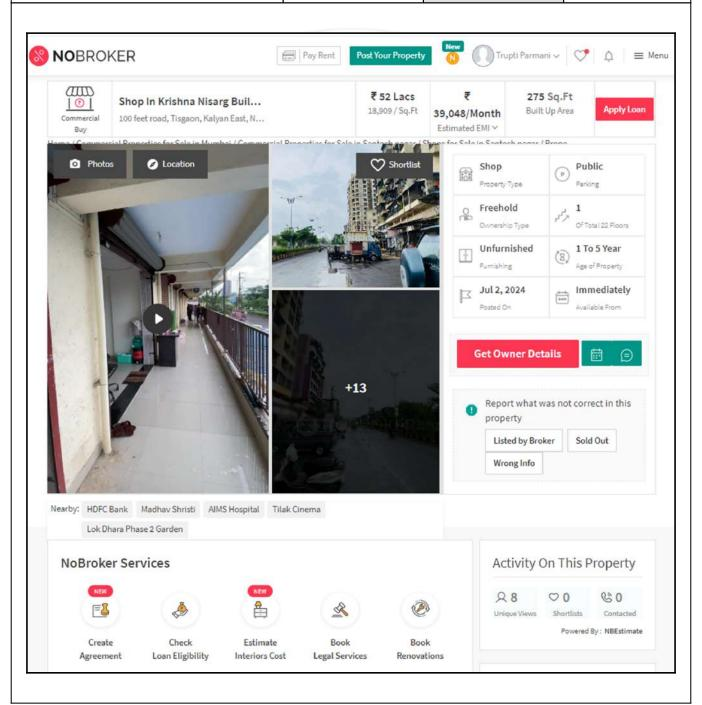






Price Indicators

Property	Shop	Shop	
Source	Nobroker.com	Nobroker.com	
Floor	-		
	Carpet	Built Up	Saleable
Area	229.17	275.00	-
Percentage	-	20%	-
Rate Per Sq. Ft.	₹22,691.00	₹18,909.00	-







Sale Instances

Property	Shop		
Source	Index no.2		
Floor	-		
	Carpet	Built Up	Saleable
Area	154.17	185.00	-
Percentage	-	20%	-
Rate Per Sq. Ft.	₹19,459.00	₹16,216.00	-

45971	सूची क्र.2	द्रव्यम निबंधक : सह दु.नि. कल्याण 2	
7-03-2024	Kan with	दस्त क्रमांक : 1459/2024	
Note:-Generated Through eSearch		नोहंणी	
fodule,For original report please ontact concern SRO office.		Regn:63m	
	गावाचे नाव: तिसगाव		
(1)विलेखाचा प्रकार	करारनामा		
(2)मोबदला	3000000		
(3) बाजारभाव(भाउँपटटयाच्या बाबतितपटटाकार आकारणी देतो की पटटेदार ते नमुद्र करावे)	1282145		
(4) भू-मापन,पोटहिस्सा व परक्रमांक(असल्यास)	1) पालिकेचे नाव:कल्याण-डोंबिवलीइतर वर्णन :, इतर माहिती: , इतर माहिती: मौजे-तिसगाव,तालुका कल्याण,जिल्हा ठाणे येथील सर्व्हे नं. 61/2,3,11 यावरील साई प्रसाद भवन,आत्ताची साई प्रसाद भवन को.ऑप.होसिंग सोसा.लि.,बी विंग मधील शॉप नं.बी/11 तळ मजला दुकानाचे क्षेत्र 185 चौरस फुट बांधीव.मालमत्त नं.डी04015763300.((Survey Number: 61/2,3,11;))		
(5) क्षेत्रफळ	185 चौ.फूट		
(6)आकारणी किंवा जुडी देण्यात असेल तेव्हा.			
(7) दस्तपेवज करून देणा-या/तिहून ठेवणा-या पक्षकाराचे नाव किंवा दिवाणी न्यायालयाचा हुकुमनामा किंवा आदेश असल्यास,प्रतिवादिचे नाव व पत्ता.	1): नाव:-उषा ज्ञानेश्वर पाटीत वय:-54 पत्ता:-प्लॉट नं:-, माळा नं:-, इमारतीचे नाव: ४सी-४०४ श्री निवास रेसिडेन्सी कात्रप रोड, बढतापूर पूर्व, जिल्हा ठाणे , ब्लॉक नं: -, रोड नं: -, महाराष्ट्र, ठाणं पिन कोड:-421503 पॅन नं:-BCZPP5167M 2): नाव:-ज्ञानेश्वर भरमू पाटीत वय:-64 पत्ता:-प्लॉट नं: -, माळा नं: -, इमारतीचे नाव: ४सी-४०१ श्री निवास रेसिडेन्सी कात्रप रोड, बढलापूर पूर्व, जिल्हा ठाणे, ब्लॉक नं: -, रोड नं: -, महाराष्ट्र, ठाणे पिन कोड:-421503 पॅन नं:-AARPP0310K		
(8)दस्तपेवज करून घेणा-या पक्षकाराचे व किंवा दिवाणी न्यायालयाचा हुकुमनामा किंवा आदेश असल्यास,प्रतिवादिचे नाव व पत्ता	1): नाव:-सुनिता मृतुंजय पाठक वय:-47; पत्ता:-प्लॉट नं: -, माळा नं: -, इमारतीचे नाव: सदिनिका नं. ५०३, ए विंग, साई प्रसाद भवन गावदेवी रोड, तिसगाव, कल्याण पूर्व, तालुका कल्याए जिल्हा ठाणे, ब्लॉक नं: -, रोड नं: -, महाराष्ट्र, ठाणे. पिन कोड:-421306 पॅन नं:- 2): नाव:-मृतुंजय रामधनी पाठक वय:-55; पत्ता:-प्लॉट नं: -, माळा नं: -, इमारतीचे नाव: सदिनिका नं: ५०३, ए विंग, साई प्रसाद भवन गावदेवी रोड, तिसगाव, कल्याण पूर्व, तालुका कल्याए जिल्हा ठाणे, ब्लॉक नं:-, रोड नं: -, महाराष्ट्र, ठाणे. पिन कोड:-421306 पॅन नं:-AGQPP50823		
(९) दस्तऐवज करुन दिल्याचा दिनांक	18/01/2024		
(10)दस्त नोंदणी केल्याचा दिनांक	18/01/2024		
(11)अनुक्रमांक,खंड व पृष्ठ	1459/2024		
(12)बाजारभावाप्रमाणे मुद्रांक शुल्क	210000		
(13)बाजारभावाप्रमाणे नोंदणी शुल्क	30000	30000	
(14)शेरा			
मुल्यांकनासाठी विचारात घेतलेला तपशील:-:			
मुद्रांक शुल्क आकारताना निवन्नलेला अनुच्छेद :- :	(i) within the limits of any Mur area annexed to it.	nicipal Corporation or any Cantonment	





Sale Instances

Property	Shop		
Source	Index no.2		
Floor	-		
	Carpet	Built Up	Saleable
Area	136.67	164.00	-
Percentage	-	20%	-
Rate Per Sq. Ft.	₹18,292.00	₹15,244.00	-

2724507	सूची क्र.2	द्रयाम निबंधक : सह दु.नि. कल्याण ५
5-09-2024	0	दस्त क्रमांक : 12724/2024
lote:-Generated Through eSearch fodule,For original report please		नोदंणी :
ontact concern SRO office.		Regn:63m
	गावाचे नाव: तिसगाव	Ī
(1)विलेखाचा प्रकार	करारनामा	
(2)मोबदला	2500000	
(3) बाजारभाव(भाडेपटटयान्या बाबतितपटटाकार आकारणी देतो की पटटेदार ते नमुद्र करावे)	1137000	
(4) भू-मापन,पोटहिस्सा व परक्रमांक(असल्यास)	तिसगाव,येथील सर्वे न .60,हिस्सा विनायक दर्शन को-ऑपरेटीव्ह हौं दर्शन)यामधील शॉप न .008,तळ	लीइतर वर्णन :, इतर माहिती: मौजे न , 3,4,सर्वे न.61,हिस्सा न. 1,यावरील साई सिंग सोसायटी लि.(जुने नाव साई विनायक मजला,ए विंग,क्षेत्र 164 चौ. फूट 100((Survey Number : 60 ;))
(5) क्षेत्रफळ	164 चौ.फूट	
(6)आकारणी किंवा जुडी देण्यात असेल तेव्हा.		
(7) दस्तप्रेवज करून देणा-या/लिहून ठेवणा-या पक्षकाराचे नाव किंवा दिवाणी न्यायालयाचा हुकुमनामा किंवा आदेश असल्यास,प्रतिवादिचे नाव व पत्ता.	1): नाव: रेखा संभाजीत यादव वय:-62 पत्ता:-प्लॉट नं: -, माळा नं: -, इमारतीचे नाव: बी/2, रूम् न.203, विग्नहर्ता पार्क , मतंगगङ रोड , आदर्श नगर , चवंकीनाका , कल्याण (ईस्ट) , ब्लॉक नं: -, रोड नं: -, महाराष्ट्र, ठाणे. पिन कोड:-421306 पॅन नं:-AITPY1319D	
(8)दस्तरेवज करून घेणा-या पक्षकाराचे व किंवा दिवाणी न्यायालयाचा हुकुमनामा किंवा आदेश असल्यास,प्रतिवादिचे नाव व पत्ता	ए-703, शंकर हाईट्स, चेतना स्कूल जवळ महाराष्ट्र, ठाणे. पिन कोड:-421306 पॅन 2): नाव: फ्रिन्स जितेंद्रनाथ पाठक वय शंकर हाईट्स, चेतना स्कूल जवळ, मतंग ठाणे. पिन कोड:-421306 पॅन नं-CB3, 3): नाव: विवेक जितेंद्रनाथ पाठक वर	-32; पत्ता:-प्लॉट नं: -, माळा नं: -, इमारतीचे नाव: ए-70 रोड , कल्याण (ईस्ट) , ब्लॉक नं: -, रोड नं: -, महाराष्ट्र, pp:2764C p:-29; पत्ता:-प्लॉट नं: -, माळा नं: -, इमारतीचे नाव: , मलंग रोड , कल्याण (ईस्ट) , ब्लॉक नं:-, रोड नं: -,
(९) दस्तऐवज करुन दिल्याचा दिनांक	30/08/2024	
(10)दस्त नोंदणी केल्याचा दिनांक	30/08/2024	
(11)अनुक्रमांक,खंड व पृष्ठ	12724/2024	
(12)बाजारभावाप्रमाणे मुद्रांक शुल्क	175000	
(13)बाजारभावाप्रमाणे नोंदणी शुल्क	25000	
(14) मोरा		
मुल्यॉकनासाठी विचारात घेतलेला तपशील:-:		
मुद्रांक <mark>श</mark> ुल्क आकारताना निव उले ला अनुन्धेद :- :	(i) within the limits of any Musarea annexed to it.	nicipal Corporation or any Cantonment





DEFINITION OF VALUE FOR THIS SPECIFIC PURPOSE

This exercise is to assess Fair Market Value of the property under reference as on 19th September 2024

The term Value is defined as:

"The most probable price, as of a specified date, in cash, terms equivalent to cash, or in other precisely revealed terms for which the specified property rights would sell after reasonable exposure in a competitive market under all conditions requisite to a fair sale, with the buyer and seller each acting prudently knowledgeably and for self interest assuming that neither is under undue duress".

Fundamental assumptions and conditions presumed in this definition are:

- 1. Buyer and seller are motivated by self-interest.
- 2. Buyer and seller are well informed and are acting prudently.
- 3. The property is exposed for a reasonable time on the open market.
- 4. Payment is made in cash or equivalent or in specified financing terms.

UNDER LYING ASSUMPTIONS

- 1. We assume no responsibility for matters of legal nature affecting the property appraised or the title thereto, nor do we render our opinion as to the title, which is assumed to be good and marketable.
- 2. The property is valued as though under responsible ownership.
- 3. It is assumed that there are no hidden or unapparent conditions of the subsoil or structure that would render it more or less valuable. No responsibility is assumed for such conditions or for engineering that might be required to discover such factors.
- 4. There is no direct/ indirect interest in the property valued.
- 5. The rates for valuation of the property are in accordance with the Govt. approved rates and prevailing market rates.





<u>DECLARATION OF PROFESSIONAL FEES CHARGED</u>

We hereby declare that, our professional fees are not contingent upon the valuation findings. However, if the statute AND/OR clients demands that, the fees should be charged on the percentage of assessed value then, with the full knowledge of the AND/OR end user, it is being charged accordingly.

VALUATION OF THE PROPERTY PREMISES

Considering various parameters recorded herein above, existing economic scenario, and the information that is available with reference to the development of neighborhood and method selected for valuation, we are of the opinion that, the property premises can be assessed and valued for banking purpose as on day for ₹ 55,46,875.00 (Rupees Fifty Five Lakhs Forty Six Thousands Eight Hundred And Seventy Five Only).

For VASTUKALA CONSULTANTS (I) PVT. LTD.

Director Auth. Sign.

Manoj Chalikwar

Govt. Reg. Valuer

Chartered Engineer (India)

Reg. No. IBBI/RV/07/2018/10366

Cosmos Bank Empanelment No.: HO/CREDIT/67/ 2019-20



