

MSME Reg No: UDYAM-MH-18-0083617 An ISO 9001 : 2015 Certified Company CIN: U74120MH2010PTC207869

Vastukala Consultants (I) Pvt. Ltd.

Valuation Report of the Immovable Property



Details of the property under consideration:

Name of Owner: Mr. Avanish Kumar Yadav & Mrs. Deepa Ghosh

Residential Plot No. RZ1-230, Wise City R.Z. 01 Plotted Development Project, Phase 1, Village Vardoli, Taluka - Panvel, District - Raigad, PIN - 410 206, State - Maharashtra, Country - India.

Longitude Latitude: 18°58'30.7"N 73°12'12.8"E

Intended User:

State Bank of India **RASMECCC** Panvel

Shop No 5, Ground Floor, Sharda Terrace, Plot No 65, Sector-11, CBD Belapur, Navi Mumbai, Taluka & District - Thane, State - Maharashtra, Country - India.



Our Pan India Presence at :

Nanded **Q** Thane Q Mumbai **Q** Nashik ♀ Aurangabad ♀ Pune

💡 Rajkot **Indore**

♀Ahmedabad ♀Delhi NCR 💡 Raipur 💡 Jaipur

Regd. Office

B1-001, U/B Floor, BOOMERANG, Chandivali Farm Road, Powai, Andheri East, Mumbai: 400072, (M.S), India *** +91 2247495919** 🞽 mumbai@vastukala.co.in 🕀 www.vastukala.co.in

INDEX

Particulars

Page No.

1.	VALUATION OPINION REPORT	3
2.	VALUATION REPORT (IN RESPECT OF RESIDENTIAL PLOT)	4
3.	TOTAL ABSTRACT OF THE ENTIRE PROPERTY	8
4.	ACTUAL SITE PHOTOGRAPHS	10
5.	ROUTE MAP OF THE PROPERTY	11
6.	READY RECKONER RATE	12
7.	DECLARATION-CUM-UNDERTAKING	18
8.	ASSUMPTIONS, DISCLAIMERS, LIMITATIONS & QUALIFICATIONS	21
9.	ASSUMPTIONS, CAVEATS, LIMITATION AND DISCLAIMERS	24
10.	MODEL CODE OF CONDUCT FOR VALUERS	25



Since 1989



Page 2 of 27



MSME Reg No: UDYAM-MH-18-0083617 An ISO 9001 : 2015 Certified Company CIN: U74120MH2010PTC207869

Vastukala Consultants (I) Pvt. Ltd.

Page 3 of 27

Vastu/Mumbai/08/2024/0010686/2307881 26/27-359-BSA Date: 26.08.2024

1. VALUATION OPINION REPORT

This is to certify that the property Residential Plot No. RZ1-230, **Wise City R.Z. 01 Plotted Development Project,** Phase 1, Village Vardoli, Taluka - Panvel, District - Raigad, PIN - 410 206, State - Maharashtra, Country - India belongs to **Mr. Avanish Kumar Yadav & Mrs. Deepa Ghosh.**

Boundaries of the property.	
North	: Open Plot
South	: Open Plot
East	: Open Plot
West	: Road

Considering various parameters recorded, existing economic scenario, and the information that is available with reference to the development of neighborhood and method selected for valuation, we are of the opinion that, the property premises can be assessed and Fair Market Value for this particular purpose at

Particulars	Fair Market Value In	Realizable Value In	Distress Sale Value In
	(₹)	(₹)	(₹)
Residential Plot	96,00,000/-	86,40,000/-	76,80,000/-

The valuation of the property is based on the documents produced by the concerned. Legal aspects have not been taken into consideration while preparing this valuation report. Hence certified.

For VASTUKALA CONSULTANTS (I) PVT. LTD.



Director

Encl: Valuation report.

Auth. Sign.

Manoj Chalikwar Govt. Reg. Valuer Chartered Engineer (India) Reg. No. IBBI/RV/07/2018/10366 SBI Empanelment No.: SME/TCC/2021-22/86/3



Our Pan India Presence at :

Nanded
 Thane
 Ahmed
 Nashik
 Rajkot
 Aurangabad
 Pune
 Indore

AhmedabadOlderRajkotRaipur

V Kaipur V Jaipur

Regd. Office

B1-001, U/B Floor, BOOMERANG, Chandivali Farm Road, Powai, Andheri East, **Mumbai**: 400072, (M.S), India +91 2247495919 mumbai@vastukala.co.in www.vastukala.co.in

Vastukala Consultants (I) Pvt. Ltd.

B1-001, U/B Floor, Boomerang, Chandivali Farm Road, Powai, Andheri (East), Mumbai - 400 072

To,

The Branch Manager, State Bank of India RASMECCC Panvel Shop No 5, Ground Floor, Sharda Terrace, Plot No 65, Sector-11, CBD Belapur, Navi Mumbai, Taluka & District - Thane, State - Maharashtra, Country - India.

2. VALUATION REPORT (IN RESPECT OF RESIDENTIAL PLOT)

1	General		
1.	Purpose for which the valuation is made	:	As per the request from State Bank of India, RASMECCC Panvel to assess Fair market value of the property for banking purpose.
2.	a) Date of inspection		22.08.2024
	b) Date on which the valuation is made	÷	26.08.2024
3.	List of documents produced for perusal		
		No.	1/2024 dated 10.06.2024 between Wadhwa Construction And 1) AND Valuable Properties Private Limited (Promoter No. 2)
		igne	ed and approved by Abhijeet Ramesh Pawar dated 14.08.2023
4.	Name of the owner(s) and his / their address (es) with Phone no. (details of share of each owner in case of joint ownership)	:	 Mr. Avanish Kumar Yadav & Mrs. Deepa Ghosh Address: Residential Plot No. RZ1-230, Wise City R.Z. 01 Plotted Development Project, Phase 1, Village Vardoli, Taluka - Panvel, District - Raigad, PIN - 410 206, State - Maharashtra, Country - India. <u>Contact Person:</u> Mr. Harshal (Representative of Owner) Contact No: 82863 98268
5.	Brief description of the property (Including Leasehold / freehold etc.)	:	
	train. The immovable property comprises of distance from Panvel Railway Station.	free	al area having basic infrastructure, well connected by road and shold residential land. It is located at about 12.2 km. travelling rea is 120.00 Sq. M., which is considered for valuation.
6.	Location of property	:	
	a) Plot No. / Survey No.		Plot No. RZ1-230, Survey No. 69/6B (Part) & Others





Page 5 of 27

	b)	Door No.			_		
	c)	C.T.S. No. / Villa		· ·	Village Vardoli		
	d)	Ward / Taluka	<u>x90</u>		Taluka - Panvel		
	e)	Mandal / District		•	District - Raigad		
7.		stal address of the				No. RZ1-230. Wise	City R.Z. 01 Plotted
							age Vardoli, Taluka -
						•	410 206, State -
					Maharashtra, Cou	-	
8.	Citv	/ Town				iluka - Panvel, Distric	t - Raigad
0.		sidential area		: :	Yes		
		nmercial area		÷	No		
		ustrial area		:	No		
9.	Cla	ssification of the a	area	•		TRE	
•.		igh / Middle / Poc		:	Middle Class	(TM)
	/	Jrban / Semi Urba		:	Semi Urban		
10.			ooration limit / Village	:	Gram Panchayat	/ardoli	
		nchayat / Municipa					
			der any State / Central		No		
11.		,	.g., Urban Land Ceiling				
• • •) or notified					
10	-	eduled area / can		<u>.</u>	Vee		
12.		version to ho	ommercial Land, any buse site plots is	•	Yes		
		templated	Juse sile piols is				
13.		indaries of the pro	operty)
10.	Dut	Particulars	North		South	East	West
				A	s per Site Inspectio		
	Plot	t No. RZ1-230	Plot No. 1231	1	ot No. 1233	Road No. 14/2	Plot No. 1202
				As	per Documents		. //
	Plot	t No. RZ1-230	Information not	In	formation not	Information not	Information not
			available	a١	vailable	available	available
14.1	Dim	nensions of the sit	:e	:			
					A		В
	Ner	th			As per the S	ale Deed	Actuals
	North						
	600			•			
	Sou	ıth			N. A. as the Layou	ut plan is not provided	for verification
	Eas	ıthst			N. A. as the Layou	ut plan is not provided	for verification
	Eas We	uth st st	& Co-ordinates of				for verification
14.2	Eas We Lati	uth st st tude, Longitude	& Co-ordinates of	· : : :	N. A. as the Layou 18°58'30.7"N 73°		for verification
14.2 14.	Eas We Lati pro	uth st st	& Co-ordinates of	· · · ·		12'12.8"E	d for verification
14.	Eas We Lati proj Exte	uth st st tude, Longitude perty ent of the site	& Co-ordinates of onsidered for Valuation	:	18°58'30.7"N 73°	12'12.8"E) Sq. M.	for verification
14. 15.	Eas We Lati proj Exte (lea	oth st tude, Longitude perty ent of the site ent of the site co st of 14A& 14B)	onsidered for Valuation	:	18°58'30.7"N 73° Plot area = 120.00 (As per Agreemer	12'12.8"E) Sq. M. t for sale)	d for verification
14.	Eas We Lati proj Exte (lea Wh	ath st tude, Longitude perty ent of the site ent of the site cc ist of 14A& 14B) ether occupied by	onsidered for Valuation y the owner / tenant? If	:	18°58'30.7"N 73° Plot area = 120.00 (As per Agreemer	12'12.8"E) Sq. M.	for verification
14. 15.	Eas We Lati pro Exte (lea Wh occ	ath st tude, Longitude perty ent of the site ent of the site co ist of 14A& 14B) ether occupied by upied by tenant	onsidered for Valuation	:	18°58'30.7"N 73° Plot area = 120.00 (As per Agreemer	12'12.8"E) Sq. M. t for sale)	d for verification
14. 15.	Eas We Lati pro Exte (lea Wh occ	ath st tude, Longitude perty ent of the site ent of the site cc ist of 14A& 14B) ether occupied by	onsidered for Valuation y the owner / tenant? If	:	18°58'30.7"N 73° Plot area = 120.00 (As per Agreemer	12'12.8"E) Sq. M. t for sale)	d for verification
14. 15.	Eas We Lati proj Exte (lea Wh occ rece	ath st tude, Longitude perty ent of the site ent of the site co ist of 14A& 14B) ether occupied by upied by tenant	onsidered for Valuation y the owner / tenant? If since how long? Rent	:	18°58'30.7"N 73° Plot area = 120.00 (As per Agreemer	12'12.8"E) Sq. M. t for sale)	d for verification



Since 1989



An ISO 9001 : 2015 Certified Company

Page 6 of 27

2.	Development of surrounding areas	:	Normal
3.	Possibility of frequent flooding/ sub- merging	:	No
4.	Feasibility to the Civic amenities like School, Hospital, Bus Stop, Market etc.	:	All available near by
5.	Level of land with topographical conditions	:	Plain land
6.	Shape of land	:	Irregular
7.	Type of use to which it can be put	:	For residential purpose
8.	Any usage restriction	:	For residential purpose
9.	Is plot in town planning approved layout?	:	Approved Layout plan of land is not provided
10.	Corner plot or intermittent plot?	:	Intermittent
11.	Road facilities		Yes
12.	Type of road available at present	:	B.T. Road
13.	Width of road – is it below 12 meter or more than 20 ft.	:	15.00 Mtr. Wide Road
14.	Is it a Land – Locked land?	:	No
15.	Water potentiality	:	At present, the property is open land only.
16.	Underground sewerage system	:	At present, the property is open land only.
17.	Is Power supply is available in the site	:	At present, the property is open land only.
18.	Advantages of the site	:	Located in developing area
19.	Special remarks, if any like threat of acquisition of land for publics service purposes, road widening or applicability of CRZ provisions etc. (Distance from sea-cost / tidal level must be incorporated)		Νο
Part -	- A (Valuation of land)		
1	Size of plot	÷	Plot area = 120.00 Sq. M. (As per Agreement for sale)
	North & South	:	N. A set the Leveut plan is not provided for varification
	East & West	:	N. A. as the Layout plan is not provided for verification
2	Total extent of the plot	:	Plot area = 120.00 Sq. M. (As per Agreement for sale)
3	Prevailing market rate (Along with details / reference of at least two latest deals / transactions with respect to adjacent properties in the areas)	:	₹ 78,000/- to 82,000/- per Sq. M. Details of online listing and sales instances are attached with the property.
4	Ready Reckoner rate from Government Portal	•	₹ 4,880/- per Sq. M.
	In case of variation of 20% or more in the valuation proposed by the valuer and the Guideline value provided in the State Govt. notification or Income Tax Gazette justification on variation has to be given.	•	It is a foregone conclusion that market value is always more than RR prices. As the RR rates are fixed by respective state governments for computing stamp duty / regn. Fees. Thus, the rates differ from place to place and location. Amenities per se as evident from the fact that even RR rates decided by Govt. differ.
5	Assessed / adopted rate of valuation of Land	:	₹ 80,000/- per Sq. M.
6	Estimated value of land	:	₹ 96,00,000/-
Part -	- B (Valuation of Building)		
1	Technical details of the building	:	



Since 1989



An ISO 9001 : 2015 Certified Company

Page 7 of 27

a) Type of Building (Residential / Commercial / Industrial)	:	Not applicable being valuation of plot only
 b) Type of construction (Load bearing / RCC / Steel Framed) 	:	Not applicable being valuation of plot only
c) Year of construction	:	Not applicable being valuation of plot only
 Number of floors and height of each floor including basement, if any 	:	Not applicable being valuation of plot only
e) Plinth area floor-wise	:	Not applicable being valuation of plot only
f) Condition of the building	:	Not applicable being valuation of plot only
 i) Exterior – Excellent, Good, Normal, Poor 	:	Not applicable being valuation of plot only
ii) Interior – Excellent, Good, Normal, Poor	:	Not applicable being valuation of plot only
g) Date of issue and validity of layout of approved map	:	Not applicable being valuation of plot only
h) Approved map / plan issuing authority	:	
i) Whether genuineness or authenticity of approved map / plan is verified	:	
 j) Any other comments by our empaneled valuers on authentic of approved plan 	:	No

Specifications of construction (floor-wise) in respect of

Sr. No.	Description		
1.	Foundation	:	Not applicable being valuation of plot only
2.	Basement	<u>\</u>	Not applicable being valuation of plot only
3.	Superstructure	:	Not applicable being valuation of plot only
4.	Joinery / Doors & Windows (Please furnish details about size of frames, shutters, glazing, fitting etc. and specify the species of timber		Not applicable being valuation of plot only
5.	RCC Works	1	Not applicable being valuation of plot only
6.	Plastering	:	Not applicable being valuation of plot only
7.	Flooring, Skirting, dado	:	Not applicable being valuation of plot only
8.	Special finish as marble, granite, wooden paneling, grills etc.	:	Not applicable being valuation of plot only
9.	Roofing including weatherproof course	:	Not applicable being valuation of plot only
10.	Drainage	:	Not applicable being valuation of plot only
2.	Compound Wall	:	
	Height	:	
	Length	:	Not applicable being valuation of plot only
	Type of construction	:	
3.	Electrical installation	:	
	Type of wiring	:	Not applicable being valuation of plot only
	Class of fittings (superior / ordinary / poor)	:	Not applicable being valuation of plot only
	Number of light points	:	Not applicable being valuation of plot only
	Fan points	:	Not applicable being valuation of plot only
	Spare plug points	:	Not applicable being valuation of plot only
	Any other item	:	-
4.	Plumbing installation		
	a) No. of water closets and their type	:	
	b) No. of wash basins	:	



Since 1989



An ISO 9001 : 2015 Certified Company

Page 8 of 27

C)	No. of urinals	:	
d)	No. of bathtubs	:	
e)	Water meters, taps etc.	:	
f)	Any other fixtures	:	

Part -	- C (Extra Items)	:	Amount in ₹
1.	Portico	:	Not applicable being valuation of plot only
2.	Ornamental front door	:	
3.	Sit out / Verandah with steel grills	:	
4.	Overhead water tank	:	
5.	Extra steel / collapsible gates	:	
	Total		

Part -	- D (Amenities)	:	Amount in ₹
1.	Wardrobes	:	Not applicable being valuation of plot only
2.	Glazed tiles	:	
3.	Extra sinks and bathtub	:	
4.	Marble / ceramic tiles flooring	:	
5.	Interior decorations	:	
6.	Architectural elevation works		
7.	Paneling works		
8.	Aluminum works		
9.	Aluminum handrails		
10.	False ceiling		
	Total		

Part -	- E (Miscellaneous)	:	Amount in ₹	
1.	Separate toilet room		Not applicable being valuation of plot only	
2.	Separate lumber room	:		
3.	Separate water tank / sump			
4.	Trees, gardening			
	Total			

Part	- F (Services)		Amount in ₹
1.	Water supply arrangements	:	Not applicable being valuation of plot only
2.	Drainage arrangements	:	
3.	Compound wall	:	
4.	C.B. deposits, fittings etc.	-	
5.	Pavement	-	
	Total		

Government Value

Particulars	Area in Sq. M.	Rate in ₹	Value in ₹
Land	120.00	4,880/-	5,85,600/-

3. TOTAL ABSTRACT OF THE ENTIRE PROPERTY

Part - A	Land	₹ 96,00,000/-
Part - B	Buildings	-
Part – C	Compound Wall	-





Page 9 of 27

Part – D	Amenities	-
Part - E	Pavement	-
Part - F	Services	-
	Fair Market Value In (₹)	₹ 96,00,000/-
	Realizable Value In (₹)	₹ 86,40,000/-
	Distress Sale Value In (₹)	₹ 76,80,000/-
	Insurable Value In (₹)	N.A. as the property is open land
Remarks		

JUSTIFICATION FOR PRICE /RATE

The Market Value of the property is based on facts of markets discovered by us during our enquiries, however the government rate value in this case is less than the market value arrived by us. We are of the opinion that the value arrive by us will prove to be correct if an Auction of the subject property is carried out. As far as Market Value in Index II is concerned, it is not possible to comment on same, may be government rates are fixed by sampling during same point of time in part and whereas, Market values change every month.

In most of the cases the actual deal amount or Transaction value is not reflected in Index II because of various Market practices. As Valuer, we always try to give a value which is correct reflection of actual transaction value irrespective of any factors in market.

METHOD OF VALUATION / APPROACH

Land cost can be estimated using the Sales Comparison Approach or Market Approach by studying recent sales of land close to the subject property, and these sales should be comparable in size and location with subject property.

This approach is most commonly used for real estate properties that are not easily sold like schools, hospitals, government buildings and above type of property.

As the property is a residential land, we have adopted Cost approach for the purpose of valuation. The Price for similar type of property in the nearby vicinity is in the range of ₹ 78,000/- to 82,000/- per Sq. M. As the plot under reference is residential Land, we have adopted ₹ 80,000/- per Sq. M. for the purpose of valuation. Considering the rate with attached report, current market conditions, demand and supply position, Land size, location, sustained demand for residential Plot, all round development of residential application in the locality etc.

The saleability of the property is: Normal

Likely rental values in future in: N.A.

Any likely income it may generate: N.A.



Since 1989

Vastukala Consultants (I)



Page 10 of 27

4. ACTUAL SITE PHOTOGRAPHS

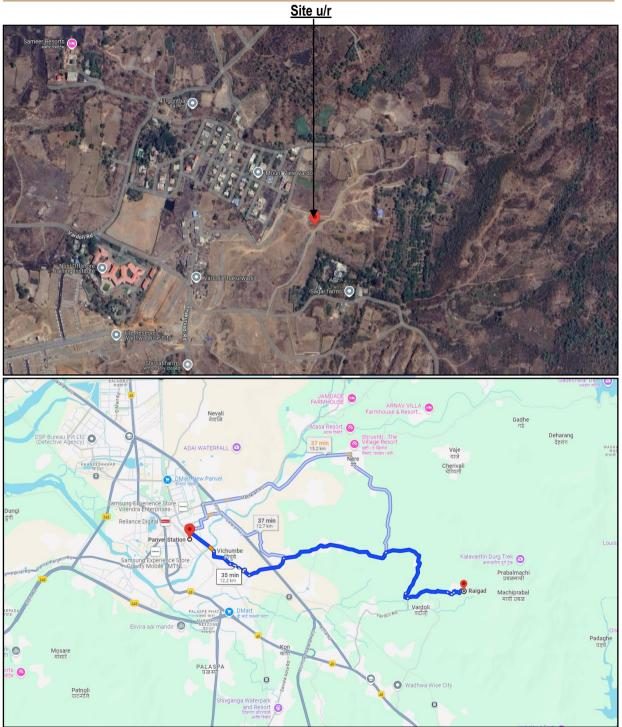








Page 11 of 27



ROUTE MAP OF THE PROPERTY 5.

Longitude Latitude: 18°58'30.7"N 73°12'12.8"E Note: The Blue line shows the route to site from nearest railway station (Panvel – 12.2 KM.)



Since 1989

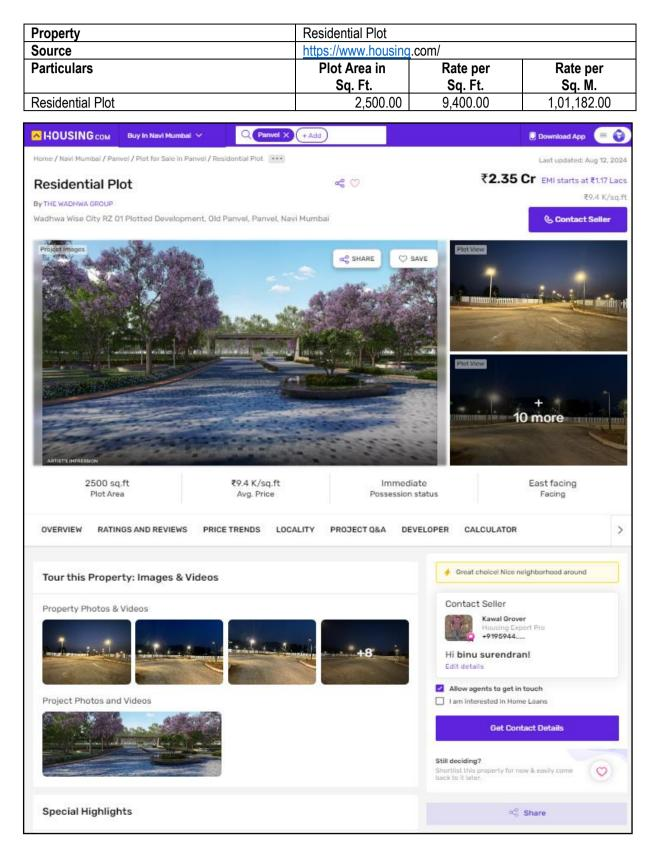


Page 12 of 27

H	6. Department of Re Government	READY REC gistration and of Maharashtra			व मु महाराष्ट्र	द्रांक र् शास	विभा न	ग
		iual Statement बाजारमूल्य दर प		_)			
<u>Home</u>					<u>Valuatior</u>	n Guide	lines Us	ser Manual
Year	2024-2025 Selected District Select Taluka Select Village	Raigad Panvel Mouje : Wardoli - Vis	shesh Niyoj		Language	En	alish	
	Search By	OSurvey No.	€SubZo	ones				
Select	उपविभाग		खुली जमीन	निवासी सदनिक	ग ऑफ़ीस	दुकाने	औद्योगिक	एकक (Rs./)
<u>SurveyNo</u>	35/1 - वने		1850530	0	0	0	0	हेक्टर
<u>SurveyNo</u>	35/2 - गावठाण व		4880	28800	33100	36000	33100	चौ. मीटर
<u>SurveyNo</u>	35/3 - रहिवास व इतर तत्सम वाप -		3890	27800	32000	34800	32000	चौ. मीटर
<u>SurveyNo</u>	35/4 - रहिवास व इतर तत्सम वापर		1945	25900		32400	29800	चौ. मीटर
<u>SurveyNo</u>	35/4/1 - रहिवास व इतर तत्सम वाप		2772100	0	0	0	0	हेक्टर
		1 <u>2</u>						



Price Indicators

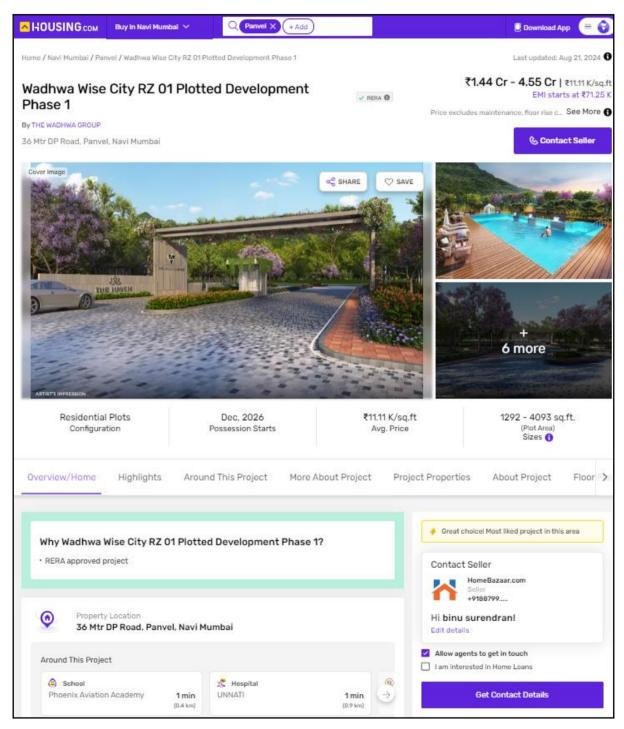




Page 14 of 27

Price Indicators

Residential Plot	Residential Plot			
https://www.housing.	https://www.housing.com/			
Plot Area in	Rate per	Rate per Sg. M.		
		1,19,588.00		
	https://www.housing.	https://www.housing.com/Plot Area inRate perSq. Ft.Sq. Ft.		





Since 1989



An ISO 9001 : 2015 Certified Company

Sales Instances

Property	Residential Plot			
Source	Index No. 2			
Particulars	Land Area in Rate per Sq. M.			
	Sq. M.			
Residential Plot	198.00	75,338.00		

7244398				
7244398 5-08-2024		सूची क.2	दुव्वम निबंधकः सह दु.नि.पनवेल ३	
lote:-Generated Thro	ugh eSearch Module,For original		रस इमारू: 17244/2024	
eport please contact of	concern SRO office.		नोट्णी :	
			Regn:63m	
	गावार	वे नावः बारदोली		
(1)यिलेखाचा प्रकार	करारनामा			
(2)मोबदला	14917000			
(3) बाजारमाथ(भाडेपटटयाच्या बाबतितपटटाकार आकारणी देत्रो की पटटेदार ते नमुद्द करावे)	1062864			
(4) भू-मापन्,पोरहिस्त व घरहमांक(असल्याम्)	-69/6B(भाग),77,78,79/1,79/2/A,79/2/B,79/3(भाग),79/5,8 पनवेल 410206 हा। मिळकतींवर प्रस्तावित असणाऱ्या चाइंस सिरी या प्रस्तुत दस्ताचा विषय असुन त्याचे एकुण क्षेत्रकळ 198.00 चौर कारणाने महाराष्ट्र शासनाच्या नगर विकास खाते,पंजालय हारे दिनांक	1/2,81/3,81/4,81/5+9B,81/6 आर.झेड.01 प्लॉटेड डेव्ललपमेंट ४ न मीटर एवढे आहे. प्रस्तुत वस्तातीव : 20/11/2018 रोजी जारी केलेल्य	ली ,तालुका - पनवेल,जिल्हा रायगड,प्रामपंचायत हृद्द वारयेली येथील स्थि ६,82/1,82/2,82/3,82/4,82/5,82/6,82/7,82/8,82/10,82/13,84/3(म ग्रेवेक्ट ह्या एकात्मिकृत नगर बसाहत प्रकल्पामधील फेज 2 मधील प्लॉट क ल मिळकत ही विशेष बसाहत प्रकल्प तथा एकात्मिकृत नगर बसाहत प्रकल्प 11 अधियुचना क्रमांक टी.पी.एस. 1818/1349/17,क.229/18/20(4)/नवि-1	
	शुल्कामध्ये 50% सुट अपेक्षित असल्या कारणाने तसेच महाराष्ट्र कि 18:02/2019 रोजी जारी केलेल्या पत्र क्रमांक काऽ(मुद्रांक 19/म.क कारणाने प्रस्तुत दस्तावर महाराष्ट्र पुढांक अधिनियम चे अनुन्छेद 25 मुद्रांक शुल्क भरण्यात आलेले आहे आणि इतर संपूर्ण माहिती दस्तात	ल्हा परीषद व पंचायत समिती अधि .22/17/101/219 नुसार महाराष्ट्र : व नुसार देव असलेल्या मुद्रांक शुल त नमुद केल्याध्रमाणे.((Survey :	धेनियम 1961 चे कलम 158 चे पोटकलम 1 अन्यये आणि तो. म. ति. च. म मुद्रांक अधिनियमचे कलम 9-अ अन्यये जिल्हा परिषद करामध्ये मुद्धा 50% कात 50% सवलत घेउन एकुण 3%(2.5% मुख मुद्रांक शुल्फ + 0.5% जि	
(5) क्षेत्रफड	198.00 चौ.मीटर			
(6)भाकारणी किंवा जुडी देण्यात असेल तेष्ठा.				
(?) दालपेवन करन देगा- या लिङ्ग ठेवण-या पञ्चवराचे नाव किया दिवाणी न्यायालयाचा दुकुमनामा किया आदेश असल्यास, प्रतियादिवे नाव व पता.	इमारतीचे नावः प्लॅटीना, ब्लॉक ने: प्लॉट क्रमांक सी - 59, बांझ कुर्ला कॉम्प्लेक्स, रे	ोड ने: बांडा पूर्व, मुंबई, महाराष्ट्र, मुंबई, पि स्नन अँड इन्फास्ट्राक्क प्राययहेट लिमिटेड त	ग्फें संचालक श्री मनोहर छाहिया तफें मुखत्यार जितेंद्र गायकवाड वय-३। पता-प्लॉट ने: ऑॉ	
(8)हस्तऐवज कहन चेणा- या पक्षकात्तचे व किंवा दिवाणी-चायात्मयाच्च हुकुमनामा किंवा आदेश असल्यास,प्रतियादिवे नाव व पता			र, स्लॉक ने: फलपवाड़ी, रोड ने: मालाड पूर्व, मुंबई, महाराष्ट्र, मुंबई, फिन कोड:-400097 फे २, स्लॉक ने: पलगावाडी, रोड ने: मालाड पूर्व, मुंबई, महाराष्ट्र, मुंबई, पिन कोड:-400097 पे	
(9) दासऐवन करन दिल्याचा दिसांक	22/08/2024			
(10)दस्त नोंदणी फेल्पाचा दिनांक	22/08/2024			
(11)अनुब्रमांक,खंड व पृष्ठ	17244/2024			
(12)बाजासाथावन्नमाणे मुद्रांक शुल्क	447600			
(13)बाजासाधावनाणे नोंदणी शुल्क	30000			
(14)जेव				
मुल्पांकनासाठी विद्यागत घेतलेला तपशील:-:				
मुद्रांक शुल्क आकारताना निषडलेला अनुष्प्रेद :-:			es annexed to it, or any rural area within the limits of the Mur se (i), or the Influence Areas as per the Annual Statement of R	



Since 1989



An ISO 9001 : 2015 Certified Company

Sales Instances

Property	Residential Plot			
Source	Index No. 2			
Particulars	Land Area in Rate per Sq. M.			
	Sq. M.			
Residential Plot	112.50	68,596.00		

8/2024, 11:28	igr_17225
7225398 IS-08-2024 Note:-Generated Through eSearch	सूची क्र.2 दुव्यम नियंधकः सह दु.नि.पनवेल 3 दल ब्रमांकः 17225/2024
fodule,For original report please ontact concern SRO office.	ਸੀਟੋਯੀ: Regni53m
	गावाचे नाव: वाखोली
(1)विलेखाचा प्रकार	करारनामा
(2)मोबदला	7717100
(3) याजारुमाव(भाडेपटटयाच्या यायतितपटटाकार आकारणी देतो की पटटेदार ते नमुद्द कग्रवे)	603900
(4)भूमापन, पोर्टीहस्सा व चाउम्पांक(असल्यास)	1) पालियेचे नाव:एयगडडतर वर्णन :, इतर माहिती: विभाग 35/2, सर - 4880/- प्रती चौ. मी मौजे - वारखेली,तालुख - पनवेल,तिल्हा - रायगड,प्रामपंचायत हइ - वारखेली वेगील स्थित सप्टेंगप क्रमांक - 70/2,70/3,71,1,4ग7,71,2ए,4ग7,71/3,4717 पनवेल - 410206 इग्रा मिळळतींवर प्रस्तावित असणाऱ्या चाईस सिरी आर.झेड.02 प्लॉय्ड डेव्हलपेंट प्रोतेच्छ हा। एकासिकुत नगर वसाहत प्रकल्पामधील फेज - 1 मधील प्लॉट क्रमांक आर.झेड.2-41 हा या प्रस्तुत दस्ताचा विषय असुन त्याचे एकुण क्षेत्रफळ - 112.50 चौरस मीव्ट एवडे आहे. प्रस्तुत दस्ताचा विषय असुन त्याचे एकुण क्षेत्रफळ - 112.50 चौरस मीव्ट एवडे आहे. प्रस्तुत दस्तावील मिळळत ही विरोध वसाहत प्रकल्प तथा एकासियुत नगर वसाहत प्रकल्पाओर्गते ते असल्या कारणाने महाराष्ट्र शासताच्या नगर विकास खाते,पंजालय ढारे दिनांक 20/11/2018 रोनी जारी केलेल्या आधिवुचना क्रमांक दी.पी.एस.1818/1349/प्र.क 229/18/20(4)/नवि-13 अन्यये देय पुढांक सुल्कामध्ये 50% सुट अपेक्षित असल्या कारणाने तसेच महाराष्ट्र जिल्हा परीषद व पंचायत समिती अधिनियम 1961 चे कलम 158 चे पोटकल्या पत्र क्रमांक कर5/पुत्रांछ19/ प्र.क.22/17/101/219 रोनी जारी केलेल्या पत्र क्रमांक कर5/पुत्रांछ19/ प्र.क.22/17/101/219 रुत्तर महाराष्ट्र प्रितंक आत्वेल कारणाने प्रस्तुत दस्ताय महाराष्ट्र प्रुतंक अधिनियम चे अनुचछेद 25-च कुसार देथ आसलेल्या कारणाने प्रस्तुव स्प्राव्ह प्रत्याच प्रसाय प्रत्या अधिनिय चे अनुचछेद 25-च कुसार देथ आसलेल्या क्रारणां प्रतंत्र ठा% सप्रवत प्राय्त प्रत्राक अधिनिय चे अनुचछेद 25-च कुला ह्यांक रुत्विक असल्या कारणाने प्रस्तुत य्स्तावर महाराष्ट्र प्रयुत अधिनिय चे अनुचछेद दर्श-च कुलार देश मालेल्या क्रारणा प्रत्र क्राक्त प्रत्या क्रयचे जिल्हा भारपात आलेले ओडे आणि इतर संपूर्ण माहिती दस्तात नपुर केल्याप्राणे.((Survey Number : 70/2, 70/3, 71,1,PT, 71,2A,PT, 71/3,PT ;))
(5) म्रेजकळ	112.50 चौ.मीटर
(6)माकारणी किंवा जुडी देण्यात असेल तेव्हा.	
(7) ट्रस्टपेवन करून देणा.चा शिहूल वेषणा. या पक्षकराचे नाव किंचा दियागी न्यायालयाचा हुकुम्मामा किंवा आहेत असाल्यास, प्रतिवादिचे नाव व पत्ता.	1): नायः-नाभवा कंस्ट्राजन अंड इन्सरस्प्रयद प्रायलेट शिमिटेड तर्के अभिकृत हस्ताक्षस्वतां संचालक भी मनोहर छाडिया तर्के कयुगीजवादाकरीता कुलनुकत्यार भी जितेंद्र गावकवाड थवः.31 पताः-पार्ट नं: अधिक मं 301, पाळा नं: तिराप पत्रला, इमादरीये नारः जांदीमा, जांक नं: जांट प्रनोक सी – 59, बांठा - पुर्व, मुंबई, रोड ने: बांठा कुर्मा कॅम्विफेस, नहाराष्ट्र, मुंबई, पित कोड-400098 पॅन नं:-AAACW5077 2): नायः-र्वजपुष्पका प्रायटीव प्रायलेट शिमिटेड तर्क मुख्यपार संयुप्त वाभावा कंस्ट्राव्यन अंड इन्फास्ट्रवय प्रायलेट लिपिटेड तर्के संचालक भी मनोहर ाडाविया तर्क मुख्यपार वित्ते प्रायल्या कया. वा कार्य्यात्र प्रताल क्रिय 1.58, माळा नं:-, इमात्रीचे नायः रान्नी कॉपिटेट पार्क, क्योंक नं: क्योंगा, सांस्टाकू म.पुर्व मुंबई, रोड नं: सी. एस. दी. रोड , महाराष्ट्र, मुंबई, पिन कोड:-400098 पॅन नं:-AACCV46571K
/api.mal-value.co.in:5001/lgrScarch/66cna5983	ffe:7=06652253f6
/2024, 11:28	igr_17225
(8)दस्तऐवन करन घेणा-या पक्षकाराचे व	अप्रायमण्ड 1): नावः-अर्थितः वादव वयः-44; प्रताः-फॉट नं: फ्लॅट नं:154 , माळा नं: -, इमारतीचे नावः सालासर सिटी सी
किया दिवाणी न्यायालवाचा हुकुमनामा किया आदेश असल्यास,प्रतिवादिचे नाव व पत्ता	ध्वर्तीक, क्लॉक नं: मिवास रोड, रोड नं: झोटवाग, जयपुर, राजस्थाम, राजस्थाम, जयपुर, पिन कोड:-302012 पॅन नं:-ABDPY3334R
(१) दस्तऐवज कहन दिल्याचा दिनांक	22/08/2024
(10)इस्त नोंहणी केल्याचा दिनांक	22/08/2024
and a second	17225/2024
/ । । असलमांक संह र पह	
(11)अमुक्रमांक,खंड व पृष्ठ (12)खाजारभाषाद्रमणो मदांक जल्क	231600
(12)बानारभाषाज्ञमाणे मुद्रांक शुल्क	231600



Since 1989



As a result of my appraisal and analysis, it is my considered opinion that the present Market value of the above property in the prevailing condition with aforesaid specifications is as follows:

Particulars	Fair Market Value In (₹)	Realizable Value In (₹)	Distress Sale Value In (₹)
Residential Land	96,00,000/-	86,40,000/-	76,80,000/-
Place: Mumbai			
Date: 26.08.2024			
For VASTUKALA CO	NSULTANTS (I) PVT. I	ID.	TM
Director	Auth. Si	gn.	
Manoj Chalikwar Govt. Reg. Valuer Chartered Engineer (Indi Reg. No. IBBI/RV/07/201 SBI Empanelment No.: S	8/10366		
The undersigned has inspe	ected the property detailed	in the Valuation Report dat	ed
on	We are satisfied that the	e fair and reasonable marke	et value of the property is
₹	(Rupees		
	on	ly).	
	0	·y).	
Data			
Date			Signature
		(Name & Desigr	nation of the Inspecting Official/s)
Countersigned (BRANCH MANAGER)			
	En	closures	

Enclosures			
Declaration-cum-undertaking from the valuer (Annexure- IV)	Attached		
Model code of conduct for valuer - (Annexure - V)	Attached		



Since 1989



Page 18 of 27

(Annexure-IV)

7. DECLARATION-CUM-UNDERTAKING

- I, Manoj Chalikwar son of Shri. Baburao Chalikwar do hereby solemnly affirm and state that:
 - I am a citizen of India. a)
 - b) I will not undertake valuation of any assets in which I have a direct or indirect interest or become so interested at any time during a period of three years prior to my appointment as valuer or three years after the valuation of assets was conducted by me.
 - The information furnished in my valuation report dated 26.08.2024 is true and c) correct to the best of my knowledge and belief and I have made an impartial and true valuation of the property.
 - I/ my authorized representative has personally inspected the property on d) 22.08.2024. The work is not sub - contracted to any other valuer and carried out by myself.
 - Valuation report is submitted in the format as prescribed by the bank. e)
 - I have not been depanelled / delisted by any other bank and in case any such f) depanelment by other banks during my empanelment with you, I will inform you within 3 days of such depanelment.
 - I have not been removed / dismissed from service / employment earlier. g)
 - I have not been convicted of any offence and sentenced to a term of h) imprisonment
 - I have not been found guilty of misconduct in my professional capacity. i)
 - I have not been declared to be unsound mind j)
 - I am not an undischarged bankrupt, or has not applied to be adjudicated as a k) bankrupt;
 - I am not an undischarged insolvent. I)

Since 1989

m) I have not been levied a penalty under section 271J of Income-tax Act, 1961 (43 of 1961) and time limit for filing appeal before Commissioner of Income-tax (Appeals) or Income-tax Appellate Tribunal, as the case may be has expired, or such penalty has been confirmed by Income-tax Appellate Tribunal, and five years have not elapsed after levy of such penalty





- n) I have not been convicted of an offence connected with any proceeding under the Income Tax Act 1961, Wealth Tax Act 1957 or Gift Tax Act 1958 and
- o) My PAN Card number as applicable is AERPC9086P
- p) I undertake to keep you informed of any events or happenings which would make me ineligible for empanelment as a valuer
- I have not concealed or suppressed any material information, facts and records and I have made a complete and full disclosure
- r) I have read the Handbook on Policy, Standards and procedure for Real Estate Valuation, 2011 of the IBA and this report is in conformity to the "Standards" enshrined for valuation in the Part B of the above handbook to the best of my ability.
- s) I have read the International Valuation Standards (IVS) and the report submitted to the Bank for the respective asset class is in conformity to the "Standards" as enshrined for valuation in the IVS in "General Standards" and "Asset Standards" as applicable. The valuation report is submitted in the prescribed format of the bank.
- I abide by the Model Code of Conduct for empanelment of valuer in the Bank. (Annexure V - A signed copy of same to be taken and kept along with this declaration)
- u) I am valuer registered with Insolvency & Bankruptcy Board of India (IBBI)
- v) My CIBIL Score and credit worthiness is as per Bank's guidelines.
- w) I am the Director of the company, who is competent to sign this valuation report.
- I will undertake the valuation work on receipt of Letter of Engagement generated from the system (i.e. LLMS / LOS) only.
- y) Further, I hereby provide the following information.

Since 1989





An ISO 9001 : 2015 Certified Company

Page 20 of 27

Sr. No.	Particulars	Valuer comment
1	Background information of the asset being valued;	The property is being purchased by Mr. Avanish Kumar Yadav & Mrs. Deepa Ghosh from Agreement for Sale, Reg. No. 11241/2024 dated 10.06.2024 between Wadhwa Construction And Infrastructure Private Limited (Promoter No. 1) AND Valuable Properties Private Limited (Promoter No. 2)
2	Purpose of valuation and appointing authority	As per the request from State Bank of India, RASMECCC Panvel to assess Fair Market Value of the property for banking purpose.
3	Identity of the Valuer and any other experts involved in the valuation;	Manoj Chalikwar– Regd. Valuer Rajesh Ghadi - Valuation Engineer Binu Surendran – Technical Manager Akhilesh Yadav – Technical Manager
4	Disclosure of Valuer interest or conflict, if any;	We have no interest, either direct or indirect, in the property valued. Further to state that we do not have relation or any connection with property owner / applicant directly or indirectly. Further to state that we are an independent Valuer and in no way related to property owner / applicant
5	Date of appointment, valuation date and date of report;	Date of Appointment – 22.08.2024 Valuation Date – 26.08.2024 Date of Report – 26.08.2024
6	Inspections and/or investigations undertaken;	Physical Inspection done on 22.08.2024
7	Nature and sources of the information used or relied upon;	 Market Survey at the time of site visit Ready Reckoner rates / Circle rates Enquiries with Real estate consultants Existing data of Valuation assignments carried out by us
8	Procedures adopted in carrying out the valuation and valuation standards followed;	Comparative Sales Method (for Land component)
9	Restrictions on use of the report, if any;	This valuation is for the use of the party to whom it is addressed and for no other purpose. No responsibility is accepted to any third party who may use or rely on the whole or any part of this valuation. The valuer has no pecuniary interest that would conflict with the proper valuation of the property.
10	Major factors that were taken into account during the valuation.	Current market conditions, demand and supply position, residential land size, location, sustained demand for residential land, all round development of residential application in the locality etc.
11	Major factors that were taken into account during the valuation.	Nil
12	Caveats, limitations, and disclaimers to the extent they explain or elucidate the limitations faced by valuer, which shall not be for the purpose of limiting his responsibility for the valuation report.	Attached



Since 1989



An ISO 9001 : 2015 Certified Company

8. ASSUMPTIONS, DISCLAIMERS, LIMITATIONS & QUALIFICATIONS

Value Subject to Change

The subject appraisal exercise is based on prevailing market dynamics as on **26th August 2024** and does not take into account any unforeseeable developments which could impact the same in the future.

Our Investigations

We are not engaged to carry out all possible investigations in relation to the subject property. Where in our report we identify certain limitations to our investigations, this is to enable the reliant party to instruct further investigations where considered appropriate or where we recommend as necessary prior to reliance. Vastukala Consultants India Pvt. Ltd. (VCIPL) is not liable for any loss occasioned by a decision not to conduct further investigations.

Assumptions

Assumptions are a necessary part of undertaking valuations. VCIPL adopts assumptions for the purpose of providing valuation advise because some matters are not capable of accurate calculations or fall outside the scope of our expertise, or out instructions. The reliant party accepts that the valuation contains certain specific assumptions and acknowledge and accept the risk of that if any of the assumptions adopted in the valuation are incorrect, then this may have an effect on the valuation.

Information Supplied by Others

The appraisal is based on the information provided by the client. The same has been assumed to be correct and has been used for appraisal exercise. Where it is stated in the report that another party has supplied information to VCIPL, this information is believed to be reliable but VCIPL can accept no responsibility if this should prove not to be so.

Future Matters

To the extent that the valuation includes any statement as to a future matter, that statement is provided as an estimate and/or opinion based on the information known to VCIPL at the date of this document. VCIPL does not warrant that such statements are accurate or correct.

Map and Plans

Any sketch, plan or map

this report is included to assist the reader while visualizing the property and assume no responsibility in connection with such matters.

Vastukala Consultants (I)



Since 1989



Site Details

Based on inputs received from Client's representative and site visit conducted, we understand that the subject property is currently a contiguous and residential land parcel admeasuring **120.00 Sq. M.** The property is owned by **Mr. Avanish Kumar Yadav & Mrs. Deepa Ghosh**. At present, the property is Owner Occupied. Further, VCIPL has assumed that the subject property is free from any encroachment and is available as on the date of the appraisal.

Property Title

Based on our discussion with the Client, we understand that the property is in the name of **Mr. Avanish Kumar Yadav & Mrs. Deepa Ghosh.** For the purpose of this appraisal exercise, we have assumed that the subject property has a clear title and is free from any encumbrances, disputes and claims. VCIPL has made no further enquiries with the relevant local authorities in this regard and does not certify the property as having a clear and marketable title. Further, no legal advice regarding the title and ownership of the subject property has been obtained for the purpose of this appraisal exercise. It has been assumed that the title deeds are clear and marketable.

Environmental Conditions

We have assumed that the subject property is not contaminated and is not adversely affected by any existing or proposed environmental law and any processes which are carried out on the property are regulated by environmental legislation and are properly licensed by the appropriate authorities.

Town Planning

The permissible land use, zoning, achievable FSI, area statement adopted for purpose of this valuation is based on the information provided by the Client's representative and the same has been adopted for this valuation purpose. VCIPL has assumed the same to be correct and permissible. VCIPL has not validated the same from any authority.

Area

Based on the documents, we understand that the subject property is contiguous and residential land parcel admeasuring **120.00 Sq. M**.

Condition & Repair

In the absence of any information to the contrary, we have assumed that there are no abnormal ground conditions, nor archaeological remains present which might adversely affect the current or future occupation, development or value of the property. The property is free from rat, infestation, structural or latent defect. No currently known deleterious or hazardous materials or suspect techniques will be used in the construction of or subsequent alteration or additions to the property and comments made in the property details do not purport to

Vastukala Consultants (I)



Since 1989



express an opinion about, or advise upon, the condition of uninspected parts and should not be taken as making an implied representation or statement about such parts.

Valuation Methodology

For the purpose of this valuation exercise, the valuation methodology used is cost approach.

The cost approach is a Real Property Valuation method which considers the value of a property as the cost of the land plus the replacement cost of the building (construction costs) minus the physical and functional depreciation.

This approach is most commonly used for real estate properties that are not easily sold like schools, hospitals, government buildings and above type of property.

Land cost can be estimated using the Sales Comparison Approach by studying recent sales of land close to the subject property, and these sales should be comparable in size and location with subject property.

There are different ways to estimate replacement costs, the most common being finding out the cost to build a square foot of comparable properties multiplied by the total square footage of the building. The cost approach is commonly used for Industrial purpose, Industrial Building and properties mentioned above.

Where reliance has been placed upon external sources of information in applying the valuation methodologies, unless otherwise specifically instructed by Client and/or stated in the valuation, VCIPL has not independently verified that information and VCIPL does not advise nor accept it as reliable. The person or entity to whom the report is addressed acknowledges and accepts the risk that if any of the unverified information in the valuation is incorrect, then this may have an effect on the valuation.

Not a Structural Survey

We state that this is a valuation report and not a structural survey.

Since 1989

Other

All measurements, areas and ages quoted in our report are approximate.

Legal

We have not made any allowances with respect to any existing or proposed local legislation relating to taxation on realization of the sale value of the subject property. VCIPL is not required to give testimony or to appear in court by reason of this appraisal report, with reference to the property in question, unless arrangement has been made thereof. Further, no legal advice on any aspects has been obtained for the purpose of this appraisal exercise.

Property specific assumptions

Based on inputs received from the client and site visit conducted, we understand that the subject property owner occupied, contiguous and residential land parcel admeasuring **120.00 Sq. M.**

An ISO 9001 : 2015 Certified Company

Vastukala Consultants (I)





9. ASSUMPTIONS, CAVEATS, LIMITATION AND DISCLAIMERS

- We assume no responsibility for matters of legal nature affecting the property appraised or the title 1. thereto, nor do we render our opinion as to the title, which is assumed to be good and marketable.
- 2. The property is valued as though under responsible ownership.
- 3. It is assumed that the property is free of liens and encumbrances.
- 4. It is assumed that there are no hidden or unapparent conditions of the subsoil or structure that would render it more or less valuable. No responsibility is assumed for such conditions or for engineering that might be required to discover such factors.
- 5. There is no direct/ indirect interest in the property valued.
- 6. The rates for valuation of the property are in accordance with the Govt. approved rates and prevailing market rates.



Since 1989



(Annexure - V)

10. MODEL CODE OF CONDUCT FOR VALUERS

Integrity and Fairness

- 7. A valuer shall, in the conduct of his/its business, follow high standards of integrity and fairness in all his/its dealings with his/its clients and other valuers.
- 8. A valuer shall maintain integrity by being honest, straightforward, and forthright in all professional relationships.
- 9. A valuer shall endeavour to ensure that he/it provides true and adequate information and shall not misrepresent any facts or situations.
- 10. A valuer shall refrain from being involved in any action that would bring disrepute to the profession.
- 11. A valuer shall keep public interest foremost while delivering his services.

Professional Competence and Due Care

- 12. A valuer shall render at all times high standards of service, exercise due diligence, ensure proper care and exercise independent professional judgment.
- 13. A valuer shall carry out professional services in accordance with the relevant technical and professional standards that may be specified from time to time.
- 14. A valuer shall continuously maintain professional knowledge and skill to provide competent professional service based on up-to-date developments in practice, prevailing regulations / guidelines and techniques.
- 15. In the preparation of a valuation report, the valuer shall not disclaim liability for his/its expertise or deny his/its duty of care, except to the extent that the assumptions are based on statements of fact provided by the company or its auditors or consultants or information available in public domain and not generated by the valuer.
- 16. A valuer shall not carry out any instruction of the client insofar as they are incompatible with the requirements of integrity, objectivity and independence.
- 17. A valuer shall clearly state to his client the services that he would be competent to provide and the services for which he would be relying on other valuers or professionals or for which the client can have a separate arrangement with other valuers.

Independence and Disclosure of Interest

Since 1989

- 18. A valuer shall act with objectivity in his/its professional dealings by ensuring that his/its decisions are made without the presence of any bias, conflict of interest, coercion, or undue influence of any party, whether directly connected to the valuation assignment or not.
- 19. A valuer shall not take up an assignment if he/it or any of his/its relatives or associates is not independent in terms of association to the company.





- 20. A valuer shall maintain complete independence in his/its professional relationships and shall conduct the valuation independent of external influences.
- 21. A valuer shall wherever necessary disclose to the clients, possible sources of conflicts of duties and interests, while providing unbiased services.
- 22. A valuer shall not deal in securities of any subject company after any time when he/it first becomes aware of the possibility of his / its association with the valuation, and in accordance with the Securities and Exchange Board of India (Prohibition of Insider Trading)Regulations,2015 or till the time the valuation report becomes public, whichever is earlier.
- 23. A valuer shall not indulge in "mandate snatching" or offering "convenience valuations" in order to cater to a company or client's needs.
- 24. As an independent valuer, the valuer shall not charge success fee.
- 25. In any fairness opinion or independent expert opinion submitted by a valuer, if there has been a prior engagement in an unconnected transaction, the valuer shall declare the association with the company during the last five years.

Confidentiality

26. A valuer shall not use or divulge to other clients or any other party any confidential information about the subject company, which has come to his / its knowledge without proper and specific authority or unless there is a legal or professional right or duty to disclose.

Information Management

- 27. A valuer shall ensure that he/ it maintains written contemporaneous records for any decision taken, the reasons for taking the decision, and the information and evidence in support of such decision. This shall be maintained so as to sufficiently enable a reasonable person to take a view on the appropriateness of his /its decisions and actions.
- 28. A valuer shall appear, co-operate and be available for inspections and investigations carried out by the authority, any person authorised by the authority, the registered valuers organisation with which he/it is registered or any other statutory regulatory body.
- 29. A valuer shall provide all information and records as may be required by the authority, the Tribunal, Appellate Tribunal, the registered valuers organisation with which he/it is registered, or any other statutory regulatory body.
- 30. A valuer while respecting the confidentiality of information acquired during the course of performing professional services, shall maintain proper working papers for a period of three years or such longer period as required in its contract for a specific valuation, for production before a regulatory authority or for a peer review. In the event of a pending case before the Tribunal or Appellate Tribunal, the record shall be maintained till the disposal of the case.

Vastukala Consultants (I) Pvt. Ltd.



Since 1989



Gifts and hospitality:

- 31. A valuer or his / its relative shall not accept gifts or hospitality which undermines or affects his independence as a valuer.
- 32. Explanation: For the purposes of this code the term 'relative' shall have the same meaning as defined in clause (77) of Section 2 of the Companies Act, 2020.
- 33. A valuer shall not offer gifts or hospitality or a financial or any other advantage to a public servant or any other person with a view to obtain or retain work for himself / itself, or to obtain or retain an advantage in the conduct of profession for himself / itself.

Remuneration and Costs.

- 34. A valuer shall provide services for remuneration which is charged in a transparent manner, is a reasonable reflection of the work necessarily and properly undertaken, and is not inconsistent with the applicable rules.
- 35. A valuer shall not accept any fees or charges other than those which are disclosed in a written contract with the person to whom he would be rendering service.

Occupation, employability and restrictions.

- 36. A valuer shall refrain from accepting too many assignments, if he/it is unlikely to be able to devote adequate time to each of his/ its assignments.
- 37. A valuer shall not conduct business which in the opinion of the authority or the registered valuer organisation discredits the profession.

Miscellaneous

- 38. A valuer shall refrain from undertaking to review the work of another valuer of the same client except under written orders from the bank or housing finance institutions and with knowledge of the concerned valuer.
- 39. A valuer shall follow this code as amended or revised from time to time.

For VASTUKALA CONSULTANTS (I) PVT. LTD.

Director

Auth. Sign.

Vastukala Consultants (I) Pvt.

Manoj Chalikwar Govt. Reg. Valuer Chartered Engineer (India) Reg. No. IBBI/RV/07/2018/10366 SBI Empanelment No.: SME/TCC/2021-22/86/3

Since 1989



