

# Vastukala Consultants (I) Pvt. Ltd.

www.vastukala.co.in

# Valuation Report of the Immovable Property



Details of the property under consideration:

Name of Owner: Shri.Pramod Ashok Murkewar & Sau,Shital Pramod Murkewar

Residential Land and Proposed Bungalow on **Plot No. 15 +16**, Survey No.29/1/A/1, Opposite Sadguru Kirana and General Store, Nashik Puna Road, Village – Chehedi Budruk, Taluka – Nashik, District – Nashik, Pin Code – 422 101, State - Maharashtra, Country – India.

Longitude Latitude: 19°56'35.0"N 73°51'10.5"E

## Intended User: Bank of Baroda Dwarka Circle Branch

Time Square Building, Dwarka Circle, Nashik, PIN – 422 011, State - Maharashtra, Country - India.



Nashik: 4, 1st Floor, Madhusha Elite, Vrundavan Nagar, Jatra-Nandur Naka Link Road, Adgaon, Nashik-422003 (M.S.), INDIA

Email: nashik@vastukala..co.in | Tel : +91 253 4068262/98903 80564

Our Pan India Presence at:

Q Aurangabad 
 Q Pune
 Q
 Q
 Q
 Q
 Q
 Q
 Q
 Q
 Q
 Q
 Q
 Q
 Q
 Q
 Q
 Q
 Q
 Q
 Q
 Q
 Q
 Q
 Q
 Q
 Q
 Q
 Q
 Q
 Q
 Q
 Q
 Q
 Q
 Q
 Q
 Q
 Q
 Q
 Q
 Q
 Q
 Q
 Q
 Q
 Q
 Q
 Q
 Q
 Q
 Q
 Q
 Q
 Q
 Q
 Q
 Q
 Q
 Q
 Q
 Q
 Q
 Q
 Q
 Q
 Q
 Q
 Q
 Q
 Q
 Q
 Q
 Q
 Q
 Q
 Q
 Q
 Q
 Q
 Q
 Q
 Q
 Q
 Q
 Q
 Q
 Q
 Q
 Q
 Q
 Q
 Q
 Q
 Q
 Q
 Q
 Q
 Q
 Q
 Q
 Q
 Q
 Q
 Q
 Q
 Q
 Q
 Q
 Q
 Q
 Q
 Q
 Q
 Q
 Q
 Q
 Q
 Q
 Q
 Q
 Q
 Q
 Q
 Q
 Q
 Q
 Q
 Q
 Q
 Q
 Q
 Q
 Q
 Q
 Q
 Q
 Q
 Q
 Q
 Q
 Q
 Q
 Q
 Q
 Q
 Q
 Q
 Q
 Q
 Q
 Q
 Q
 Q
 Q
 Q
 Q
 Q
 Q
 Q
 Q
 Q
 Q
 Q
 Q
 Q
 Q
 Q
 Q
 Q
 Q
 Q
 Q
 Q
 Q
 Q
 Q
 Q
 Q
 Q
 Q
 Q
 Q
 Q
 Q
 Q
 Q
 Q
 Q
 Q
 Q
 Q
 Q
 Q
 Q
 Q
 Q
 Q
 Q
 Q
 Q
 Q
 Q
 Q
 Q
 Q
 Q
 Q
 Q
 Q
 Q
 Q
 Q
 Q
 Q
 Q
 Q
 Q
 Q
 Q
 Q
 Q
 Q
 Q
 Q
 Q
 Q
 Q
 Q
 Q
 Q
 Q
 Q
 Q
 Q
 Q
 Q
 Q
 Q
 Q
 Q
 Q
 Q
 Q
 Q
 Q
 Q
 Q
 Q
 Q
 Q
 Q
 Q
 Q
 Q
 Q
 Q
 Q
 Q
 Q
 Q
 Q
 Q
 Q
 Q
 Q
 Q
 Q
 Q
 Q
 Q
 Q
 Q
 Q
 Q
 Q
 Q
 Q
 Q
 Q
 Q
 Q
 Q
 Q
 Q
 Q
 Q
 Q
 Q
 Q
 Q
 Q
 Q
 Q
 Q
 Q
 Q
 Q
 Q
 Q
 Q
 Q
 Q
 Q
 Q
 Q
 Q
 Q
 Q
 Q
 Q
 Q
 Q
 Q
 Q
 Q
 Q
 Q
 Q
 Q
 Q
 Q
 Q
 Q
 Q
 Q
 Q
 Q
 Q
 Q
 Q
 Q
 Q
 Q
 Q
 Q
 Q

Nanded

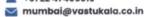
Mumbai


Raipur Jaipur

### Regd. Office

B1-001, U/B Floor, BOOMERANG, Chandivali Farm Road, Powai, Andheri East, **Mumbai**:400072, (M.S), India









# Vastukala Consultants (I) Pvt. Ltd.

Valuation Report : BOB/ Dwarka Circle Branch / Shri.Pramod Ashok Murkewar (011047/2308042) Page 2 of 27

Vastu/Nashik/09/2024/011047/2308042 04/12-48-CCBS

Date: 04.09.2024

## 1. VALUATION OPINION REPORT

This is to certify that the property bearing Residential Land and Proposed Bungalow on Plot No. 15 +16. Survey No.29/1/A/1 ,Opposite Sadguru Kirana and General Store, Nashik Puna Road, Village - Chehedi Budruk, Taluka – Nashik, District – Nashik, Pin Code – 422 101, State - Maharashtra, Country – India. belongs to Shri.Pramod Ashok Murkewar & Sau.Shital Pramod Murkewar

Boundaries of the property.

Plot No. 15 +16
Survey No.29/1/B/1 of Plot No. 4
7.5-Meter-Wide Colony Road
Plot No. 14
7.5-Meter-Wide Colony Road

Considering various parameters recorded, existing economic scenario, and the information that is available with reference to the development of neighborhood and method selected for valuation, we are of the opinion that, the property premises can be assessed and Fair Market Value for this particular purpose at ₹ 1,35,15,390.00 (Rupees One Crore Thirty Five Lakh Fifteen Thousand Three Hundred Ninety Only) As per Site Inspection Work Yet Not Started on Site.

The valuation of the property is based on the documents produced by the concern. Legal aspects have not been taken into considerations while preparing this valuation report.

Hence certified

# For VASTUKALA CONSULTANTS (I) PVT. LTD.

Manoi Chalikwar

Digitally signed by Manoj Chalikwar DN: cn=Manoj Chalikwar, o=Vastukala Consultants (I) Pvt. Ltd., ou=Mumbai, email=manoj@vastukala.org, c=IN Date: 2024.09.04 17:50:01 +05'30'

Director

Manoj B. Chalikwar

Registered Valuer Chartered Engineer (India)

Reg. No. CAT-I-F-1763

Reg. No. IBBI/RV/07/2018/10366

BOB Empanelment No.: ZO:MZ:ADV:46:941



Nashik: 4, 1st Floor, Madhusha Elite, Vrundavan Nagar, Jatra-Nandur Naka Link Road, Adgaon, Nashik-422003 (M.S.), INDIA

Email: nashik@vastukala..co.in | Tel : +91 253 4068262/98903 80564

Our Pan India Presence at:

Nanded Mumbai

Nashik Rajkot Quana Aurana A

Thane Ahmedabad Delhi NCR ○ Indore

Raipur Jaipur

Regd. Office

B1-001, U/B Floor, BOOMERANG, Chandivali Farm Road, Powai, Andheri East, Mumbal: 400072, (M.S), India



mumbai@vastukala.co.in www.vastukala.co.in

Vastukala Consultants (I) Pvt. Ltd.

B1-001, U/B Floor, Boomerang, Chandivali Farm Road, Powai, Andheri (East), Mumbai - 400 072

To,

The Chief Manager, Bank of Baroda

**Dwarka Circle Branch** 

Time Square Building, Dwarka Circle, Nashik, PIN – 422 011, State - Maharashtra, Country - India.

# **VALUATION REPORT (IN RESPECT OF LAND AND BUNGALOW)**

	General		
1.	Purpose for which the valuation is made	:	As per the request from Bank of Baroda, Dwarka Circle Branch to assess Fair market value of the property for banking purpose
2.	a) Date of inspection	:	28.08.2024
	b) Date on which the valuation is made	:	04.09.2024
3.	List of documents produced for perusal		
	town Planning Department, Nashik 3. Copy of NA Order Letter No.4/191/	Mu 200 Date	3 Dated.06.10.2003, issued by Collector Office, Nashik. ad 02.07.2004, Nashik Municipal Corporation, Nashik.
4.	Name of the owner(s) and his / their address (es) with Phone no. (details of share of each owner in case of joint ownership)		Shri.Pramod Ashok Murkewar & Sau.Shital Pramod Murkewar  Address: Residential Land and Proposed Bungalow of Plot No. 15 +16, Survey No.29/1/A/1, Opposite Sadgure Kirana and General Store, Nashik Puna Road, Village Chehedi Budruk, Taluka – Nashik, District – Nashik, Pin Code – 422 101, State - Maharashtra, Country – India  Contact Person:





The property is located in a developing Residential area having good infrastructure, well connected by road and train. The immovable property comprises of Freehold Residential land and structures thereof. It is located at about 16.1 km. travelling distance from Nashik Road Railway Station.

#### Plot:

The plot under valuation is Freehold Residential plot. As per Agreement Plot area is 246.50 Sq. M., which is considered for valuation.

As per Draft Building Plan Built Up area is 254.07 Sq. M., which is considered for valuation.

As per Draft Building Plan, the composition of Proposed Bungalow is:

**Proposed Ground Floor** – Hall + 1 Bedroom + Kitchen+ Dining + Dressing + Sit out + Toilet + Passage + Entrance + Ent. Foy + Porch + Passage.

**Proposed First Floor** – Hall + 2 Bedroom + Dressing + Covered Terrace + Lower Terrace, Pergola + Passage + Staircase.

Proposed Second Floor - 2 Bedroom + Dressing + Toilet, Open Terrace + Passage + Staircase

Floor	Area in Sq.Mtr
Ground Floor	93.08
First Floor	93.08
Second Floor	67.91
Total	254.07

As per Site Inspection Work Yet Not Started on Site.

00% work completed

5a	-	al Lease Period & remaining period (if	1	N.A., the land is Freehold
ou		ehold)		
6.	Loc	ation of property	1	
	a)	Plot No. / Survey No.	1	Survey No.29/1/A/1, Plot No. 15 +16
	b)	Door No.	:	Residential Land and Proposed Bungalow on Plot No. 1: +16
	c)	C.T.S. No. / Village	:	Village - Chehedi Budruk
	d)	Ward / Taluka	1	Taluka – Nashik
	e)	Mandal / District	1	District - Nashik
7.	Postal address of the property		:	Residential Land and Proposed Bungalow on <b>Plot No. 15 +16</b> , Survey No.29/1/A/1 ,Opposite Sadguru Kiranand General Store,Nashik Puna Road, Village – Chehed Budruk, Taluka – Nashik, District – Nashik, Pin Code – 42: 101, State - Maharashtra, Country – India
8.	City / Town			Nashik
	Res	idential area	:	Yes
	Con	nmercial area	:	No
	Industrial area		:	No
9.	Clas	ssification of the area	:	
	i) Hi	gh / Middle / Poor	:	Middle Class
	ii) Urban / Semi Urban / Rural		:	Urban
10.	Con	ning under Corporation limit / Village	:	Village – Chehedi Budruk



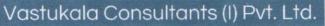


## Valuation Report : BOB/ Dwarka Circle Branch / Shri.Pramod Ashok Murkewar (011047/2308042) Page 5 of 27

	Panchayat / Municipality		Nashik Municipal Corporation,	Nashik
11.	Whether covered under any State / Central Govt. enactments (e.g., Urban Land Ceiling Act) or notified under agency area/ scheduled area / cantonment area	:	No	10/5
12.	In Case it is Agricultural land, any conversion to house site plots is contemplated	:	N.A.	tem tilb som
13.	Dimensions / Boundaries of the property		A	В
	( Plot No.227)		Actual	As per the Deed
	North		Survey No.29/1/B/1 of Plot	Survey No.29/1/B/1 of
			No. 4	Plot No. 4
	South		7.5 Meter Wide	7.5 Meter Wide
			Colony Road	Colony Road
	East		Plot No. 14	Plot No. 14
	West		7.5 Meter Wide	7.5 Meter Wide
			Colony Road	Colony Road
	Dimensions / Boundaries of the property		A	В
	(Bungalow)		Actual	Plan
	North		/ / / - /-	
	South	9	-/	
	East	1	N / / / / / / / / / / / / / / / / / / /	- 11.22
	West	à	7 / - 7	
13.	Whether Boundaries Matching with Actual		Yes	
13.	Latitude, Longitude & Co-ordinates of the site	:	19°56'35.0"N 73°51'10.5"E	
14.	Extent of the site		Plot Area =246.50 Sq. M.	
15.	Extent of the site considered for Valuation (least of 13A& 13B)	:	(As per Agreement)	
			Structure Area = As per tabl (As per Draft Building Plan)	
16	Whether occupied by the owner / tenant?  If occupied by tenant since how long?  Rent received per month.	÷	Bungalow is Under Constructi	on
II	CHARACTERSTICS OF THE SITE			
1.	Classification of locality	:	Good	
2.	Development of surrounding areas	:	Developing	
3.	Possibility of frequent flooding/ sub- merging	:	No	
4.	Feasibility to the Civic amenities like School, Hospital, Bus Stop, Market etc.	:	All available near by	
5.	Level of land with topographical conditions	:	Plain	
6.	Shape of land	:	Rectangular	
7.	Type of use to which it can be put	1:	For Residential purpose	



Since 1989

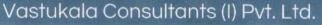


Valory & American
Valory & Valory
Valory & Valor

8.	Any usage restriction	:	Residential
9.	Is plot in town planning approved layout?	:	N.A.
10.	Corner plot or intermittent plot?		Intermittent
11.	Road facilities	:	Yes
12.	Type of road available at present	:	B.T. Road
13.	Width of road – is it below 20 ft. or more than 20 ft.	:	Above 20 Ft
14.	Is it a Land - Locked land?	:	No
15.	Water potentiality	:	Connected to Municipal Supply Line
16.	Underground sewerage system	:	Connected to Septic Tank
17.	Is Power supply is available in the site	:	Yes
18.	Advantages of the site	:	Located in developing area
19.	Special remarks, if any like threat of acquisition of land for publics service purposes, road widening or applicability of CRZ provisions etc. (Distance from seacost / tidal level must be incorporated)	:	No The state of th
Part -	- A (Valuation of land)		and the second s
1	Size of plot	:	Plot Area =246.50 Sq. M. (As per Agreement)
	North & South	:	- Allow Afficially as the paint price
	East & West	1	-/ / / / / / / / / / / / / / / / / / /
2	Total extent of the plot	:	As per valuation table
3	Prevailing market rate (Along With details / reference of at least two latest deals / transactions with respect to adjacent properties in the areas)		₹ 25,000.00 to ₹ 35,000.00 per Sq. M.
4	Guideline rate obtained from the Registrar's Office		₹ 9,700.00 per Sq. M.
2 G 16	In case of variation of 20% or more in the valuation proposed by the valuer and the Guideline value provided in the State Govt. notification or Income Tax Gazette justification on variation has to be given.		It is a foregone conclusion that market value is always more than RR prices. As the RR rates are fixed by respective state governments for computing stamp duty / regn. Fees. Thus, the rates differ from place to place and location. Amenities per se as evident from the fact that even RR rates decided by Govt. differ.
5	Assessed / adopted rate of valuation	:	₹ 27,000.00 per Sq. M.
6	Estimated value of land	:	₹ 66,55,500.00
Part -	- B (Valuation of Bungalow)	Ť	A CAMPAGE AND A
1	Technical details of the Bungalow	:	
	a) Type of Bungalow (Residential / Commercial / Residential )	:	Residential
	b) Type of construction (Load bearing / RCC / Steel Framed)	:	As per Brief Description
	c) Year of construction	:	Bungalow is Under Construction
	d) Age of the Bungalow		Bungalow is Under Construction
	e) Life of the Bungalow estimated		60 Years after Completion (Subject to proper, preventive periodic maintenance & structural repairs.)
	f) Number of floors and height of each floor including basement, if any	:	As per Brief Description
	g) Plinth area floor-wise	:	As per valuation table



Since 1989



CONSULTATOR

Values: Proposers

Layer Supposer;

Layer Su

# Valuation Report : BOB/ Dwarka Circle Branch / Shri.Pramod Ashok Murkewar (011047/2308042) Page 7 of 27

h) Condition of the Bungalow	:	Bungalow is Under Construction
i) Exterior - Excellent, Good, Normal, Poor	:	Bungalow is Under Construction
ii) Interior - Excellent, Good, Normal, Poor	:	Bungalow is Under Construction
Date of issue and validity of layout of approved map	:	Copy of Approved Layout Plan No.LND/WS/25 Dated.02.07.2004, issued by Assistant Director of town Planning Department, Nashik Municipal Corporation, Nashik
j) Approved map / plan issuing authority	:	Nashik Municipal Corporation, Nashik.
k) Whether genuineness or authenticity of approved map / plan is verified	:	Yes
Any other comments by our empanelled valuers on authentic of approved plan	:	No

Specifications of construction (floor-wise) in respect of

Sr. No.	Description		(100)
1.	Foundation	:	Proposed R.C.C Footing
2.	Basement	:	Yes
3.	Superstructure	:	Proposed R.C.C. Framed Structure
4. 5. 6. 7.	Joinery / Doors & Windows (Please furnish details about size of frames, shutters, glazing, fitting etc. and specify the species of timber	: : : :	Proposed Teak wood door framed with flush doors, Aluminum. Sliding Windows.
8.	RCC Works		Proposed RCC Framed Structure
9.	Plastering		Proposed Cement Plastering
10.	Flooring, Skirting, dado		Proposed Vitrified Tile Flooring
11.	Special finish as marble, granite, wooden paneling, grills etc.		Proposed Granite
12.			
13.	Roofing including weatherproof course	1	As per Brief Description
14.	Drainage		Underground Sewerage Connected to Municipal Drain Lines
15.	Compound Wall	1	
	Height		Proposed 5' BBM
	Length		
	Type of construction	:	
16.	Electrical installation	:	
	Type of wiring	:	Proposed Concealed Electrical Wiring
	Class of fittings (superior / ordinary / poor)	:	Proposed C.P. Fittings.
	Number of light points	:	Provided as per requirement
	Fan points	:	Provided as per requirement
	Spare plug points	:	Provided as per requirement
	Any other item	:	Provided as per requirement
17.	Plumbing installation		
	a) No. of water closets and their type	:	Provided as per requirement
	b) No. of wash basins	:	Provided as per requirement
	c) No. of urinals	:	Provided as per requirement
	d) No. of bath tubs	:	Provided as per requirement
	e) Water meters, taps etc.	:	Provided as per requirement
	f) Any other fixtures	:	Provided as per requirement



Since 1989



Details of Valuation: -

Items	Area In Sq. M.	Year Of Cons t.	Total Life of Structu re	Full Rate	Age Of Build	Final Depreciated Rate to be considered	Depreciated Value to be considered	Insurance Value / Full Value
Proposed Ground + Second Floor	254.07	Bung alow is Unde r Const ructio	60 after Complet ion	27,000.00	Bung alow is Under Const ructio n	27,000.00	68,59,890.00	68,59,890.00
			in sound	S 1 B		TOTAL	68,59,890.00	68,59,890.00

Part	- C (Extra Items)	9 :	Amount in ₹
1.			Included in the Cost of Construction
2.	Ornamental front door	:	/ / / / / / / / / / / / / / / / / / / /
3.	Sit out / Verandah with steel grills		and a profession in the contract of the contra
4.		:	A CONTRACTOR OF THE CONTRACTOR
	Extra steel / collapsible gates		
E Arre	Total		
Part	- D (Amenities)	:	Amount in ₹
1.	Wardrobes	:	Included in the Cost of Construction
2.	Glazed tiles		The second of th
3.	Extra sinks and bathtub	4	
4.	Marble / ceramic tiles flooring		
5.	Interior decorations		
6.	Architectural elevation works		
7.	Paneling works		
8.	Aluminum works		
9.	Aluminum handrails	W. L.	
10.	False ceiling		ternocation generalist as handles of action
	Total		ancomentaquesti sala la "
Part	– E (Miscellaneous)		Amount in ₹
1.	Separate toilet room	:	Included in the Cost of Construction
2.	Separate lumber room	:	
3.	Separate water tank / sump	:	
4.	Trees, gardening	(IO)	EV to Danett
	Total		
Part	F (Services)		Amount in ₹
1.	Water supply arrangements	t same ta	Included in the Cost of Construction
2.	Drainage arrangements	rest q.	And the Territoria Control of the Co
3.	Compound wall	:	
4.	C.B. deposits, fittings etc.	1	Sa district and breat saleshing
5.	Pavement		
1615	Total		Sacartic a paper such a recommendation





Valuation Report: BOB/ Dwarka Circle Branch / Shri.Pramod Ashok Murkewar (011047/2308042) Page 9 of 27

#### Government Value

Particulars	Area in Sq. M.	Rate in ₹	Value in ₹
Land	246.50	9,700.00	23,91,050.00
Structure	As per value	ation table	68,59,890.00
Total	-		92,50,940.00

## 2. TOTAL ABSTRACT OF THE ENTIRE PROPERTY

Part – A	Land	:	₹ 66,55,500.00
Part - B	Bungalow	:	₹ 68,59,890.00
Part - C	Extra Items	:	
Part - D	Amenities	:	
Part - E	Miscellaneous	:	
Part - F	Services	:	
	Total	:	₹ 1,35,15,390.00

Fair Market Value	:	₹ 1,35,15,390.00	
Realizable Value	:	₹ 1,28,39,621.00	
Distress Value	:	₹ 1,08,12,312.00	
Value as per Circle Rate	:	₹ 92,50,940.00	
Insurable value (Full Replacement Cost – Subsoil Structure cost (15%)	:	₹ 58,30,906.00	

Remark: 1) for the Purpose of Valuation we have Consider the Land Area as per Agreement Built Up Area as per Draft Building Plan by Er. Vishal A. Mate.

2) The Above Mention Construction Rate is Given as per Estimate Provided by Er. Vishal A.Mate

3) The said proposed Bungalow stage of phase work and quality and materials details checked in the responsibility of the bank only, which please note.

# Justification for price / rate

The Market Value of the property is based on facts of markets discovered by us during our enquiries, however the government rate value in this case is less than the market value arrived by us. We are of the opinion that the value arrive by us will prove to be correct if an Auction of the subject property is carried out. As far as Market Value in Index II is concerned, it is not possible to comment on same, may be government rates are fixed by sampling during same point of time in part and whereas, Market values change every month.

In most of the cases the actual deal amount or Transaction value is not reflected in Index II because of various Market practices. As Valuer, we always try to give a value which is correct reflection of actual transaction value irrespective of any factors in market.

# Method of Valuation / Approach

The cost approach is a Real Property Valuation method which considers the value of a property as the cost of the land plus the replacement cost of the Bungalow (construction costs) minus the physical and functional depreciation. This approach is most commonly used for real estate properties that are not easily sold like schools, hospitals, government Bungalows and above type of property.

Land cost can be estimated using the Sales Comparison Approach by studying recent sales of land close to the subject property, and these sales should be comparable in size and location with subject property.

There are different ways to estimate replacement costs, the most common being finding out the cost to build a square foot of comparable properties multiplied by the total square footage of the Bungalow. The cost approach is commonly used for Residential Bungalow, Residential Bungalow and properties mentioned above.



Since 1989





As the property is a Residential land and Bungalow thereof, we have adopted Cost approach / Land and Bungalow Method for the purpose of valuation. The Price for similar type of property in the nearby vicinity is in the range of ₹ 25,000.00 to ₹ 35,000.00 per Sq. M. for land and Structure thereof Considering the rate with attached report, current market conditions, demand and supply position, Land size, location, sustained demand for Residential Bungalow / Plot, all round development of commercial and Residential application in the locality etc.

We estimate ₹ 27,000.00 per Sq. M. for Land with appropriate cost of construction for valuation.

i)	Sale ability	Good
ii)	Likely rental values in future in and	-
iii)	Any likely income it may generate	







# 3. ACTUAL SITE PHOTOGRAPHS















Since 1989



### **ROUTE MAP OF THE PROPERTY**

Site u/r





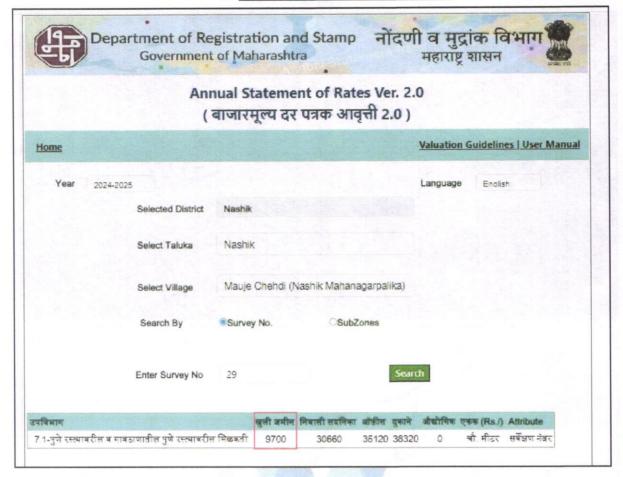
### Longitude Latitude: 19°56'35.0"N 73°51'10.5"E

Note: The Blue line shows the route to site from nearest Railway Station (Nashik – 2.4 Km)





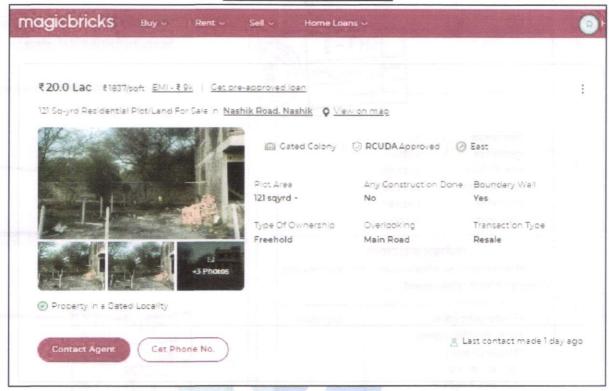
## 4. READY RECKONER RATE

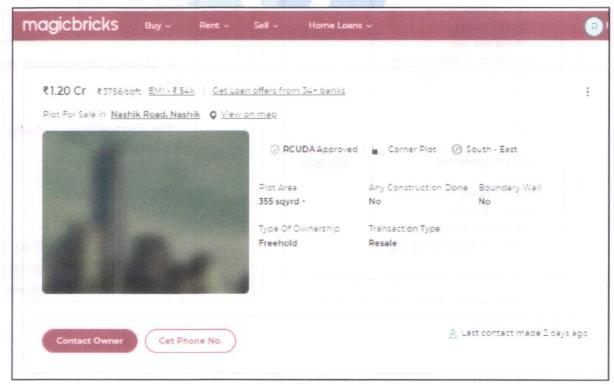






## 5. PRICE INDICATORS

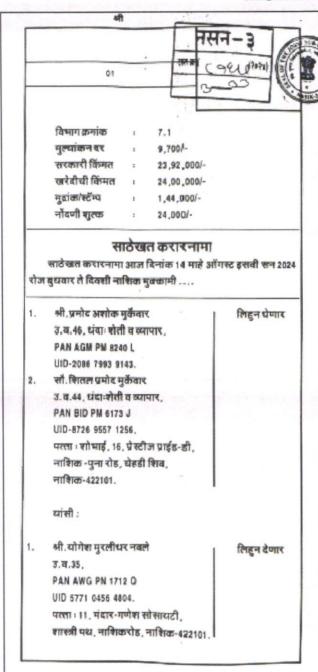








# Agreement



नाशिक पैकी नाशिक महानगर पालिका हददीतील मीज-चेहदी हूं, या गावचे शिवारातील बिनशेती प्लॉट मिळकतीचे वर्णन पुढील प्रमाणे ; अ. सर्वे नंबर 29/1/21/1 बातील प्लॉट नंबर-15 वासी वीत्र 123 25 चौ मी. ही मिळकत. ब. सर्व्ह नंबर-29/1/अ/1 यातील प्लॉट नंबर-16 यासी क्षेत्र 123.25 ची.मी. ही मिळकत. वर कलम १-अ व १-स यात वर्णन केलेल्या दोन्ही प्लॉट मिककतीच्या स्कत्रीत चतुःसिमा पुढील प्रमाणे. : प्लॉट नंबर-14. पश्चिमेस : 7.5 मीटर रुंदीचा कॉलनी रोड. दक्षिणेस । 7.5 मीट्रर रुंदीचा कॉलनी रोड. उत्तरेस : सर्वे नंबर-१५११ वर्ग वातील प्लॉट नंबर-४, येणे प्रमाणे चतुःश्लिमापुर्वक प्लॉट मिळकती तदंगभुत वस्तू सह, यातील जल,तरु,तृण,ळाष्ट,पाषाण, निधी निक्षेपासह तसेच मिळकतीत





## NA Order Letter

कामते:-() सौ.कामतामाई रताचंद मुदाद प्र इतर ज.गू.अबोद मुरक्षेयार त.गासिया विलांधा ६- ३-१००९ होत.स्रोच्य संपानका स्थाना व नाति नगराचार विभाग वर्षिका वार्षे पार्टीत या का वैदेवीही (८८/१/६,८९/२५३, हि.२७०१-२००३, ३]य-अवर नित्तवधिकारी भाजकथ नामिक पांचे कक्षील पत्र झ. १८/४००३ वि.१०४०३००३

जिल्हाविधानी कामोलव,नाविक. क मह/कक ३/४/वि.के.म क /४/१९९/२००३ refilted fiction of 100/2002

भरतराष्ट्र जीवन महसूल अतिराज्यम १९६६ यो कलग ४४ प्रणाणे या त्याकलील विकताच्यथे सी.कताजाबाई ঞাই স हमकोड मुख्यत व इतर ज.मृ.समोब मुख्येमार 'स. नाशिकारोड ' ता. कि. माशिका येथील खोजे फेडडी ता. जि. नाशिका पंथील स.मं. २९/९ पे. क्षेत्रा पे. लेज ८९७६-१०व्हें.मी (एकूण होत साठ हजार गठले शहरतर पुण्यंक वहा चौ.वि. फवत) या क्षेत्रात दिश्वामी य कारणसाठी अकृषिक प्रयोजनार्य खालील अधीवर धरणनर्गा देश्यार यह आहे(अनुरोचन अधिरोचन क्षेत्र घोणना संसूर) क्रांग

 काराष्ट्र त्यीव वहसूत व्यक्तियम १९६६ च त्याबारवेल निक्य स महाराष्ट्र जीवन महाराष्ट्र श्रीकीनवाम (क्यादील १९७९ चे) अधिन प्रहृत पामानची देणकांत्र थेत आहे.

सरक् भावतको हो बन्दी भन्दैन बन्दान कामदा क्योग अधिनयम (९०६ ला अधिन सहन १४वाह न्येत आहे.

रजासकारणः बांची कर्यमानील ब्लॉडरी य कर्य क्लॉडरी विभागत म. जिल्लाधिकारी मांचे पूर्व संस्थीतियाम करा ान्ध अवस्थानाम् असी स्वाह परित च त्यावरील विविधा अवधा वाधालयाथा उथ्योग अस कारणाधारी अपूर्णका परमानां दिली आहे त्याच कारभुक्तां कराव तार्षेय सरदह लक्षित्रीया किया सददह लक्षित्री नाही धानावा अथया लक्ष्यांका विल्डालया अख्या वाधकाधाया उपयोग हुल वा सहयासकी स्नामणका क्राम्यांच प्राप्त या. जिल्हापिकारी,गरितवा योची लेखी पूर्व रामको मान्य कारणासाठी विनिद्याचा उपयोग हा जनूर्य क्षितीच उत्तरेग क्षण्य मानल्यत पेर्दल.

 श) नावनारोर वांनी झ अर्थेत दिलंकमा त्यरचे पाएन एक प्रयोच्या अत प्रीयक्षेत्री सुध्ययम् यंतृर (ले.आजट प्रधान) एकम दाले, दुरेज १.
 अंतर्वी को, ज्यानुने निकारिकारों च अंबीकेट प्रारचित्रका कोची संकत्ती राहित. ज्यानवाराणी सकाह संभावन्यभील प्लोटकी प्रांताली थ रेख्यंत्र सम्बे पारचन्त्रम् करून स्मार्था थ क्षेत्रवैना जीवनीया गुपारणा शत नहीं स्वेपयेना त्यांत्रधीन महिन्दी विस्तेवाद कोणायाही त-हेन

 परमस्यर क्षेत्री सहस्य गरिगीतील प्लांटची क्रिलेखट क्लेलच्छी तन्त्रेल लखनी तर परकारास्य सामी जनाभरामी राहील की, सदस्य प्योच्यो क्रियो क्रिया विवरंकट ही कार्रशाधीलं हर्तिया क्रायेश हतून रूपना सर्वरंक्षील राजीस क्रायेल सहून सराजी.

 करह सम्मन्ते हैं हैकान्यया नकाहायमं स्वर्णकर्मामां संदर्भात वांकाल्यप्रयाणे क्रिया ६५००मा सामीत्रक्रमाणे मन्मानक्रये विविद्यालयम् करण्यात् रेल्यात् यतः साहे, प्लेनभाषु राष्ट्रीयस्थानमानं श्रेणको आगा देशको

वंशकलोहर क्षेत्री भविषत महाकारपश्चिकः/नवर्षुविकार/कार्यक संवालकः/ ग्रान्यकारकः/भगररकःन। वर्षकरून योग्य तो बांदकाकार्य। रंग्यांत थेता आहे प्रकर्का ग्रेटल्यायाच व्यवस्थामा भुक्तात मनाव्ये विदर्ह सर हो परवलगोरार वर्षायाः वेधनकारक अत्रे.

्रीम्बक्रणोद्धाः क्षेत्री बिस्किम प्लेन हे संस्थित कलक्ष्मुँ अधिका चांकहर मंत्र सकन प्रमातत. न्या विमारणी सक्षम अधिकारी गक्षी, अशानेस्त्री कामार्थक्त सन् स्थारान्द्र वर्षिक पहरत्तः ( नर्पहींच्या पावरात यका अवृत्तिक आवगरणी ) विकास १९६९ अनुसूची-३ प्रथम पर्वत तथार कदन क्षे व.वित्ताविक्तरी पांधेकदून मंनूर यदन स्प्रुप्ताले पांचराम सराधे.

मिसनकार यांचे राष्ट्रीय जात्यानं जिल्हा मार्ग सामुखेत रक्ताच्ची तिथा म इकातोथी रांत वामधील य इमारतीची रांग मा निर्माण रेका का कथील रसमानामुख्ये अंतर प्रहाराष्ट्र जीवर महसूल (जेपीनीच्या चारतात तरल जन्त्रीयच आकारणी).लियय १९६९ जनुसूची-र प्रयाणे देवायी.

धनस्कृतिहार मार्थ हा उपरेत विरुपाये लाग्छीयस्न एउट मर्थाये अस मन्त्री दिलीत्या असूर्वयक प्रयोगनकास्त्रीय नीर्वतिक बास्य करावा, अस्त्रवा अकृतिक पांचानविधी मृदन विल्लीयनारी पांचेनकृत पंजीमेको बालपून ध्वाची वाल न मेरापास वराजकार एवं वयुक्तकात चीन

उपस्थापरार वांची अकृतिक प्रयोजनकरील नौकरीचा क्रयोग मृत चेल्यामानत अवका रूपयीचार नरल केल्याबानत एवा चील्याचे अल सक्योज वसकी मार्गिकाक्षर/ विम्हानिकारी महिला और प्रकार अंगान , अरुपर, अरुपायलूट अंग्रीयमध्य सर्वामान्यू औरत प्रश्नाम (आर्थायन अस्यान क्यात अनुरोक्त आक्रवर्णों ) निवस १९६६ (६) प्रवाले कार्यकाही करण्यात मेर्दल.





## **Approved Layout Plan**

## APPROVED

(Demarkated Final) Layout as per Conditions mentioned in the letter No LND/WS/ 25 dt J /07 / 2002/ in view of section 152 (13) 8 69 of The Maharashtra Regional and Town Planning Act 1968

Nashik Municipal Corporation

Nashik



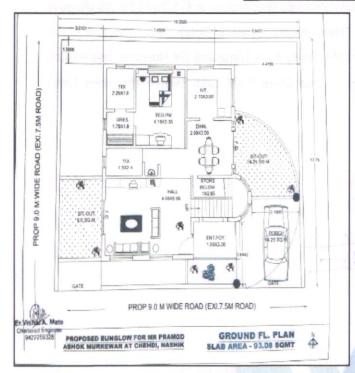


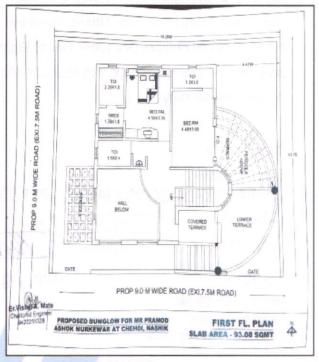
Since 1989

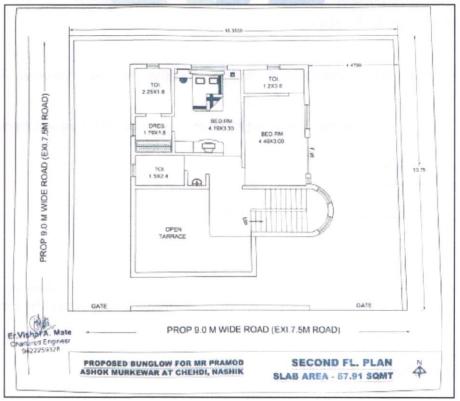




# **Architect Draft Plan**











Valuation Report : BOB/ Dwarka Circle Branch / Shri.Pramod Ashok Murkewar (011047/2308042) Page 19 of 27

As a result of my appraisal and analysis, it is my considered opinion that the Fair Market Value for this particular above property in the prevailing condition with aforesaid specification is ₹ 1,35,15,390.00 (Rupees One Crore Thirty-Five Lakh Fifteen Thousand Three Hundred Ninety Only). The Realizable Value ₹ 1,28,39,621.00 (Rupees One Crore Twenty-Eight Lakh Thirty-Nine Thousand Six Hundred Twenty-One Only) and the Distress value ₹ 1,08,12,312.00 (Rupees One Crore Eight Lakh Twelve Thousand Three Hundred Twelve Only).

Place: Nashik Date: 04.09.2024

## For VASTUKALA CONSULTANTS (I) PVT. LTD.

Manoj Chalikwar Digitally signed by Manoj Chalikwar DN: cn=Manoj Chalikwar, o=Vastukala Consultants (I) Pvt. Ltd., ou=Murnbay email=manoj@vastukala.org, c=IN Date: 2024.09.04 17:50:27 + 05:30

Director

Auth. sign.

Manoj B. Chalikwar Registered Valuer Chartered Engineer (India) Reg. No. CAT-I-F-1763

Reg. No. IBBI/RV/07/2018/10366

BOB Empanelment No.: ZO:MZ:ADV:46:941

The	undersigned	has	inspected	the	property	detailed	in	the	Valuation	Report	dated
on			. We are sat	isfied t	hat the fair	and reason	able	market	value of the	property	is
₹											(Rupees
					only).						

Date

Signature (Name & Designation of the Inspecting

Official/s)

Countersigned (BRANCH MANAGER)

Enclosures			
Declaration-cum-undertaking from the valuer (Annexure- I)	Attached		
Model code of conduct for valuer - (Annexure - II)	Attached		



Since 1989





(Annexure – I)

## 1. DECLARATION FROM VALUERS

- I, Manoj Chalikwar son of Shri. Baburao Chalikwar declare that:
- a. The information furnished in my valuation report dated 04.09.2024is true and correct to the best of my knowledge and belief and I have made an impartial and true valuation of the property.
- b. I have no direct or indirect interest in the property valued;
- c. I/ my authorized representative has personally inspected the property on 28.08.2024. The work is not sub - contracted to any other valuer and carried out by myself.
- I have not been convicted of any offence and sentenced to a term of imprisonment.
- e. I have not been found guilty of misconduct in my professional capacity.
- f. I have read the Handbook on Policy, Standards and procedure for Real Estate Valuation, 2011 of the IBA and this report is in conformity to the "Standards" enshrined for valuation in the Part B of the above handbook to the best of my ability.
- g. I have read the International Valuation Standards (IVS) and the report submitted to the Bank for the respective asset class is in conformity to the "Standards" as enshrined for valuation in the IVS in "General Standards" and "Asset Standards" as applicable.
- I abide by the Model Code of Conduct for empanelment of valuer in the Bank. (Annexure IV - A signed copy of same to be taken and kept along with this declaration)
- i. I am valuer registered with Insolvency & Bankruptcy Board of India (IBBI).
- j. I am Director of the company, who is competent to sign this valuation report.
- k. Further, I hereby provide the following information.





	Particulars	Valuer comment
1.	Background information of the asset being valued;	The property under consideration was purchased by Shri.Pramod Ashok Murkewar &Sau.Shital Pramod Murkewar from Shri.Yogesh Murlidhar Nawale & Other 5 as per Agreement Vide No.8167/2024 Dated.14.08.2024
2.	Purpose of valuation and appointing authority	As per the request from Bank of Baroda, Dwarka Circle Branch to assess Fair market value of the property for banking purpose.
3.	Identity of the Valuer and any other experts involved in the valuation;	Manoj B. Chalikwar – Regd. Valuer Sanjay Phadol - Regional Technical Manager Sachin Raundal - Valuation Engineer Binu Surendran – Technical Manager Chintamani Chaudhari– Technical Officer
4.	Disclosure of Valuer interest or conflict, if any;	We have no interest, either direct or indirect, in the property valued. Further to state that we do not have relation or any connection with property owner / applicant directly or indirectly. Further to state that we are an independent Valuer and in no way related to property owner / applicant
5.	Date of appointment, valuation date and date of report;	Date of Appointment – 28.08.2024 Valuation Date – 04.09.2024 Date of Report – 04.09.2024
6.	Inspections and/or investigations undertaken;	Physical Inspection done on date 28.08.2024
7.	Nature and sources of the information used or relied upon;	<ul> <li>Market Survey at the time of site visit</li> <li>Ready Reckoner rates / Circle rates</li> <li>Online search for Registered Transactions</li> <li>Online Price Indicators on real estate portals</li> <li>Enquiries with Real estate consultants</li> <li>Existing data of Valuation assignments carried out by us</li> </ul>
8.	Procedures adopted in carrying out the valuation and valuation standards followed;	Cost Approach (For Bungalow construction) Comparative Sales Method (For Land component)
9.		This valuation is for the use of the party to whom it is addressed and for no other purpose. No responsibility is accepted to any third party who may use or rely on the whole or any part of this valuation. The valuer has no pecuniary interest that would conflict with the proper valuation of the property.
10.	Major factors that were taken into account during the valuation;	Current market conditions, demand and supply position, Residential land size, location, sustained demand for Residential land, all round development of commercial and Residential application in the locality etc.
11.	Major factors that were not taken into account during the valuation;	Nil
12.	Caveats, limitations and disclaimers to the extent they explain or elucidate the limitations faced by valuer, which shall not be for the purpose of limiting his responsibility for the valuation report.	Attached







## 2. ASSUMPTIONS, DISCLAIMERS, LIMITATIONS & QUALIFICATIONS

#### Value Subject to Change

The subject appraisal exercise is based on prevailing market dynamics as on **04**th **Sep 2024** and does not take into account any unforeseeable developments which could impact the same in the future.

### Our Investigations

We are not engaged to carry out all possible investigations in relation to the subject property. Where in our report we identify certain limitations to our investigations, this is to enable the reliant party to instruct further investigations where considered appropriate or where we recommend as necessary prior to reliance. Vastukala Consultants India Pvt. Ltd. (VCIPL) is not liable for any loss occasioned by a decision not to conduct further investigations

### Assumptions

Assumptions are a necessary part of undertaking valuations. VCIPL adopts assumptions for the purpose of providing valuation advise because some matters are not capable of accurate calculations or fall outside the scope of our expertise, or out instructions. The reliant party accepts that the valuation contains certain specific assumptions and acknowledge and accept the risk of that if any of the assumptions adopted in the valuation are incorrect, then this may have an effect on the valuation.

### Information Supplied by Others

The appraisal is based on the information provided by the client. The same has been assumed to be correct and has been used for appraisal exercise. Where it is stated in the report that another party has supplied information to VCIPL, this information is believed to be reliable but VCIPL can accept no responsibility if this should prove not to be so.

#### **Future Matters**

To the extent that the valuation includes any statement as to a future matter, that statement is provided as an estimate and/or opinion based on the information known to VCIPL at the date of this document. VCIPL does not warrant that such statements are accurate or correct.

#### Map and Plans

Any sketch, plan or map in this report is included to assist the reader while visualizing the property and assume no responsibility in connection with such matters.

#### Site Details

Based on inputs received from Client's representative and site visit conducted, we understand that the subject property is currently a contiguous and non-agricultural land parcel admeasuring **246.50 Sq. M**. and structures thereof. The property is owned by **Shri.Pramod Ashok Murkewar &Sau.Shital Pramod Murkewar** Further, VCIPL has assumed that the subject property is free from any encroachment and is available as on the date of the appraisal.

#### **Property Title**

Based on our discussion with the Client, we understand that the property is owned by **Shri.Pramod Ashok Murkewar &Sau.Shital Pramod Murkewar**. For the purpose of this appraisal exercise, we have assumed that the subject property has a clear title and is free from any encumbrances, disputes and claims. VCIPL has made no further enquiries with the relevant local authorities in this regard and does not certify the property as having a clear and marketable title. Further, no legal advice regarding the title and ownership of the subject property has been obtained for the purpose of this appraisal exercise. It has been assumed that the title deeds are clear and marketable.





#### **Environmental Conditions**

We have assumed that the subject property is not contaminated and is not adversely affected by any existing or proposed environmental law and any processes which are carried out on the property are regulated by environmental legislation and are properly licensed by the appropriate authorities.

#### Town Planning

The permissible land use, zoning, achievable FSI, area statement adopted for purpose of this valuation is based on the information provided by the Client's representative and the same has been adopted for this valuation purpose. VCIPL has assumed the same to be correct and permissible. VCIPL has not validated the same from any authority.

#### Area

Based on the documents, we understand that the subject property is contiguous and non-agricultural land parcel admeasuring **246.50 Sq. M**. and structure thereof.

#### Condition & Repair

In the absence of any information to the contrary, we have assumed that there are no abnormal ground conditions, nor archaeological remains present which might adversely affect the current or future occupation, development or value of the property. The property is free from rat, infestation, structural or latent defect. No currently known deleterious or hazardous materials or suspect techniques will be used in the construction of or subsequent alteration or additions to the property and comments made in the property details do not purport to express an opinion about, or advise upon, the condition of uninspected parts and should not be taken as making an implied representation or statement about such parts

#### Valuation Methodology

For the purpose of this valuation exercise, the valuation methodology used is Direct Comparison Approach Method and proposed Highest and Best Use model is used for analysing development potential.

The Direct Comparison Approach involves a comparison of the property being valued to similar properties that have actually been sold in arms - length transactions or are offered for sale. This approach demonstrates what buyers have historically been willing to pay (and sellers willing to accept) for similar properties in an open and competitive market and is particularly useful in estimating the value of the land and properties that are typically traded on a unit basis.

In case of inadequate recent transaction activity in the subject micro-market, the appraiser would collate details of older transactions. Subsequently, the appraiser would analyse rental / capital value trends in the subject micro-market in order to calculate the percentage increase / decrease in values since the date of the identified transactions. This percentage would then be adopted to project the current value of the same.

Where reliance has been placed upon external sources of information in applying the valuation methodologies, unless otherwise specifically instructed by Client and/or stated in the valuation, VCIPL has not independently verified that information and VCIPL does not advise nor accept it as reliable. The person or entity to whom the report is addressed acknowledges and accepts the risk that if any of the unverified information in the valuation is incorrect, then this may have an effect on the valuation.

## Not a Structural Survey

We state that this is a valuation report and not a structural survey

#### Other

All measurements, areas and ages quoted in our report are approximate





#### Legal

We have not made any allowances with respect to any existing or proposed local legislation relating to taxation on realization of the sale value of the subject property. VCIPL is not required to give testimony or to appear in court by reason of this appraisal report, with reference to the property in question, unless arrangement has been made thereof. Further, no legal advice on any aspects has been obtained for the purpose of this appraisal exercise

#### Property specific assumptions

Based on inputs received from the client and site visit conducted, we understand that the subject property is currently vacant and Bank Possession, contiguous and non-agricultural land parcel admeasuring **246.50 Sq. M.** and structure thereof.

## 3. ASSUMPTIONS, CAVEATS, LIMITATION AND DISCLAIMERS

- 1. We assume no responsibility for matters of legal nature affecting the property appraised or the title thereto, nor do we render our opinion as to the title, which is assumed to be good and marketable.
- 2. The property is valued as though under responsible ownership.
- 3. It is assumed that the property is free of liens and encumbrances.
- 4. It is assumed that there are no hidden or unapparent conditions of the subsoil or structure that would render it more or less valuable. No responsibility is assumed for such conditions or for engineering that might be required to discover such factors.
- 5. There is no direct/ indirect interest in the property valued.
- 6. The rates for valuation of the property are in accordance with the Govt. approved rates and prevailing market rates





(Annexure - II)

## 4. MODEL CODE OF CONDUCT FOR VALUERS

### Integrity and Fairness

- 1. A valuer shall, in the conduct of his/its business, follow high standards of integrity and fairness in all his/its dealings with his/its clients and other valuers.
- 2. A valuer shall maintain integrity by being honest, straightforward, and forthright in all professional relationships.
- 3. A valuer shall endeavour to ensure that he/it provides true and adequate information and shall not misrepresent any facts or situations.
- 4. A valuer shall refrain from being involved in any action that would bring disrepute to the profession.
- 5. A valuer shall keep public interest foremost while delivering his services.

### **Professional Competence and Due Care**

- 6. A valuer shall render at all times high standards of service, exercise due diligence, ensure proper care and exercise independent professional judgment.
- 7. A valuer shall carry out professional services in accordance with the relevant technical and professional standards that may be specified from time to time.
- 8. A valuer shall continuously maintain professional knowledge and skill to provide competent professional service based on up-to-date developments in practice, prevailing regulations / guidelines and techniques.
- 9. In the preparation of a valuation report, the valuer shall not disclaim liability for his/its expertise or deny his/its duty of care, except to the extent that the assumptions are based on statements of fact provided by the company or its auditors or consultants or information available in public domain and not generated by the valuer.
- 10. A valuer shall not carry out any instruction of the client insofar as they are incompatible with the requirements of integrity, objectivity and independence.
- 11. A valuer shall clearly state to his client the services that he would be competent to provide and the services for which he would be relying on other valuers or professionals or for which the client can have a separate arrangement with other valuers.

#### Independence and Disclosure of Interest

- 12. A valuer shall act with objectivity in his/its professional dealings by ensuring that his/its decisions are made without the presence of any bias, conflict of interest, coercion, or undue influence of any party, whether directly connected to the valuation assignment or not.
- 13. A valuer shall not take up an assignment if he/it or any of his/its relatives or associates is not independent in terms of association to the company.





Valuation Report: BOB/ Dwarka Circle Branch / Shri.Pramod Ashok Murkewar (011047/2308042) Page 26 of 27

- 14. A valuer shall maintain complete independence in his/its professional relationships and shall conduct the valuation independent of external influences.
- 15. A valuer shall wherever necessary disclose to the clients, possible sources of conflicts of duties and interests, while providing unbiased services.
- 16. A valuer shall not deal in securities of any subject company after any time when he/it first becomes aware of the possibility of his / its association with the valuation, and in accordance with the Securities and Exchange Board of India (Prohibition of Insider Trading)Regulations,2015 or till the time the valuation report becomes public, whichever is earlier.
- 17. A valuer shall not indulge in "mandate snatching" or offering "convenience valuations" in order to cater to a company or client's needs.
- 18. As an independent valuer, the valuer shall not charge success fee.
- 19. In any fairness opinion or independent expert opinion submitted by a valuer, if there has been a prior engagement in an unconnected transaction, the valuer shall declare the association with the company during the last five years.

#### Confidentiality

20. A valuer shall not use or divulge to other clients or any other party any confidential information about the subject company, which has come to his / its knowledge without proper and specific authority or unless there is a legal or professional right or duty to disclose.

#### Information Management

- 21. A valuer shall ensure that he/ it maintains written contemporaneous records for any decision taken, the reasons for taking the decision, and the information and evidence in support of such decision. This shall be maintained so as to sufficiently enable a reasonable person to take a view on the appropriateness of his /its decisions and actions.
- 22. A valuer shall appear, co-operate and be available for inspections and investigations carried out by the authority, any person authorised by the authority, the registered valuers organisation with which he/it is registered or any other statutory regulatory body.
- 23. A valuer shall provide all information and records as may be required by the authority, the Tribunal, Appellate Tribunal, the registered valuers organisation with which he/it is registered, or any other statutory regulatory body.
- 24. A valuer while respecting the confidentiality of information acquired during the course of performing professional services, shall maintain proper working papers for a period of three years or such longer period as required in its contract for a specific valuation, for production before a regulatory authority or for a peer review. In the event of a pending case before the Tribunal or Appellate Tribunal, the record shall be maintained till the disposal of the case.





#### Gifts and hospitality:

- 25. A valuer or his / its relative shall not accept gifts or hospitality which undermines or affects his independence as a valuer.
  - Explanation: For the purposes of this code the term 'relative' shall have the same meaning as defined in clause (77) of Section 2 of the Companies Act, 2013 (18 of 2013).
- 26. A valuer shall not offer gifts or hospitality or a financial or any other advantage to a public servant or any other person with a view to obtain or retain work for himself / itself, or to obtain or retain an advantage in the conduct of profession for himself / itself.

#### Remuneration and Costs.

- 27. A valuer shall provide services for remuneration which is charged in a transparent manner, is a reasonable reflection of the work necessarily and properly undertaken, and is not inconsistent with the applicable rules.
- 28. A valuer shall not accept any fees or charges other than those which are disclosed in a written contract with the person to whom he would be rendering service.

### Occupation, employability and restrictions.

- 29. A valuer shall refrain from accepting too many assignments, if he/it is unlikely to be able to devote adequate time to each of his/ its assignments.
- 30. A valuer shall not conduct business which in the opinion of the authority or the registered valuer organisation discredits the profession.

Place: Nashik Date: 04.09.2024

For VASTUKALA CONSULTANTS (I) PVT. LTD.

Manoj Chalikwar DN; cn=Manoi Chalikwar, o=Vastak Consultants (I) Pvt. Ltd., ou=Mumbai email=manoj@vastukala.org, c=IN Date: 2024.09.04 17:50:14 +05'30'

Director

Manoi B. Chalikwar Registered Valuer Chartered Engineer (India) Reg. No. CAT-I-F-1763 Reg. No. IBBI/RV/07/2018/10366

BOB Empanelment No.: ZO:MZ:ADV:46:941



