

Vastukala Consultants (I) Pvt. Ltd.

Valuation Report of the Immovable Property



Details of the property under consideration:

Name of Owner: Mr. Sunil Laxmilal Jain & Mrs. Sapna Sunil Jain

Residential Flat No. 702, 7th Floor, **"The Udichi Co-op. Hsg. Soc. Ltd."**, Krishna Kunj, TPS No. II, Plot No. 16, Paranjape Scheme 'A', (Private), Thanawala Lane, Off. V. S. Khandekar Marg, Village - Ville Parle, Municipality Ward No. K/East, Taluka - Andheri, District - Mumbai Suburban, Ville Parle (East), Mumbai, PIN - 400 057, State - Maharashtra, India.

Latitude Longitude: 19°6'12.6"N 72°50'44.8"E

Intended User:

Cosmos Bank Vile Parle (East) Branch

Pratik Evenue, Ground Floor, Opp. Shivsagar Hotel, Nehru Road, Vile Parle (East), Mumbai - 400 057, State - Maharashtra, Country - India



Our Pan India Presence at:

NandedMumbai

💡 Aurangabad 💡 Pune

♥ Thane♥ Nashik

Ahmedabad Opelhi NCR

Raipur Jaipur

Read. Office

B1-001, U/B Floor, BOOMERANG, Chandivali Farm Road, Powai, Andheri East, **Mumbai**: 400072, (M.S), India

+91 2247495919

mumbai@vastukala.co.in
www.vastukala.co.in



Vastukala Consultants (I) Pvt. Ltd.

Page 2 of 20

Vastu/Mumbai/07/2024/010008/2307470 29/15-474-JABS Date: 29.07.2024

VALUATION OPINION REPORT

This is to certify that the property bearing Residential Flat No. 702, 7th Floor, **"The Udichi Co-op. Hsg. Soc. Ltd."**, Krishna Kunj, TPS No. II, Plot No. 16, Paranjape Scheme 'A', (Private), Thanawala Lane, Off. V. S. Khandekar Marg, Village - Vile Parle, Municipality Ward No. K/East, Taluka - Andheri, District - Mumbai Suburban, Vile Parle (East), Mumbai, PIN - 400 057, State - Maharashtra, India belongs to **Mr. Sunil Laxmilal Jain & Mrs. Sapna Sunil Jain**.

Boundaries of the property

North : Thanawala Road

South : Vishnu Prasad Society

East : Date Bungalow CHSL

West : Under Construction Building

Considering various parameters recorded, existing economic scenario, and the information that is available with reference to the development of neighbourhood and method selected for valuation, we are of the opinion that, the property premises can be assessed for this particular purpose at ₹ 2,66,90,776.00 (Rupees Two Crore Sixty Six Lakhs Ninety Thousands Seven Hundred And Seventy Six Only).

The valuation of the property is based on the documents produced by the concern. Legal aspects have not been taken into considerations while preparing this report.

Hence certified

For VASTUKALA CONSULTANTS (I) PVT. LTD.

Director Auth. Sign.



Manoj Chalikwar

Govt. Reg. Valuer Chartered Engineer (India) Reg. No. IBBI/RV/07/2018/10366

Cosmos Bank Empanelment No.: HO/CREDIT/67/ 2019-20

Encl.: Valuation report



Our Pan India Presence at:

NandedMumbai

💡 Aurangabad 🛛 🦓 Pune

♥ Thane♥ Nashik

ne 🛾 🖓 Ahmedabad 📿 Delhi NCR

♥ Rajkot

Raipur Jaipur

Regd. Office

B1-001, U/B Floor, BOOMERANG, Chandivali Farm Road, Powai, Andheri East, **Mumbai**: 400072, (M.S), India



mumbai@vastukala.co.in
www.vastukala.co.in

Residential Flat No. 702, 7th Floor, **"The Udichi Co-op. Hsg. Soc. Ltd."**, Krishna Kunj, TPS No. II, Plot No. 16, Paranjape Scheme 'A', (Private), Thanawala Lane, Off. V. S. Khandekar Marg, Village - Vile Parle, Municipality Ward No. K/East, Taluka - Andheri, District - Mumbai Suburban, Vile Parle (East), Mumbai, PIN - 400 057, State - Maharashtra, India Form 0-1

(See Rule 8 D)

REPORT OF VALUATION OF IMMOVABLE PROPERTY (OTHER THAN AGRICULTURAL LANDS, PLANTATIONS, FORESTS, MINES AND QUARRIES)

GENERAL:

1	Purpose for which the valuation is made	To assess Fair Market Value as on 29.07.2024 for Bank Loan Purpose.		
1	Date of inspection	23.07.2024		
3	Name of the owner / owners	Mr. Sunil Laxmilal Jain & Mrs. Sapna Sunil Jain		
4	If the property is under joint ownership / co-ownership, share of each such owner. Are the shares undivided?	Joint Ownership Details of ownership share is not available		
5 Brief description of the property		Address: Residential Flat No. 702, 7th Floor, "The Udich Co-op. Hsg. Soc. Ltd.", Krishna Kunj, TPS No. II, Plot No. 16, Paranjape Scheme 'A', (Private), Thanawala Lane, Off V. S. Khandekar Marg, Village - Vile Parle, Municipality Ward No. K/East, Taluka - Andheri, District - Mumba Suburban, Vile Parle (East), Mumbai, PIN - 400 057, State Maharashtra, India. Contact Person: Mr. Sunil Laxmilal Jain (Owner) Contact No. 9819085367		
6	Location, Street, ward no	Municipality Ward No - K/East, Paranjape Scheme 'A', (Private), Thanawala Lane Village - Vile Parle, District - Mumbai Suburban		
7	Survey / Plot No. of land	CTS No - 567/A, 567/1 & 2 of Village - Vile Parle, Plot No - 16		
8	Is the property situated in residential/ commercial/ mixed area/ Residential area?	Residential Area		
9	Classification of locality-high class/ middle class/poor class	Middle Class		
10	Proximity to civic amenities like schools, Hospitals, Units, market, cinemas etc.	All the amenities are available in the vicinity		
11	Means and proximity to surface communication by which the locality is served	Served by Buses, Taxies, Auto and Private Cars		
	LAND			





12	Area of Unit supported by documentary proof. Shape, dimension and physical features	Carpet Area in Sq. Ft. = 843.11 (Area as per Site measurement) Carpet Area in Sq. Ft. = 776.00 (Area As Per Agreement for sale) Built Up Area in Sq. Ft. = 931.20 (Carpet Area + 20%)
13	Roads, Streets or lanes on which the land is abutting	Village - Vile Parle, Taluka - Andheri, District - Mumbai Suburban, Pin - PIN - 400 057
14	If freehold or leasehold land	Free Hold.
15	If leasehold, the name of Lessor/lessee, nature of lease, date of commencement and termination of lease and terms of renewal of lease. (i) Initial Premium (ii) Ground Rent payable per annum (iii) Unearned increased payable to the Lessor in the event of sale or transfer	N.A.
16	Is there any restriction covenant in regard to use of land? If so, attach a copy of the covenant.	As per documents
17	Are there any agreements of easements? If so, attach a copy of the covenant	Information not available
18	Does the land fall in an area included in any Town Planning Scheme or any Development Plan of Government or any statutory body? If so, give Particulars.	Information not available
19	Has any contribution been made towards development or is any demand for such contribution still outstanding?	Information not available
20	Has the whole or part of the land been notified for acquisition by government or any statutory body? Give date of the notification.	No
	Attach a dimensioned site plan	N.A.
	IMPROVEMENTS	
22	Attach plans and elevations of all structures standing on the land and a lay-out plan.	Information not available
23	Furnish technical details of the building on a separate sheet (The Annexure to this form may be used)	Attached
24	Is the building owner occupied/ tenanted/ both?	Owner Occupied - Mr. Sunil Laxmilal Jain
	If the property owner occupied, specify portion and extent of area under owner-occupation	Fully Owner Occupied





25	What is the Floor Space Index permissible and Percentage actually utilized?		Floor Space Index permissible - As per MCGM norms Percentage actually utilized – Details not available		
26	RENTS	s			
	(i)	Names of tenants/ lessees/ licensees, etc	Owner Occupied - Mr. Sunil Laxmilal Jain		
	(ii)	Portions in their occupation	Fully Owner Occupied		
	(iii) Monthly or annual rent/compensation/license fee, etc. paid by each		56,600.00 (Expected rental income per month)		
	(iv) Gross amount received for the whole property		N.A.		
27		y of the occupants related to, or close to ss associates of the owner?	Information not available		
28	Is separate amount being recovered for the use of fixtures, like fans, geysers, refrigerators, cooking ranges, built-in wardrobes, etc. or for services charges? If so, give details		N. A.		
29		etails of the water and electricity charges, If any, orne by the owner	N. A.		
30		e tenant to bear the whole or part of the cost and maintenance? Give particulars	N. A.		
31	If a lift is installed, who is to bear the cost of maintenance and operation- owner or tenant?		N. A.		
32	If a pump is installed, who is to bear the cost of maintenance and operation- owner or tenant?		N. A.		
33	Who has to bear the cost of electricity charges for lighting of common space like entrance hall, stairs, passage, compound, etc. owner or tenant?		N. A.		
34	What is the amount of property tax? Who is to bear it? Give details with documentary proof		Information not available		
35	Is the building insured? If so, give the policy no., amount for which it is insured and the annual premium		Information not available		
36	Is any dispute between landlord and tenant regarding rent pending in a court of rent?		N. A.		
37	Has any standard rent been fixed for the premises under any law relating to the control of rent?		N. A.		
26	SALES	3			
37	Give instances of sales of immovable property in the locality on a separate sheet, indicating the Name and address of the property, registration No., sale price and area of land sold.		As per sub registrar of assurance records		
38	Land rate adopted in this valuation		N. A. as the property under consideration is a Residential in a building. The rate is considered as composite rate.		





An ISO 9001: 2015 Certified Company

39	If sale instances are not available or not relied up on, the basis of arriving at the land rate	N. A.
40	COST OF CONSTRUCTION	
41	Year of commencement of construction and year of completion	Year of Completion – 2012 (As per site information)
42	What was the method of construction, by contract/By employing Labour directly/ both?	N. A.
43	For items of work done on contract, produce copies of agreements	N. A.
44	For items of work done by engaging Labour directly, give basic rates of materials and Labour supported by documentary proof.	N. A.
	Remark:	(TM)

PART II- VALUATION

GENERAL:

Under the instruction of Cosmos Bank, Vile Parle (East) Branch Branch to assess Fair Market Value as on 29.07.2024 for Residential Flat No. 702, 7th Floor, **"The Udichi Co-op. Hsg. Soc. Ltd."**, Krishna Kunj, TPS No. II, Plot No. 16, Paranjape Scheme 'A', (Private), Thanawala Lane, Off. V. S. Khandekar Marg, Village - Vile Parle, Municipality Ward No. K/East, Taluka - Andheri, District - Mumbai Suburban, Vile Parle (East), Mumbai, PIN - 400 057, State - Maharashtra, India belongs to **Mr. Sunil Laxmilal Jain**.

We are in receipt of the following documents:

1)	Copy of Agreement for sale Registration No.10893/2010 Dated 17.09.2010 between M/s. Lakshmi Builders And Developers(The Developers) And Mr. Sunil Laxmilal Jain & Mrs. Sapna Sunil Jain(The Purchasers).
2)	Copy of Commencement Certificate No. CE/9332/WS/Ak Dated 19.09.2009 issued by Municipal Corporation of Greater Mumbai.
3)	Copy of Society Maintenance Bill No. 16 Dated 29.04.2024in the name of Mr. S. L. Jain issued by Udichi Co-op. Hsg. Soc. Ltd
4)	Copy of Share Certificate No. 16bearing Nos. 76 to 80 having 5 Shares of Rs. 50/- each dated 15/10/2013 in the name of Mr. Sunil Laxmilal Jain issued by The Udichi Co-op. Hsg. Soc. Ltd
5)	Copy of Property Tax No. KE0306080050016 Dated 26.02.2024.

Location

The said building is located at bearing Plot No - 16 inMunicipality Ward No - K/East, Village - Vile Parle, Taluka - Andheri, District - Mumbai Suburban, PIN - 400 057. The property falls in Residential Zone. It is at a traveling distance 450m from Vile Parle Railway Station.

Building



Since 1989



Valuers & Appraisers

Architects & Marchitects (1)

The Consultants (1)

Lander's Engineer

MH2010 PUTS

The building under reference is having Stilt + 7 Upper Floors. It is a R.C.C. Framed Structure with 9" thick external walls and 6" Thk. Brick Masonery walls. The external condition of building is Good. The building is used for Residential purpose. 7th Floor is having 2 Residential Flat. The building is having 1 lift.

Residential Flat:

The Residential Flat under reference is situated on the 7th Floor The composition of Residential Flat is 2 Bedroom + Living Room + Kitchen + 2 Toilet + Passage.+ Balcony Area This Residential Flat is Vitrified tiles flooring, Teak wood door frame with flush shutters, Powder coated Aluminum sliding windows, Concealed plumbing with C.P. fittings. Electrical wiring with concealed etc.

Valuation as on 29th July 2024

The Carpet Area of the Residential Flat	T:	776.00 Sq. Ft.
---	----	----------------

Deduct Depreciation:

:	2012 (As per site information)
:	60 Years
	12 Years
:	931.20 Sq. Ft. X ₹ 2,800.00 = ₹ 26,07,360.00
	18.00%
	₹ 4,69,224.00
V	₹ 2,26,643/- per Sq. M. i.e. ₹ 21,056/- per Sq. Ft.
	₹ 2,12,498/- per Sq. M. i.e. ₹ 19,742/- per Sq. Ft.
	776.00 Sq. Ft. X ₹ 35,000 = ₹2,71,60,000.00
	: : : : : : : : : : : : : : : : : : : :

(Area of property x market rate of developed land & Residential premises as on 2024 - 2025 published in The Indian Valuer's Directory and Reference Book for purpose of valuation. – Depreciation)

Fair value of the property as on 29th July 2024	:	₹ 2,71,60,000.00 - ₹ 4,69,224.00 = ₹ 2,66,90,776.00
Total Value of the property		₹₹ 2,66,90,776.00
The realizable value of the property	:	₹2,40,21,698.00
Distress value of the property	:	₹2,13,52,621.00
Insurable value of the property (931.20 X 2,800.00	:	₹26,07,360.00
Guideline value of the property (931.20 X 19742.00)	:	₹1,83,83,750.00

Taking into consideration above said facts, we can evaluate the value of Valuation Report of Residential Flat No. 702, 7th Floor, "The Udichi Co-op. Hsg. Soc. Ltd.", Krishna Kunj, TPS No. II, Plot No. 16, Paranjape Scheme 'A', (Private), Thanawala Lane, Off. V. S. Khandekar Marg, Village - Ville Parle, Municipality Ward No. K/East, Taluka - Andheri, District - Mumbai Suburban, Ville Parle (East), Mumbai, PIN - 400 057, State - Maharashtra, India for this particular purpose at ₹ 2,66,90,776.00 (Rupees Two Crore Sixty Six Lakhs Ninety Thousands Seven Hundred And Seventy Six Only) as on 29th July 2024



Since 1989



Valuers & Appraisers

Valuers & Appraisers

Architects & St.

Valuers & Appraisers

Architects & St.

Valuers & Engineer

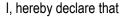
Lender's Engineer

MY2010 PTC 101

NOTES

- I, Manoj Chalikwar with my experience and ability to judgment I am of the considered opinion that the fair market value of the property as on 29th July 2024 is ₹ 2,66,90,776.00 (Rupees Two Crore Sixty Six Lakhs Ninety Thousands Seven Hundred And Seventy Six Only) Value varies with time and purpose and hence this value should not be referred for any purpose other than mentioned in this report.
- This valuation is done on the basis of information, which the valuer has obtained by information provided by the client about the premises and location of the surrounding area and also prevailing rates in the surrounding area, and further subject to document as mentioned in valuation report.
- 3. This valuer should not be held responsible for authentication of documents, clear title and other such related matters. For that purpose Latest Legal Opinion should be sought.

PART III- VALUATION



- a. The information furnished in part I is true and correct to the best of my knowledge and belief;
- b. I have no direct or indirect interest in the property valued:

ANNEXURE TO FORM 0-1

Technical details

Main Building

1	No. of floors and height of each floor	:	Stilt + 7 Upper Floors
2	Plinth area floor wise as per IS 3361-1966		N.A. as the said property is a Residential Flat Situated on 7 th Floor
3	Year of construction	• •	2012 (As per site information)
4	Estimated future life	••	48 Years Subject to proper, preventive periodic maintenance & structural repairs
5	Type of construction- load bearing walls/RCC frame/ steel frame	:	R.C.C. Framed Structure
6	Type of foundations	:	R.C.C. Foundation
7	Walls	:	All external walls are 9" thick and partition walls are 6" Thk. Brick Masonery.
8	Partitions	:	6" Thk. Brick Masonery.
9	Doors and Windows	:	Teak wood door frame with flush shutters, Powder coated Aluminum sliding windows, .
10	Flooring	:	Vitrified tiles flooring.



Valuers & Appraisers
Architects & Interior Designers (I)
Fee Consultants
Lander's Engineer
AMAZONO PTONIO

Technical details

Main Building

11	Finishing		:	Cement Plastering + POP Finish.
12	Roofing and terracing		:	R.C.C. slab.
13	Special a	rchitectural or decorative features, if any	:	No
14	(i)	Internal wiring – surface or conduit	:	Concealed plumbing with C.P. fittings. Electrical wiring with
	(ii)	Class of fittings: Superior/Ordinary/ Poor.		concealed
15	Sanitary i	installations	:	As per Requirement
	(i)	No. of water closets		
	(ii)	No. of lavatory basins	7	
	(iii)	No. of urinals		(TM)
	(iv)	No. of sink		
16	Class of fittings: Superior colored / superior white/ordinary.		:	Superior Colored
17	Compound wall Height and length Type of construction		:	6'.0" High, R.C.C. column with B. B. masonry wall
18	No. of lifts	s and capacity		1Lift
19	Underground sump – capacity and type of construction			Connected to Municipal Sewerage System
20	Over-head tank Location, capacity Type of construction			Connected to Municipal Sewerage System
21	Pumps- no. and their horse power			May be provided as per requirement
22	Roads and paving within the compound approximate area and type of paving		:	Chequred tiles in open spaces, etc.
23	Sewage disposal – whereas connected to public sewers, if septic tanks provided, no. and capacity			Connected to Municipal Sewerage System



Actual Site Photographs























Actual Site Photographs



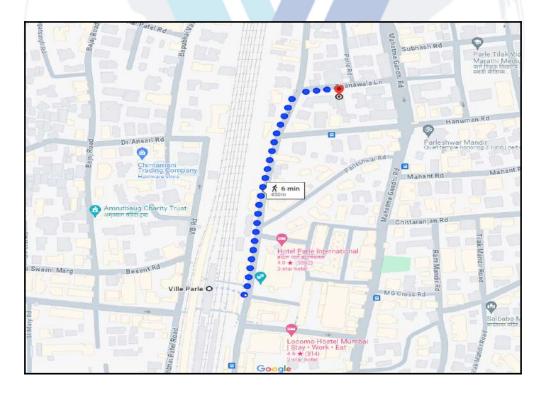




Route Map of the property



Note: Red marks shows the exact location of the property



Longitude Latitude: 19°6'12.6"N 72°50'44.8"E

Note: The Blue line shows the route to site distance from nearest Railway Station (Vile Parle - 450m).





Ready Reckoner Rate



Stamp Duty Ready Reckoner Market Value Rate for Flat	215850			
Increase by 5% on Flat Located on 7 th Floor	10792.5			
Stamp Duty Ready Reckoner Market Value Rate (After Increase/Decrease) (A)	2,26,643.00	Sq. Mtr.	21,056.00	Sq. Ft.
Stamp Duty Ready Reckoner Market value Rate for Land (B)	108770			
The difference between land rate and building rate(A-B=C)	117,872.50			
Percentage after Depreciation as per table(D)	12%			
Rate to be adopted after considering depreciation [B + (C X D)]	2,12,498.00	Sq. Mtr.	19,742.00	Sq. Ft.

Multi-Storied building with Lift

For residential premises / commercial unit / office on above floor in multistoried building, the rate mentioned in the ready reckoner will be increased as under:

	Location of Flat / Commercial Unit in the building	Rate
a)	On Ground to 4 Floors	No increase for all floors from ground to 4 floors



Since 1989



Valuers & Appraisers

Architects & Machiners (i)

Chert Consultants
Lender's Engineer

MH2010 PVLD

b)	5 Floors to 10 Floors	Increase by 5% on units located between 5 to 10 floors
c)	11 Floors to 20 Floors	Increase by 10% on units located between 11 to 20 floors
d)	21 Floors to 30 Floors	Increase by 15% on units located between 21 to 30 floors
e)	31 Floors and above	Increase by 20% on units located on 31 and above floors

Depreciation Percentage Table

Completed Age of Building in Years	Value in percent after depreciation		
	R.C.C Structure / other Pukka Structure	Cessed Building, Half or Semi-Pukka Structure & Kaccha Structure.	
0 to 2 Years	100%	100%	
Above 2 & up to 5 Years	95%	95%	
Above 5 Years	After initial 5 year for every year 1% depreciation is to be considered. However maximum deduction available as per this shall be 70% of Market Value rate	After initial 5 year for every year 1.5% depreciation is to be considered. However maximum deduction available as per this shall be 85% of Market Value rate	

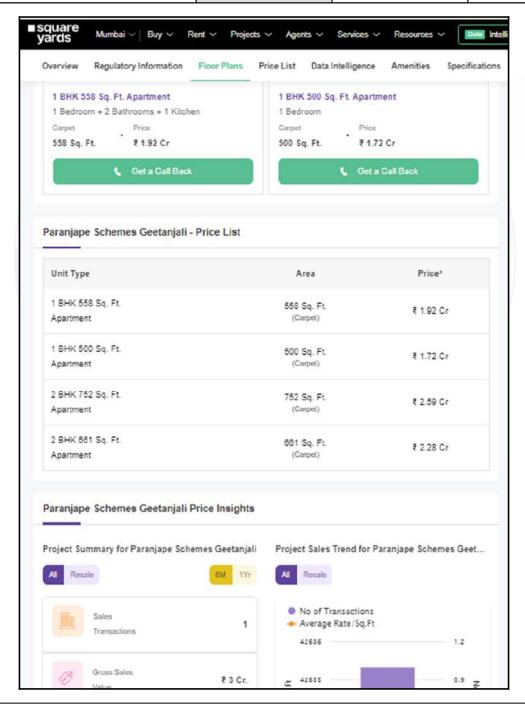






Price Indicators

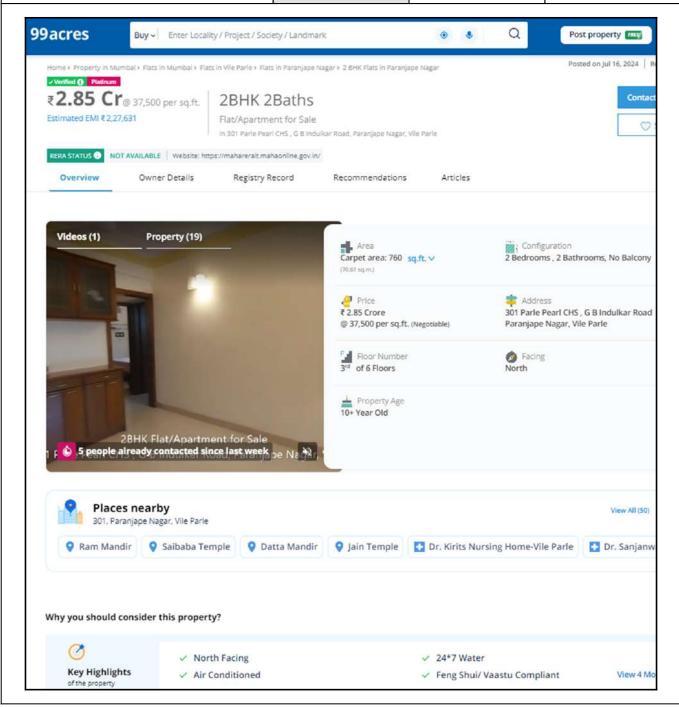
Property	Flat		
Source	square yards		
Floor	-		
	Carpet	Built Up	Saleable
Area	500.00	600.00	720.00
Percentage	-	20%	20%
Rate Per Sq. Ft.	₹34,400.00	₹28,667.00	₹23,889.00







Property	Flat		
Source	https://www.99acres.com/		
Floor	-		
	Carpet	Built Up	Saleable
Area	760.00	912.00	1,094.40
Percentage	-	20%	20%
Rate Per Sq. Ft.	₹37,500.00	₹31,250.00	₹26,042.00





Vastukala Consultants (I) Pvt. Ltd.

Sale Instances

Property	Flat		
Source	Index no.2		
Floor	-		
	Carpet	Built Up	Saleable
Area	1,024.40	1,229.28	1,475.14
Percentage	-	20%	20%
Rate Per Sq. Ft.	₹29,090.00	₹24,242.00	₹20,201.00

13142514

21-07-2024

Note:-Generated Through eSearch Module, For original report please contact concern SRO office. सूची क्र.2

दुय्यम निबंधक : सह दु.नि. अंधेरी 7 दस्त क्रमांक : 13142/2024

नोदंणी : Regn:63m

गावाचे नाव: विलेपार्ले

(1)विलेखाचा प्रकार	करारनामा
(2)मोबद्रता	29800000
(3) बाजारभाव(भानेपटटयाच्या बाबतितपटटाकार आकारणी देतो की पटटेदार ते नमुद करावे)	24143098.03
(४) भू-मापन,पोटहिस्सा व घरक्रमांक(असत्यास)	1) पालिकेचे नाव:Mumbai Ma.na.pa. इतर वर्णन :सदिनका नं: कमर्शियल युनिट नं 101, माळा नं: 1 ला मजला,ए विंग, इमारतीचे नाव: गाला केस्ट, ब्लॉक नं: विले पार्ले पूर्व, मुंबई, रोड : परांजपे बी स्कीम रोड क्र 1, इतर माहिती: सोबत बेसमेंट मध्ये एक मेकॅनिकल कारपार्कींग स्पेस((C.T.S. Number : 712 ;))
(5) क्षेत्रफळ	95.17 चौ.मीटर
(७)आकारणी किंवा जुडी देण्यात असेल तेव्हा.	
(7) दस्तपेवज करून देणा-पा/तिहून ठेवणा-या पक्षकाराचे नाव किंवा दिवाणी न्यायातयाचा हुकुमनामा किंवा आदेश असत्यास,प्रतिवादिचे नाव व पत्ता.	1): नाव:-करिष्मा रीयत्टी चे भागीदार विपीन गाता तर्फे मुखत्वार मयुर कुळकर्णी वय:- पत्ता:-प्तॉट नं: 435, माळा नं: -, इमारतीचे नाव: नवनीत भवन, ब्लॉक नं: दादर प, मुंबई, रोठ नं: भवानी शंकर रोठ, महाराष्ट्र, मुम्बई. पिन कोड:-400028 पेंन नं:-AAMFK4691H
(8)दस्तऐवज करुन घेणा-या पक्षकाराचे व किंवा दिवाणी न्यायालयाचा हुकुमनामा किंवा आदेश असल्यास,प्रतिवादिचे नाव व पत्ता	1): नाव:-निधी सत्होत्रा वय:-38; पत्ता:-प्तॉट नं: 10-ए,, माळा नं: -, इमारतीचे नाव: विना नगर,मॉडेल टाऊन, ब्लॉक नं: गेट नं 3,बालराजेश्वर रोड, रोड नं: मुंबई, महाराष्ट्र, मुम्बई. पिन कोड:-400080 पॅन नं:-ANBPM4031B
(९) दस्तऐवज करुन दिल्याचा दिनांक	19/07/2024
(10)दस्त नोंदणी केल्याचा दिनांक	19/07/2024
(11)अनुक्रमांक,खंड व पृष्ठ	13142/2024
(12)बाजारभावाप्रमाणे मुद्रांक शुल्क	1788000
(13) बाजारभावाप्रमाणे नोंदणी शुल्क	30000
(14)शेरा	
मुल्पांकनासाठी विचारात घेततेला तपशीत:-:	
मुद्रांक युक्क आकारतामा निवडलेला अनुच्छेद :- :	(i) within the limits of any Municipal Corporation or any Cantonment area annexed to it.





Property	Flat	Flat	
Source	Index no.2	Index no.2	
Floor	-		
	Carpet	Built Up	Saleable
Area	439.26	527.11	632.53
Percentage	-	20%	20%
Rate Per Sq. Ft.	₹32,782.00	₹27,319.00	₹22,766.00

12597514

13-07-2024

Note:-Generated Through eSearch Module,For original report please contact concern SRO office. सूची क्र.2

दुष्यम निबंधक : सह दु.नि. अंधेरी 7 दस्त क्रमांक : 12597/2024

नोदंणी : Regn:63m

गावाचे नाव: विलेपार्ले

(1)विलेखाचा प्रकार	करारनामा
(2)मोबद्दता	14400000
(३) बाजारभाव(भाडेपटटयाच्या बाबतितपटटाकार	12674872.03
आकारणी देतो की पटटेदार ते नमुद करावे)	
(४) भू-मायन,पोटहिस्सा व घरक्रमांक(असल्यास)	1) पालिकेचे नाव:Mumbai Ma.na.pa. इतर वर्णन :सदनिका नं: कमर्शियल युनिट नं 103, माळा नं:
	1 ला मजला,बी विंग, इमारतीचे नाव: गाला केस्ट, ब्लॉक नं: विले पार्ले पूर्व, मुंबई, रोड : परांजपे बी स्कीम
	रोड क्र 1, इतर माहिती: सोबत बेसमेंट मध्ये एक मेकॅनिकल कारपार्कींग स्पेस((C.T.S. Number :
	712;))
(5) क्षेत्रफळ	48.97 चौ.मीटर
(६)आकारणी किंवा जुडी देण्यात असेल तेव्हा.	
(७) दस्तऐवज करुन देणा-या/लिहून ठेवणा-या	1): नाव:-करिष्मा रीयल्टी चे भागीदार बिपीन गाता तर्फे मुखत्वार मयुर कुळकर्णी वय:- पत्ता:-प्लॉट नं: 435, माळा
पक्षकाराचे नाव किंवा दिवाणी न्यायालयाचा	नं: -, इमारतीचे नाव: नवनीत भवन, ब्लॉक नं: दादर प, मुंबई, रोड नं: भवानी शंकर रोड, महाराष्ट्र, मुम्बई. पिन
हुकुमनामा किंवा आदेश असल्यास,प्रतिवादिचे नाव	कोड:-400028 पॅन नं:-AAMFK4691H
व पत्ता.	
(8)दस्तऐवज करुन घेणा-या पक्षकाराचे व किंवा	1): नाव:-पूजा हर्ष पनानी बय:-32; पत्ता:-प्लॉट नं: 301, माळा नं: -, इमारतीचे नाव: श्री चैतण्य कुंज, ब्लॉक नं: नियर
दिवाणी न्यायालयाचा हुकुमनामा किंवा आदेश	पार्ले टिळक स्कुल, रोड नं: सुभाष रोड,वितेपार्ले पुर्व मुंबई , महाराष्ट्र, MUMBAI. पिन कोड:-400057 पॅन नं:-
असल्यास,प्रतिवादिचे नाव व पत्ता	EDOPS6755R
(९) दस्तऐवज करुन दित्याचा दिनांक	09/07/2024
(10)दस्त नोंदणी केल्याचा दिनांक	09/07/2024
(11)अनुक्रमांक,खंड व पृष्ठ	12597/2024
(12)बाजारभावाप्रमाणे मुद्रांक शुल्क	864000
(13)बाजारभावाप्रमाणे नोंदणी शुल्क	30000
(14)शेरा	
मुल्यांकनासाठी विचारात घेततेला तपशील:-:	
	(i) within the limits of any Municipal Corporation or any Cantonment area
	annexed to it.





DEFINITION OF VALUE FOR THIS SPECIFIC PURPOSE

This exercise is to assess Fair Market Value of the property under reference as on 29th July 2024

The term Value is defined as:

"The most probable price, as of a specified date, in cash, terms equivalent to cash, or in other precisely revealed terms for which the specified property rights would sell after reasonable exposure in a competitive market under all conditions requisite to a fair sale, with the buyer and seller each acting prudently knowledgeably and for self interest assuming that neither is under undue duress".

Fundamental assumptions and conditions presumed in this definition are:

- 1. Buyer and seller are motivated by self-interest.
- 2. Buyer and seller are well informed and are acting prudently.
- 3. The property is exposed for a reasonable time on the open market.
- 4. Payment is made in cash or equivalent or in specified financing terms.

UNDER LYING ASSUMPTIONS

- 1. We assume no responsibility for matters of legal nature affecting the property appraised or the title thereto, nor do we render our opinion as to the title, which is assumed to be good and marketable.
- 2. The property is valued as though under responsible ownership.
- 3. It is assumed that there are no hidden or unapparent conditions of the subsoil or structure that would render it more or less valuable. No responsibility is assumed for such conditions or for engineering that might be required to discover such factors.
- 4. There is no direct/ indirect interest in the property valued.
- 5. The rates for valuation of the property are in accordance with the Govt. approved rates and prevailing market rates.





An ISO 9001: 2015 Certified Company

DECLARATION OF PROFESSIONAL FEES CHARGED

We hereby declare that, our professional fees are not contingent upon the valuation findings. However, if the statute AND/OR clients demands that, the fees should be charged on the percentage of assessed value then, with the full knowledge of the AND/OR end user, it is being charged accordingly.

VALUATION OF THE PROPERTY PREMISES

Considering various parameters recorded herein above, existing economic scenario, and the information that is available with reference to the development of neighborhood and method selected for valuation, we are of the opinion that, the property premises can be assessed and valued for banking purpose as on day for ₹ 2,66,90,776.00 (Rupees Two Crore Sixty Six Lakhs Ninety Thousands Seven Hundred And Seventy Six Only).

For VASTUKALA CONSULTANTS (I) PVT. LTD.

Director Auth. Sign.

Manoj Chalikwar

Govt. Reg. Valuer

Chartered Engineer (India)

Reg. No. IBBI/RV/07/2018/10366

Cosmos Bank Empanelment No.: HO/CREDIT/67/ 2019-20



