

Vastukala Consultants (I) Pvt. Ltd.

Valuation Report of the Immovable Property



Details of the property under consideration:

Name of Borrower: M/s. Refking Cottsoya Pvt. Ltd.

Name of Owner: Mr. Girish Manohar Singare

Residential Land Bearing Plot Nos. 49/Part, 50 & 51/Part, Survey No. 356, C.T.S. No. 6974/B-49, 6974/B-50 & 6974/B-51, Near VSS Collage, Nariman Nagar, Taluka & District - Jalna, PIN - 4310213, State - Maharashtra, Country - India

Longitude Latitude: 19°50'16.0"N 75°53'40.8"E

Intended User:

State Bank of India

Stressed Assets Management Branch 1 - Colaba

"The Arcade", 2nd Floor, World Trade Centre, Cuffe Parade, Colaba, Mumbai - 400 005, State - Maharashtra, Country - India



Our Pan India Presence at:

Nanded Mumbai

💡 Aurangabad 💡 Pune

Thane Nashik

♀Rajkot

Ahmedabad Opelhi NCR 💡 Raipur

Jaipur

Regd. Office

B1-001, U/B Floor, BOOMERANG, Chandivali Farm Road, Powai, Andheri East, Mumbai: 400072, (M.S), India

+91 2247495919

🔀 mumbai@vastukala.co.in www.vastukala.co.in

INDEX

Par	rticulars	Page No.
1.	VALUATION OPINION REPORT	3
2.	VALUATION REPORT (IN RESPECT OF RESIDENTIAL LAND)	4
3.	TOTAL ABSTRACT OF THE ENTIRE PROPERTY	
4.	JUSTIFICATION FOR PRICE /RATE	9
5.	METHOD OF VALUATION / APPROACH	9
6.	ACTUAL SITE PHOTOGRAPHS	
7.	ROUTE MAP OF THE PROPERTY	11
8.	READY RECKONER RATE	
9.	PRICE INDICATORS	
10.	DECLARATION-CUM-UNDERTAKING	16
11.	ASSUMPTIONS, DISCLAIMERS, LIMITATIONS & QUALIFICATIONS	19
12.	ASSUMPTIONS, CAVEATS, LIMITATION AND DISCLAIMERS	21
13.	MODEL CODE OF CONDUCT FOR VALUERS	22







Vastukala Consultants (I) Pvt. Ltd.

Page 3 of 24

Vastu/Mumbai/07/2024/009653/2307358 23/9-362-AM

Date: 23.07.2024

1. VALUATION OPINION REPORT

This is to certify that the property Residential Land Bearing Plot Nos. 49/Part, 50 & 51/Part, Survey No. 356, C.T.S. No. 6974/B-49, 6974/B-50 & 6974/B-51, Near VSS Collage, Nariman Nagar, Taluka & District - Jalna, PIN - 4310213, State - Maharashtra, Country - India belongs to **Mr. Girish Manohar Singare.**

Boundaries of the property Amalgamated Plot Nos. 49/Part, 50, 51/Part, 52 & 53/Part, 54/Part

North : Residential Row House

South : Jai Mata Di Apartment

East : 6.00 M. Wide Road

West : Raja Apartment & Other structures

Considering various parameters recorded, existing economic scenario, and the information that is available with reference to the development of neighborhood and method selected for valuation, we are of the opinion that, the property premises can be assessed SARFAESI Securitisation and Reconstruction of Financial Assets and Enforcement of Security Interest Act, 2002 purpose at –

Particulars	Fair Market Value In (₹)	Realizable Value In (₹)	Distress Sale Value In (₹)
Residential Land	1,03,66,000/-	88,11,100/-	72,56,200/-

The valuation of the property is based on the documents produced by the concerned. Legal aspects have not been taken into consideration while preparing this valuation report.

Hence certified.

For VASTUKALA CONSULTANTS (I) PVT. LTD.



Director

Auth. Sign.

Sharadkumar B. Chalikwar

Govt. Reg. Valuer Chartered Engineer (India) Reg. No. (N) CCIT/1-14/52/2008-09

SBI Empanelment No.: SME/TCC/2017-18/942/178

💡 Aurangabad 🛛 🦓 Pune

Encl: Valuation report.



Our Pan India Presence at:

NandedMumbai

♥ Thane♥ Nashik

Ahmedabad Opelhi NCR

Rajkot

Raipur Jaipur

Read. Office

B1-001, U/B Floor, BOOMERANG, Chandivali Farm Road, Powai, Andheri East, **Mumbai**: 400072, (M.S), India

+91 2247495919

mumbai@vastukala.co.in
www.vastukala.co.in

Vastukala Consultants (I) Pvt. Ltd.

B1-001, U/B Floor, Boomerang, Chandivali Farm Road, Powai, Andheri (East), Mumbai – 400 072

To,

The Branch Manager, State Bank of India

Stressed Assets Management Branch 1 - Colaba

The Arcade", 2nd Floor, World Trade Centre, Cuffe Parade, Colaba, Mumbai - 400 005, State - Maharashtra, Country - India

2. VALUATION REPORT (IN RESPECT OF RESIDENTIAL LAND)

ı	General		
1.	Purpose for which the valuation is made	:	As per the request from State Bank of India, Stressed Assets Management Branch 1 - Colaba to assess SARFAESI Securitisation and Reconstruction of Financial Assets and Enforcement of Security Interest Act, 2002 purpose at –
2.	a) Date of inspection	:	04.07.2024
	b) Date on which the valuation is made	1:	23.07.2024
3.	Copy of List of documents produced for perusal		
	 Sale Deed, Reg. No. 2406/2013 dated 1 Mr. Girish Manohar Singare (The Purcha Title Search Report dated 10.01.2022 iss 	ser	
4.	Name of the owner(s) and his / their address (es) with Phone no. (details of share of each owner in case of joint ownership)		Mr. Girish Manohar Singare Address: Residential Land Bearing Plot Nos. 49/Part, 50 & 51/Part, Survey No. 356, C.T.S. No. 6974/B-49, 6974/B-50 & 6974/B-51, Near VSS Collage, Nariman Nagar, Taluka & District - Jalna, PIN - 4310213, State - Maharashtra, Country - India. Contact Person: Mr. Sagar Singare (Owner's relative) Mobile No. +91 77740 09822
5.	Brief description of the property (Including Leasehold / freehold etc.)	:	
	immovable property comprises of freehold Nalna Railway Station. Land:	N.A	ring basic infrastructure, well connected by road and train. The Land. It is located at about 1.1 km. travelling distance from 1/Part, 52 & 53/Part, 54/Part are amalgamated. No individual



Since 1989

Collector Jalna dated 17.06.1995.



identification of plot is there. The property under consideration is Plot Nos. 49/Part, 50 & 51/Part. As Per Title Search Report, the plots are converted for residential purpose vide N.A. Permission from office of the Hon'ble



	As ne	r Sale De	eed, the Lan	d area is as below					
		ot No.	C.T.S. No						
		9/Part	6974/B-49		_				
		50	6974/B-50		_				
51/Part 6974/B-51 91.35		_							
		al Area	001 1/10 0	259.1	_				
			eed the pla			. M., which is consid	lered for valu	ation	
6.		ion of pro		13 arca 13 203.10		ini, willon is consic	icica ioi vaia	utioii.	
0.			Survey No.			Plot Nos. 49/Part, 5	0 & 51/Part S	urvev N	lo 356
		Door No.	ourvey ivo.		:	-	o a o i/i ait, o	urvey r	10. 000
			. / Village		:	C.T.S. No. 6974/B Jalna	-49, 6974/B-5	50 & 6	974/B-51, Village -
	۷/ ۱/	Vard / Ta	luko			Taluka - Jalna			
		varu / Ta //andal / [:	District - Jalna			
7.				ortv.	÷		looring Dlot N	00 40	/Dort 50 9 51/Dort
1.	rusia	i addi ess	of the prop	∃rty			_		/Part, 50 & 51/Part,
									6974/B-50 & 6974/B-
								_	, Taluka & District -
		/				Jalna, PIN - 431021	3, State - Mah	arasht	ra, Country – India.
8.	City /	Town	44		:	Jalna			\
Residential area		:	Yes						
		nercial ar	ea		÷	No			
	Indust	trial area			1	No			
9.	Class	ification o	of the area						1.
	i) High	n / Middle	e / Poor		7	Middle Class			1
	ii) Urb	an / Sem	ni Urban / Ru	ıral	4	Urban Area			/
10.	Coming under Corporation limit / Village Panchayat / Municipality			Jalna Municipal Cor	poration		Ps		
				y State / Central		No			al/
11.				ban Land Ceiling agency area/	:				
			a / cantonme						
12.	In Ca	ase it i	is Commei	cial Land, any		Yes		as/	
	conve		o house						
13.		-	the property						
		articular		North		South	East		West
					Α	s per Site Inspection	i		
	Amalo	gamated	Plot R	esidential Row		Jai Mata Di	6.00 M. W	'ide	Raja Apartment &
	Nos. 4	49/Part, 5	50,	House		Apartment	Road		Other structures
	51/Pa	rt, 52 &				·			
	53/Pa	rt, 54/Pa	rt						
						per Documents			
		los. 49/Pa 51/Part	art, Plo	No. 52	PI	ot No. 48	6.00 M. Wide Road)	Survey No. 355
14.1	Dimer	nsions of	the site		:				
						Α			В
						As per the Sal	e Deed		Actuals
	North				:	N A as the plot ::	nder consider	ation is	irregular in shape.
	South				:	iv. A. as the piot u	HUCH COHOLUEIA	2001115	iiregulai iii Silape.



Valuers & Appraisers
Architects &
For Community

For Community

Lender's Engineer

And Profits

	East	:	
	West		
14.2	Latitude, Longitude & Co-ordinates of property	:	19°50'16.0"N 75°53'40.8"E
14.	Extent of the site		Land area = 259.15 Sq. M.
15.	Extent of the site considered for Valuation (least of 14A& 14B)	:	(As per Sale Deed)
16	Whether occupied by the owner / tenant? If occupied by tenant since how long? Rent received per month.	:	Vacant plot of land under Owner's possession
II	CHARACTERSTICS OF THE SITE		
1.	Classification of locality		Middle lass
2.	Development of surrounding areas	:	Under developing residential area
3.	Possibility of frequent flooding/ submerging	:	No
4.	Feasibility to the Civic amenities like School, Hospital, Bus Stop, Market etc.	:	All available near by
5.	Level of land with topographical conditions	:	Plain land
6.	Shape of land	:	Irregular in Shape
7.	Type of use to which it can be put	:	Residential
8.	Any usage restriction	1:	Residential
9.	Is plot in town planning approved layout?	:	Yes
10.	Corner plot or intermittent plot?	:)	Intermittent
11.	Road facilities		Yes
12.	Type of road available at present	1	Tar Road
13.	Width of road – is it below 12 meter or more than 20 ft.	: \	20 ft. Wide Road
14.	Is it a Land – Locked land?		No
15.	Water potentiality	:	N.A. as the property is open land
16.	Underground sewerage system	:	N.A. as the property is open land
17.	Is Power supply is available in the site	/ :	N.A. as the property is open land
18.	Advantages of the site	:	Located in developing Residential cum Commercial Area
19.	Special remarks, if any like threat of		
	acquisition of land for publics service		
	purposes, road widening or applicability		No
	of CRZ provisions etc. (Distance from	·	
	sea-cost / tidal level must be		
D 1	incorporated)		
	- A (Valuation of land)		Landana 050 45 On M
1	Size of plot	:	Land area = 259.15 Sq. M. (As per Sale Deed)
	North & South	:	N. A. as the plot under consideration is irregular in shape.
	East & West	:	14. A. as the plot under consideration is irregular in shape.
2	Total extent of the plot	:	Land area = 259.15 Sq. M. (As per Sale Deed)
3	Prevailing market rate (Along with details /	:	₹ 35,000/- to 45,000/- per Sq. M.
-	reference of at least two latest deals /	ľ	Sale instances are not available and hence not attached in
	transactions with respect to adjacent		the report.
	properties in the areas)		Details of online listings are attached with the report.





4	Ready Reckoner rate from Government Portal	:	₹ 8,410/- per Sq. M.
	In case of variation of 20% or more in the valuation proposed by the valuer and the Guideline value provided in the State Govt. notification or Income Tax Gazette justification on variation has to be given.	:	It is a foregone conclusion that market value is always more than RR prices. As the RR rates are fixed by respective state governments for computing stamp duty / regn. Fees. Thus, the rates differ from place to place and location. Amenities per se as evident from the fact that even RR rates decided by Govt. differ.
5	Assessed / adopted rate of valuation of Land	:	₹ 40,000/- per Sq. M.
6	Estimated value of land	:	₹ 1,03,66,000/-
Part	– B (Valuation of Building)		
1	Technical details of the building	1	
	a) Type of Building (Residential / Commercial / Industrial)	:	N.A. as the property is open land
	b) Type of construction (Load bearing / RCC / Steel Framed)	:	N.A. as the property is open land
	c) Year of construction	:	N.A. as the property is open land
	d) Number of floors and height of each floor including basement, if any	:	N.A. as the property is open land
	e) Plinth area floor-wise	:	N.A. as the property is open land
	f) Condition of the building	\:	N.A. as the property is open land
	i) Exterior – Excellent, Good, Normal, Poor		N.A. as the property is open land
	ii) Interior – Excellent, Good, Normal, Poor	(N.A. as the property is open land
	g) Date of issue and validity of layout of approved map		N.A. as the property is open land
	h) Approved map / plan issuing authority		4]/
	i) Whether genuineness or authenticity of approved map / plan is verified	:	
	j) Any other comments by our empaneled valuers on authentic of approved plan	÷	No

Specifications of construction (floor-wise) in respect of

Sr.			
No.	Description		
	F 1. C		NIA (I
1.	Foundation	Ŀ	N.A. as the property is open land
2.	Basement	:	N.A. as the property is open land
3.	Superstructure	:	N.A. as the property is open land
4.	Joinery / Doors & Windows (Please furnish details about size of frames, shutters, glazing, fitting etc. and specify the species of timber	:	N.A. as the property is open land
5.	RCC Works	:	N.A. as the property is open land
6.	Plastering	:	N.A. as the property is open land
7.	Flooring, Skirting, dado	:	N.A. as the property is open land
8.	Special finish as marble, granite, wooden paneling, grills etc.	:	N.A. as the property is open land
9.	Roofing including weatherproof course	:	N.A. as the property is open land





	Page	8	of	2
--	------	---	----	---

10.	Drainage	1:	N.A. as the property is open land
2.	Compound Wall	:	
	Height	1	
	Length	1	Not existing
	Type of construction	1	-
3.	Electrical installation	:	
	Type of wiring	1:	N.A. as the property is open land
	Class of fittings (superior / ordinary / poor)	1	N.A. as the property is open land
	Number of light points	1	N.A. as the property is open land
	Fan points	:	N.A. as the property is open land
	Spare plug points	:	N.A. as the property is open land
	Any other item	_ :	-
4.	Plumbing installation	50	
	a) No. of water closets and their type		N.A. as the property is open land
	b) No. of wash basins	1	N.A. as the property is open land
	c) No. of urinals		N.A. as the property is open land
	d) No. of bathtubs	:	
	e) Water meters, taps etc.	1	N.A. as the property is open land
	f) Any other fixtures	:	N.A. as the property is open land

Part -	- C (Extra Items)	:	Amount in ₹
1.	Portico	:	N.A. as the property is open land
2.	Ornamental front door		
3.	Sit out / Verandah with steel grills	- 1	
4.	Overhead water tank		
5.	Extra steel / collapsible gates	\vee :	
	Total		

Part -	- D (Amenities)	:	Amount in ₹
1.	Wardrobes	l i	N.A. as the property is open land
2.	Glazed tiles		_/ //
3.	Extra sinks and bathtub	1:	
4.	Marble / ceramic tiles flooring		
5.	Interior decorations	:	
6.	Architectural elevation works		
7.	Paneling works		
8.	Aluminum works		
9.	Aluminum handrails		
10.	False ceiling		
	Total		

	– E (Miscellaneous)	:	Amount in ₹
1.	Separate toilet room	:	N.A. as the property is open land
2.	Separate lumber room	:	
3.	Separate water tank / sump	:	
4.	Trees, gardening	:	
	Total		

Part – F (Services)	:	Amount in ₹
Water supply arrangements	:	N.A. as the property is open land
Drainage arrangements	:	



Since 1989



CONSULTANTO
Valuers & Appraisers

Architects &

Internot Designers

Consultants

Lender's Engineer

AM2010 PVU

3.	Compound wall	:	
4.	C.B. deposits, fittings etc.	:	
5.	Pavement		
	Total		

Government Value

Particulars	Area in Sq. Ft.	Rate in ₹	Value in ₹
Land	259.15	8,410/-	21,79,452/-

3. TOTAL ABSTRACT OF THE ENTIRE PROPERTY

Part - A	Land	₹ 1,03,66,000/-
Part - B	Buildings	
Part – C	Compound Wall	A (TM)
Part – D	Amenities	
Part - E	Pavement	
Part - F	Services	
	Fair Market Value In (₹)	₹ 1,03,66,000/-
	Realizable Value In (₹)	₹ 88,11,100/-
	Distress Sale Value In (₹)	₹ 72,56,200/-
	Insurable Value In (₹)	N.A. as the property is open land
Remarks		

4. JUSTIFICATION FOR PRICE /RATE

The Market Value of the property is based on facts of markets discovered by us during our enquiries, however the government rate value in this case is less than the market value arrived by us. We are of the opinion that the value arrive by us will prove to be correct if an Auction of the subject property is carried out. As far as Market Value in Index II is concerned, it is not possible to comment on same, may be government rates are fixed by sampling during same point of time in part and whereas, Market values change every month.

In most of the cases the actual deal amount or Transaction value is not reflected in Index II because of various Market practices. As Valuer, we always try to give a value which is correct reflection of actual transaction value irrespective of any factors in market.

5. METHOD OF VALUATION / APPROACH

Land cost can be estimated using the Sales Comparison Approach or Market Approach by studying recent sales of land close to the subject property, and these sales should be comparable in size and location with subject property.

This approach is most commonly used for real estate properties that are not easily sold like schools, hospitals, government buildings and above type of property.

As the property is a residential land, we have adopted Cost approach for the purpose of valuation. The Price for similar type of property in the nearby vicinity is in the range of ₹ 35,000/- to 45,000/- per Sq. M. As the plot under reference is residential Land, we have adopted ₹ 40,000/- per Sq. M. for the purpose of valuation. Considering the rate with attached report, current market conditions, demand and supply position, Land size, location, sustained demand for residential Plot, all round development of residential and Commercial application in the locality etc.

The saleability of the property is: Normal

Likely rental values in future in: N.A. Any likely income it may generate: N.A.



Valuers & Appraisers
Architects & Appraisers
Control Designers
Con

An ISO 9001: 2015 Certified Company

6. ACTUAL SITE PHOTOGRAPHS









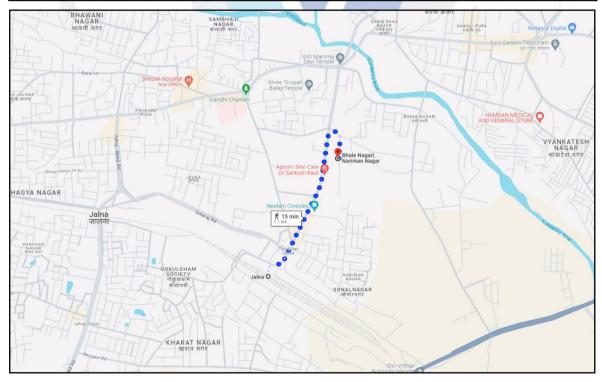




7. ROUTE MAP OF THE PROPERTY

Site u/r





Longitude Latitude: 19°50'16.0"N 75°53'40.8"E

Note: The Blue line shows the route to site from nearest railway station (Jalna – 1.1 KM.)



Since 1989





8. READY RECKONER RATE

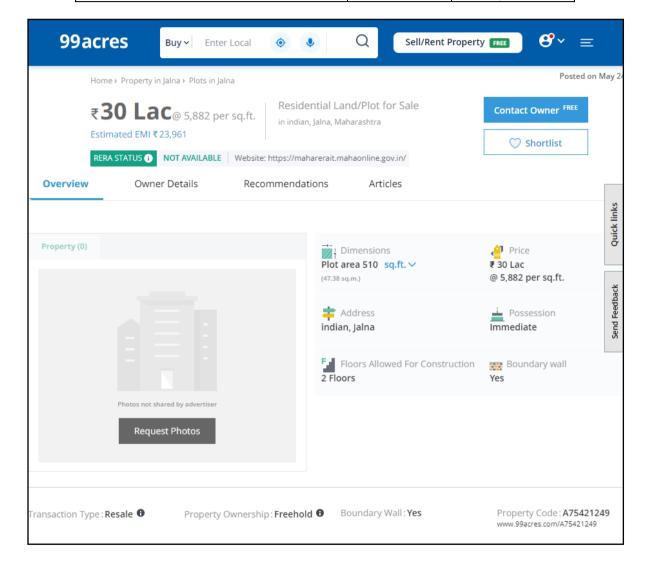






9. PRICE INDICATORS

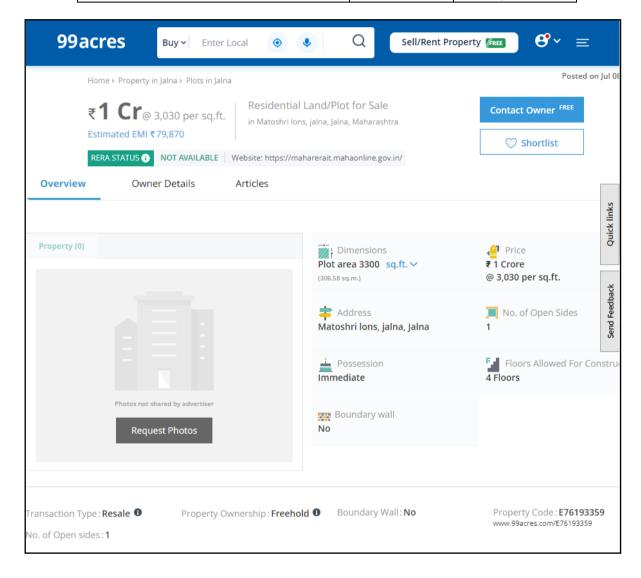
Property	Residential Land
Source	https://www.99acres.com/
Particulars	Area in Sq. M. Rate per Sq. M.
Residential Plot	47.38 63,317.00





PRICE INDICATORS

Property	Residential Land
Source	https://www.99acres.com/
Particulars	Area in Sq. M. Rate per Sq. M.
Residential Plot	306.58 32,618.00







As a result of my appraisal and analysis, it is my considered opinion that the Fair Market Value for this particular above property in the prevailing condition with aforesaid specification is ₹ 1,03,66,000/- (Rupees One Crore Three Lakh Sixty Six Thousand Only). The Realizable Value of the above property is ₹ 88,11,100/- (Rupees Eighty Eight Lakh Eleven Thousand One Hundred Only). The Distress Sale Value is ₹ 72,56,200/- (Rupees Seventy Two Lakh Fifty Six Thousand Two Hundred Only).

Place: Mumbai Date: 23.07.2024

For VASTUKALA CONSULTANTS (I) PVT. LTD.

Director Auth. Sign.

Sharadkumar B. Chalikwar

Govt. Reg. Valuer Chartered Engineer (India)

Reg. No. (N) CCIT/1-14/52/2008-09

SBI Empanelment No.: SME/TCC/2017-18/942/178

The undersigned	d has inspected the property detailed i	n the Valuation Report dated
The undereigned	a ride inspected the property detailed i	This valuation respect dated
on	We are satisfied that the	fair and reasonable market value of the property is
₹	(Rupees	
	onl	y).
Date		
		Signature (Name & Designation of the Inspecting Official/s

Enclosures

Declaration-cum-undertaking from the valuer (Annexure- IV)

Attached



Countersigned

(BRANCH MANAGER)



Attached

Model code of conduct for valuer - (Annexure - V)

(Annexure-IV)

10. DECLARATION-CUM-UNDERTAKING

- I, Sharadkumar B. Chalikwar son of Shri. Baburao Chalikwar do hereby solemnly affirm and state that:
 - a) I am a citizen of India.
 - b) I will not undertake valuation of any assets in which I have a direct or indirect interest or become so interested at any time during a period of three years prior to my appointment as valuer or three years after the valuation of assets was conducted by me.
 - c) The information furnished in my valuation report dated 20.07.2024 is true and correct to the best of my knowledge and belief and I have made an impartial and true valuation of the property.
 - d) I/ my authorized representative has personally inspected the property on 04.07.2024. The work is not sub contracted to any other valuer and carried out by myself.
 - e) Valuation report is submitted in the format as prescribed by the bank.
 - f) I have not been depanelled / delisted by any other bank and in case any such depanelment by other banks during my empanelment with you, I will inform you within 3 days of such depanelment.
 - g) I have not been removed / dismissed from service / employment earlier.
 - h) I have not been convicted of any offence and sentenced to a term of imprisonment
 - i) I have not been found guilty of misconduct in my professional capacity.
 - j) I have not been declared to be unsound mind
 - k) I am not an undischarged bankrupt, or has not applied to be adjudicated as a bankrupt;
 - I) I am not an undischarged insolvent.
 - m) I have not been levied a penalty under section 271J of Income-tax Act, 1961 (43 of 1961) and time limit for filing appeal before Commissioner of Income-tax (Appeals) or Income-tax Appellate Tribunal, as the case may be has expired, or such penalty has been confirmed by Income-tax Appellate Tribunal, and five years have not elapsed after levy of such penalty



Valuers & Appraisers
Architects &
Architects &
Consultants
Consultants
Lender's Engineer

Lander's Engineer

- n) I have not been convicted of an offence connected with any proceeding under the Income Tax Act 1961. Wealth Tax Act 1957 or Gift Tax Act 1958 and
- o) My PAN Card number as applicable is AERPC9086P
- p) I undertake to keep you informed of any events or happenings which would make me ineligible for empanelment as a valuer
- q) I have not concealed or suppressed any material information, facts and records and I have made a complete and full disclosure
- r) I have read the Handbook on Policy, Standards and procedure for Real Estate Valuation, 2011 of the IBA and this report is in conformity to the "Standards" enshrined for valuation in the Part B of the above handbook to the best of my ability.
- s) I have read the International Valuation Standards (IVS) and the report submitted to the Bank for the respective asset class is in conformity to the "Standards" as enshrined for valuation in the IVS in "General Standards" and "Asset Standards" as applicable. The valuation report is submitted in the prescribed format of the bank.
- t) I abide by the Model Code of Conduct for empanelment of valuer in the Bank. (Annexure V A signed copy of same to be taken and kept along with this declaration)
- u) I am valuer registered with Insolvency & Bankruptcy Board of India (IBBI)
- v) My CIBIL Score and credit worthiness is as per Bank's guidelines.
- w) I am the Director of the company, who is competent to sign this valuation report.
- x) I will undertake the valuation work on receipt of Letter of Engagement generated from the system (i.e. LLMS / LOS) only.
- y) Further, I hereby provide the following information.





An ISO 9001: 2015 Certified Company

Sr. No.	Particulars	Valuer comment
1	Background information of the asset being valued;	The Open Land is owned by Mr. Girish Manohar Singare vide Sale Deed; Reg. No. 2406/2013 dated 11.06.2013 from Shri Hitendrakumar Amrutlal Savala.
2	Purpose of valuation and appointing authority	As per the request from State Bank of India, Stressed Assets Management Branch 1 - Colaba to assess Fair Market Value of the property for banking purpose.
3	Identity of the Valuer and any other experts involved in the valuation;	Sharadkumar B. Chalikwar – Regd. Valuer Manoj B. Chalikwar – Regd. Valuer Govinda Sawrikar – Valuation Engineer Akhilesh Yadav – Technical Manager Bhavika Chavan – Technical Officer
4	Disclosure of Valuer interest or conflict, if any;	We have no interest, either direct or indirect, in the property valued. Further to state that we do not have relation or any connection with property owner / applicant directly or indirectly. Further to state that we are an independent Valuer and in no way related to property owner / applicant
5	Date of appointment, valuation date and date of report;	Date of Appointment – 04.07.2024 Valuation Date – 23.07.2024 Date of Report – 23.07.2024
6	Inspections and/or investigations undertaken;	Physical Inspection done on 04.07.2024
7	Nature and sources of the information used or relied upon;	 Market Survey at the time of site visit Ready Reckoner rates / Circle rates Online Price Indicators on real estate portals Enquiries with Real estate consultants Existing data of Valuation assignments carried out by us
8	Procedures adopted in carrying out the valuation and valuation standards followed;	Comparative Sales Method / Market Approach
9	Restrictions on use of the report, if any;	This valuation is for the use of the party to whom it is addressed and for no other purpose. No responsibility is accepted to any third party who may use or rely on the whole or any part of this valuation. The valuer has no pecuniary interest that would conflict with the proper valuation of the property.
10	Major factors that were taken into account during the valuation.	Current market conditions, demand and supply position, residential land size, location, sustained demand for residential land, all round development of residential application in the locality etc.
11	Major factors that were taken into account during the valuation.	Nil
12	Caveats, limitations, and disclaimers to the extent they explain or elucidate the limitations faced by valuer, which shall not be for the purpose of limiting his responsibility for the valuation report.	Attached





11. ASSUMPTIONS, DISCLAIMERS, LIMITATIONS & QUALIFICATIONS

Value Subject to Change

The subject appraisal exercise is based on prevailing market dynamics as on 23rd July 2024 and does not take into account any unforeseeable developments which could impact the same in the future.

Our Investigations

We are not engaged to carry out all possible investigations in relation to the subject property. Where in our report we identify certain limitations to our investigations, this is to enable the reliant party to instruct further investigations where considered appropriate or where we recommend as necessary prior to reliance. Vastukala Consultants India Pvt. Ltd. (VCIPL) is not liable for any loss occasioned by a decision not to conduct further investigations.

Assumptions

Assumptions are a necessary part of undertaking valuations. VCIPL adopts assumptions for the purpose of providing valuation advise because some matters are not capable of accurate calculations or fall outside the scope of our expertise, or out instructions. The reliant party accepts that the valuation contains certain specific assumptions and acknowledge and accept the risk of that if any of the assumptions adopted in the valuation are incorrect, then this may have an effect on the valuation.

Information Supplied by Others

The appraisal is based on the information provided by the client. The same has been assumed to be correct and has been used for appraisal exercise. Where it is stated in the report that another party has supplied information to VCIPL, this information is believed to be reliable but VCIPL can accept no responsibility if this should prove not to be so.

Future Matters

To the extent that the valuation includes any statement as to a future matter, that statement is provided as an estimate and/or opinion based on the information known to VCIPL at the date of this document. VCIPL does not warrant that such statements are accurate or correct.

Map and Plans

Any sketch, plan or map

this report is included to assist the reader while visualizing the property and assume no responsibility in connection with such matters.

Site Details

Based on inputs received from Client's representative and site visit conducted, we understand that the subject property is currently a contiguous and non-agricultural land parcel admeasuring 259.15 Sq. M. The property is



Valuers & Appraisers
Architects &
Architects &
Consultants
Lander's Engineer

owned by **Mr. Girish Manohar Singare.** At present, the property is under Owner's possession. Further, VCIPL has assumed that the subject property is free from any encroachment and is available as on the date of the appraisal.

Property Title

Based on our discussion with the Client, we understand that the property is in the name of **Mr. Girish Manohar Singare.** For the purpose of this appraisal exercise, we have assumed that the subject property has a clear title and is free from any encumbrances, disputes and claims. VCIPL has made no further enquiries with the relevant local authorities in this regard and does not certify the property as having a clear and marketable title. Further, no legal advice regarding the title and ownership of the subject property has been obtained for the purpose of this appraisal exercise. It has been assumed that the title deeds are clear and marketable.

Environmental Conditions

We have assumed that the subject property is not contaminated and is not adversely affected by any existing or proposed environmental law and any processes which are carried out on the property are regulated by environmental legislation and are properly licensed by the appropriate authorities.

Town Planning

The permissible land use, zoning, achievable FSI, area statement adopted for purpose of this valuation is based on the information provided by the Client's representative and the same has been adopted for this valuation purpose. VCIPL has assumed the same to be correct and permissible. VCIPL has not validated the same from any authority.

Area

Based on the documents, we understand that the subject property is contiguous and non-agricultural land parcel admeasuring 259.15 Sq. M.

Condition & Repair

In the absence of any information to the contrary, we have assumed that there are no abnormal ground conditions, nor archaeological remains present which might adversely affect the current or future occupation, development or value of the property. The property is free from rat, infestation, structural or latent defect. No currently known deleterious or hazardous materials or suspect techniques will be used in the construction of or subsequent alteration or additions to the property and comments made in the property details do not purport to express an opinion about, or advise upon, the condition of uninspected parts and should not be taken as making an implied representation or statement about such parts.

Valuation Methodology

For the purpose of this valuation exercise, the valuation methodology used is cost approach.

The cost approach is a Real Property Valuation method which considers the value of a property as the cost of the land plus the replacement cost of the building (construction costs) minus the physical and functional depreciation.



Valuers & Appraisers
Architects &
Architects &
Consultants
Consultants
Lender's Engineer

Lander's Engineer

This approach is most commonly used for real estate properties that are not easily sold like schools, hospitals, government buildings and above type of property.

Land cost can be estimated using the Sales Comparison Approach by studying recent sales of land close to the subject property, and these sales should be comparable in size and location with subject property.

There are different ways to estimate replacement costs, the most common being finding out the cost to build a square foot of comparable properties multiplied by the total square footage of the building. The cost approach is commonly used for Industrial purpose, Industrial Building and properties mentioned above.

Where reliance has been placed upon external sources of information in applying the valuation methodologies, unless otherwise specifically instructed by Client and/or stated in the valuation, VCIPL has not independently verified that information and VCIPL does not advise nor accept it as reliable. The person or entity to whom the report is addressed acknowledges and accepts the risk that if any of the unverified information in the valuation is incorrect, then this may have an effect on the valuation.

Not a Structural Survey

We state that this is a valuation report and not a structural survey.

Other

All measurements, areas and ages quoted in our report are approximate.

Legal

We have not made any allowances with respect to any existing or proposed local legislation relating to taxation on realization of the sale value of the subject property. VCIPL is not required to give testimony or to appear in court by reason of this appraisal report, with reference to the property in question, unless arrangement has been made thereof. Further, no legal advice on any aspects has been obtained for the purpose of this appraisal exercise.

Property specific assumptions

Based on inputs received from the client and site visit conducted, we understand that the subject property is currently vacant and under Owner's possession, contiguous and non-agricultural land parcel admeasuring 259.15 Sq. M.

12. ASSUMPTIONS, CAVEATS, LIMITATION AND DISCLAIMERS

- 1. We assume no responsibility for matters of legal nature affecting the property appraised or the title thereto, nor do we render our opinion as to the title, which is assumed to be good and marketable.
- 2. The property is valued as though under responsible ownership.
- 3. It is assumed that the property is free of liens and encumbrances.
- 4. It is assumed that there are no hidden or unapparent conditions of the subsoil or structure that would render it more or less valuable. No responsibility is assumed for such conditions or for engineering that might be required to discover such factors.
- 5. There is no direct/ indirect interest in the property valued.
- 6. The rates for valuation of the property are in accordance with the Govt. approved rates and prevailing market rates.





(Annexure - V)

13. MODEL CODE OF CONDUCT FOR VALUERS

Integrity and Fairness

- 7. A valuer shall, in the conduct of his/its business, follow high standards of integrity and fairness in all his/its dealings with his/its clients and other valuers.
- 8. A valuer shall maintain integrity by being honest, straightforward, and forthright in all professional relationships.
- 9. A valuer shall endeavour to ensure that he/it provides true and adequate information and shall not misrepresent any facts or situations.
- 10. A valuer shall refrain from being involved in any action that would bring disrepute to the profession.
- 11. A valuer shall keep public interest foremost while delivering his services.

Professional Competence and Due Care

- 12. A valuer shall render at all times high standards of service, exercise due diligence, ensure proper care and exercise independent professional judgment.
- 13. A valuer shall carry out professional services in accordance with the relevant technical and professional standards that may be specified from time to time.
- 14. A valuer shall continuously maintain professional knowledge and skill to provide competent professional service based on up-to-date developments in practice, prevailing regulations / guidelines and techniques.
- 15. In the preparation of a valuation report, the valuer shall not disclaim liability for his/its expertise or deny his/its duty of care, except to the extent that the assumptions are based on statements of fact provided by the company or its auditors or consultants or information available in public domain and not generated by the valuer.
- 16. A valuer shall not carry out any instruction of the client insofar as they are incompatible with the requirements of integrity, objectivity and independence.
- 17. A valuer shall clearly state to his client the services that he would be competent to provide and the services for which he would be relying on other valuers or professionals or for which the client can have a separate arrangement with other valuers.

Independence and Disclosure of Interest

- 18. A valuer shall act with objectivity in his/its professional dealings by ensuring that his/its decisions are made without the presence of any bias, conflict of interest, coercion, or undue influence of any party, whether directly connected to the valuation assignment or not.
- 19. A valuer shall not take up an assignment if he/it or any of his/its relatives or associates is not independent in terms of association to the company.



Vastukala Consultants (I) Pvt. Ltd.

An ISO 9001: 2015 Certified Company



- 20. A valuer shall maintain complete independence in his/its professional relationships and shall conduct the valuation independent of external influences.
- 21. A valuer shall wherever necessary disclose to the clients, possible sources of conflicts of duties and interests, while providing unbiased services.
- 22. A valuer shall not deal in securities of any subject company after any time when he/it first becomes aware of the possibility of his / its association with the valuation, and in accordance with the Securities and Exchange Board of India (Prohibition of Insider Trading)Regulations,2015 or till the time the valuation report becomes public, whichever is earlier.
- 23. A valuer shall not indulge in "mandate snatching" or offering "convenience valuations" in order to cater to a company or client's needs.
- 24. As an independent valuer, the valuer shall not charge success fee.
- 25. In any fairness opinion or independent expert opinion submitted by a valuer, if there has been a prior engagement in an unconnected transaction, the valuer shall declare the association with the company during the last five years.

Confidentiality

26. A valuer shall not use or divulge to other clients or any other party any confidential information about the subject company, which has come to his / its knowledge without proper and specific authority or unless there is a legal or professional right or duty to disclose.

Information Management

- 27. A valuer shall ensure that he/ it maintains written contemporaneous records for any decision taken, the reasons for taking the decision, and the information and evidence in support of such decision. This shall be maintained so as to sufficiently enable a reasonable person to take a view on the appropriateness of his /its decisions and actions.
- 28. A valuer shall appear, co-operate and be available for inspections and investigations carried out by the authority, any person authorised by the authority, the registered valuers organisation with which he/it is registered or any other statutory regulatory body.
- 29. A valuer shall provide all information and records as may be required by the authority, the Tribunal, Appellate Tribunal, the registered valuers organisation with which he/it is registered, or any other statutory regulatory body.
- 30. A valuer while respecting the confidentiality of information acquired during the course of performing professional services, shall maintain proper working papers for a period of three years or such longer period as required in its contract for a specific valuation, for production before a regulatory authority or for a peer review. In the event of a pending case before the Tribunal or Appellate Tribunal, the record shall be maintained till the disposal of the case.





Gifts and hospitality:

- 31. A valuer or his / its relative shall not accept gifts or hospitality which undermines or affects his independence as a valuer.
- 32. Explanation: For the purposes of this code the term 'relative' shall have the same meaning as defined in clause (77) of Section 2 of the Companies Act, 2020.
- 33. A valuer shall not offer gifts or hospitality or a financial or any other advantage to a public servant or any other person with a view to obtain or retain work for himself / itself, or to obtain or retain an advantage in the conduct of profession for himself / itself.

Remuneration and Costs.

- 34. A valuer shall provide services for remuneration which is charged in a transparent manner, is a reasonable reflection of the work necessarily and properly undertaken, and is not inconsistent with the applicable rules.
- 35. A valuer shall not accept any fees or charges other than those which are disclosed in a written contract with the person to whom he would be rendering service.

Occupation, employability and restrictions.

- 36. A valuer shall refrain from accepting too many assignments, if he/it is unlikely to be able to devote adequate time to each of his/ its assignments.
- 37. A valuer shall not conduct business which in the opinion of the authority or the registered valuer organisation discredits the profession.

Miscellaneous

- 38. A valuer shall refrain from undertaking to review the work of another valuer of the same client except under written orders from the bank or housing finance institutions and with knowledge of the concerned valuer.
- 39. A valuer shall follow this code as amended or revised from time to time.

For VASTUKALA CONSULTANTS (I) PVT. LTD.

Director

Auth. Sign.

Sharadkumar B. Chalikwar Govt. Reg. Valuer Chartered Engineer (India) Reg. No. (N) CCIT/1-14/52/2008-09

SBI Empanelment No.: SME/TCC/2017-18/942/178



