

Vastukala Consultants (I) Pvt. Ltd.

Valuation Report of the Immovable Property



Details of the property under consideration:

Name of Owner: Mr. Deepakkumar Mohanlal Jain

Industrial Open Plot bearing Plot No. 551, Sector KWC, Road No. 4, Steel Warehousing Complex, Village – Kalamboli, Navi Mumbai, Taluka - Panvel, District - Raigad, PIN - 410 218 State - Maharashtra, Country - India.

Longitude Latitude: 19°01'57.0"N 73°06'42.1"E

Intended User:

State Bank of India **SME Fort Branch**

Gresham House, Sir P. M. Road Branch, Fort, Mumbai - 400 001, State - Maharashtra, Country - India.



Our Pan India Presence at:

Nanded Mumbai

Aurangabad Pune

Thane

Ahmedabad Opelhi NCR Nashik

Rajkot

💡 Raipur Jaipur

Regd. Office

B1-001, U/B Floor, BOOMERANG, Chandivali Farm Road, Powai, Andheri East, Mumbai: 400072, (M.S), India

2247495919 247495919

🔀 mumbai@vastukala.co.in www.vastukala.co.in

INDEX

Pa	rticulars	Page No.
1.	VALUATION OPINION REPORT	3
2.	VALUATION REPORT (IN RESPECT OF INDUSTRIAL LAND)	4
3.	TOTAL ABSTRACT OF THE ENTIRE PROPERTY	8
	ACTUAL SITE PHOTOGRAPHS	
5.	ROUTE MAP OF THE PROPERTY	11
6.	READY RECKONER RATE	12
7.	DECLARATION-CUM-UNDERTAKING	16
8.	ASSUMPTIONS, DISCLAIMERS, LIMITATIONS & QUALIFICATIONS	19
9.	ASSUMPTIONS, CAVEATS, LIMITATION AND DISCLAIMERS	22
10.	MODEL CODE OF CONDUCT FOR VALUERS	23







Vastukala Consultants (I) Pvt. Ltd.

Page 3 of 25

Vastu/Mumbai/05/2024/008767/2306539 31/8-399-VBS

Date: 31.05.2024

1. VALUATION OPINION REPORT

This is to certify that the property Industrial Open Plot bearing Plot No. 551, Sector KWC, Road No. 4, Steel Warehousing Complex, Village - Kalamboli, Navi Mumbai, Taluka - Panvel, District - Raigad, PIN - 410 218 State - Maharashtra, Country - India belongs to Mr. Deepakkumar Mohanlal Jain.

Boundaries of the property.

Plot No. 550 North South Plot No. 552

East Road

West Godown No. 665

Considering various parameters recorded, existing economic scenario, and the information that is available with reference to the development of neighborhood and method selected for valuation, we are of the opinion that, the property premises can be assessed and Fair Market Value for this particular purpose at

Particulars	Fair Market Value In (₹)	Realizable Value In (₹)	Distress Sale Value In (₹)	
N.A. Land	1,59,75,000/-	1,43,77,500/-	1,27,80,000/-	

The valuation of the property is based on the documents produced by the concerned. Legal aspects have not been taken into consideration while preparing this valuation report.

Hence certified.

For VASTUKALA CONSULTANTS (I) PVT. LTD.

Auth. Sign. Director

Manoj Chalikwar Govt. Reg. Valuer

Chartered Engineer (India)

Reg. No. IBBI/RV/07/2018/10366 SBI Empanelment No.: SME/TCC/2021-22/86/3

Encl: Valuation report.





Our Pan India Presence at:

Nanded Mumbai

💡 Aurangabad 🛛 🦓 Pune

Thane Nashik

Rajkot 💡 Raipur

Ahmedabad Opelhi NCR

Jaipur

Read. Office

B1-001, U/B Floor, BOOMERANG, Chandivali Farm Road, Powai, Andheri East, Mumbai: 400072, (M.S), India

+91 2247495919



Vastukala Consultants (I) Pvt. Ltd.

B1-001, U/B Floor, **Boomerang**, Chandivali Farm Road, Powai, Andheri (East), Mumbai – 400 072

To,

The Branch Manager, State Bank of India **SME Fort Branch**

Gresham House, Sir P. M. Road Branch, Fort, Mumbai - 400 001,

State - Maharashtra, Country - India.

2. VALUATION REPORT (IN RESPECT OF INDUSTRIAL PLOT)

- 1	General				
1.	Purpose for which the valuation is made	:	As per the request from State Bank of India, SME Fort		
			Branch to assess Fair market value of the property for		
			banking purpose.		
2.	a) Date of inspection	1	30.05.2024		
	b) Date on which the valuation is made	:	31.05.2024		
3.	Copy of List of documents produced for perusal				
	1. Copy of Transfer of Lease date 20.10	202	1 b/w. Mr. Varkey Oommen (the Owner / Vendor) AND Mr.		
	Deepakkumar Mohanlal Jain (the Purcha	aser			
4.	Name of the owner(s) and his / their address (es) with Phone no. (details of share of each owner in case of joint ownership)		Mr. Deepakkumar Mohanlal Jain Address: Industrial Open Plot bearing Plot No. 551, Sector KWC, Road No. 4, Steel Warehousing Complex, Village – Kalamboli, Navi Mumbai, Taluka - Panvel, District - Raigad, PIN - 410 218, State - Maharashtra, Country - India. Contact Person: Mr. Deepakkumar M. Jain (Owner) Contact No: 9867871331		
5.	Brief description of the property (Including	:	Contact No. 900707 1331		
	Leasehold / freehold etc.) The property is located in a developing industrial area having basic infrastructure, well connected by road and train. The immovable property comprises of leasehold industrial land. It is located at about 4.2 km. travelling distance from Khandeshwar Railway Station. Land: As per Transfer of Lease, the plot of land area is 450.00 Sq. M., which is considered for valuation. Remarks: The structure in the property is used as Industrial purpose. As there are no approved building plans, building completion certificate / occupancy certificate have been provided for verification, hence construction area is not considered for valuation purpose. We have considered the land area as per Transfer of Lease for valuation purpose.				
6.	Location of property	uati	on purpose.		
0.		<u> </u>	Diot No. 551. Sector KWC		
	a) Plot No. / Survey No.		Plot No. 551, Sector KWC		



Since 1989





	b) Door No.		:	-					
	c) C.T.S. No. / Villag	e	:	Village - Kalamboli					
	d) Ward / Taluka		:	Taluka - Panvel					
	e) Mandal / District		:	District - Raigad					
7.	Postal address of the property			Industrial Open Ple	ot bearing Plot No	. 551, Sector KWC,			
				Road No. 4, Ste	Road No. 4, Steel Warehousing				
					-	vel, District - Raigad,			
				PIN - 410 218, State	•				
8.	8. City / Town		:	Navi Mumbai, Kalar	<u> </u>	unity maia			
0.	Residential area		:	No	IIDOII				
	Commercial area			No					
	Industrial area		7	Yes					
9.	Classification of the are	22		100					
J.	i) High / Middle / Poor	Ju	:	Middle Class	(TM				
	ii) Urban / Semi Urban	/ Rural	:	Urban Area					
10.	Coming under Corpor			Village – Kalamboli,	CIDCO				
	Panchayat / Municipali			·ago raiambon,	3.233				
	Whether covered unde			No		\			
11.	Govt. enactments (e.g.	, Urban Land Ceiling							
11.	Act) or notified un								
	scheduled area / canto	nment area							
12.	In Case it is Com	mercial Land, any		Yes					
	conversion to hous	se site plots is							
	contemplated					11			
13.	Boundaries of the prop		\						
13.	Particulars	North	À	South	East	West			
13.	Particulars	North		s per Site Inspection	1	73			
13.	Particulars		Pl	s per Site Inspection ot No. 552		West Godwon No. 665			
13.	Plot No. 551	North Plot No. 550	PI As	s per Site Inspection ot No. 552 per Documents	Road	Godwon No. 665			
	Plot No. 551 Plot No. 551	North	PI As	s per Site Inspection ot No. 552	1	73			
13.	Plot No. 551	North Plot No. 550	PI As	s per Site Inspection ot No. 552 per Documents oad No. 4	Road	Godwon No. 665 Plot No. 550			
	Plot No. 551 Plot No. 551	North Plot No. 550	PI As	s per Site Inspection ot No. 552 per Documents oad No. 4	Road Plot No. 552	Godwon No. 665 Plot No. 550			
	Plot No. 551 Plot No. 551 Dimensions of the site	North Plot No. 550	As Ro	s per Site Inspection ot No. 552 per Documents oad No. 4	Road Plot No. 552	Godwon No. 665 Plot No. 550			
	Plot No. 551 Plot No. 551 Dimensions of the site North	North Plot No. 550	As Ro	s per Site Inspection ot No. 552 per Documents oad No. 4	Road Plot No. 552	Godwon No. 665 Plot No. 550			
	Plot No. 551 Plot No. 551 Dimensions of the site North South	North Plot No. 550	As Ro	s per Site Inspection of No. 552 per Documents oad No. 4 A As per the Sal	Road Plot No. 552 e Deed	Godwon No. 665 Plot No. 550			
	Particulars Plot No. 551 Plot No. 551 Dimensions of the site North South East	North Plot No. 550	Ro	s per Site Inspection of No. 552 per Documents oad No. 4 A As per the Sal	Road Plot No. 552 e Deed	Godwon No. 665 Plot No. 550 B Actuals			
14.1	Particulars Plot No. 551 Plot No. 551 Dimensions of the site North South East West	North Plot No. 550 Plot No. 578	As Ro	s per Site Inspection of No. 552 per Documents oad No. 4 A As per the Sal	Road Plot No. 552 e Deed	Godwon No. 665 Plot No. 550 B Actuals			
	Particulars Plot No. 551 Plot No. 551 Dimensions of the site North South East West Latitude, Longitude	North Plot No. 550	Ro	s per Site Inspection of No. 552 per Documents oad No. 4 A As per the Sal	Road Plot No. 552 e Deed nder consideration i	Godwon No. 665 Plot No. 550 B Actuals			
14.1	Plot No. 551 Plot No. 551 Dimensions of the site North South East West Latitude, Longitude property	North Plot No. 550 Plot No. 578	As Ro	s per Site Inspection of No. 552 per Documents oad No. 4 A As per the Sal N. A. as the plot u	Road Plot No. 552 e Deed nder consideration i	Godwon No. 665 Plot No. 550 B Actuals			
14.1	Plot No. 551 Plot No. 551 Dimensions of the site North South East West Latitude, Longitude property Extent of the site	North Plot No. 550 Plot No. 578 & Co-ordinates of	Ro	s per Site Inspection of No. 552 per Documents oad No. 4 A As per the Sal N. A. as the plot u 19°01'57.0"N 73°06 Land area = 450.00	Road Plot No. 552 e Deed nder consideration i 3'42.1"E Sq. M.	Godwon No. 665 Plot No. 550 B Actuals			
14.1	Plot No. 551 Plot No. 551 Dimensions of the site North South East West Latitude, Longitude property Extent of the site Extent of the site cons	North Plot No. 550 Plot No. 578 & Co-ordinates of	As Ro	s per Site Inspection of No. 552 per Documents oad No. 4 A As per the Sal N. A. as the plot u	Road Plot No. 552 e Deed nder consideration i 3'42.1"E Sq. M.	Godwon No. 665 Plot No. 550 B Actuals			
14.1 14.2 14. 15.	Plot No. 551 Plot No. 551 Dimensions of the site North South East West Latitude, Longitude property Extent of the site Extent of the site cons (least of 14A& 14B)	North Plot No. 550 Plot No. 578 & Co-ordinates of sidered for Valuation	Ro	s per Site Inspection of No. 552 per Documents oad No. 4 A As per the Sal N. A. as the plot us 19°01'57.0"N 73°06 Land area = 450.00 (As per Transfer of	Road Plot No. 552 e Deed nder consideration i 3'42.1"E Sq. M.	Godwon No. 665 Plot No. 550 B Actuals			
14.1	Plot No. 551 Plot No. 551 Dimensions of the site North South East West Latitude, Longitude property Extent of the site Extent of the site cons (least of 14A& 14B) Whether occupied by t	North Plot No. 550 Plot No. 578 & Co-ordinates of sidered for Valuation he owner / tenant? If	Ro	s per Site Inspection of No. 552 per Documents oad No. 4 A As per the Sal N. A. as the plot u 19°01'57.0"N 73°06 Land area = 450.00	Road Plot No. 552 e Deed nder consideration i 3'42.1"E Sq. M.	Godwon No. 665 Plot No. 550 B Actuals			
14.1 14.2 14. 15.	Plot No. 551 Plot No. 551 Dimensions of the site North South East West Latitude, Longitude property Extent of the site Extent of the site cons (least of 14A& 14B) Whether occupied by to occupied by tenant sin	North Plot No. 550 Plot No. 578 & Co-ordinates of sidered for Valuation he owner / tenant? If	Ro	s per Site Inspection of No. 552 per Documents oad No. 4 A As per the Sal N. A. as the plot us 19°01'57.0"N 73°06 Land area = 450.00 (As per Transfer of	Road Plot No. 552 e Deed nder consideration i 3'42.1"E Sq. M.	Godwon No. 665 Plot No. 550 B Actuals			
14.1 14.2 14. 15.	Plot No. 551 Plot No. 551 Dimensions of the site North South East West Latitude, Longitude property Extent of the site Extent of the site cons (least of 14A& 14B) Whether occupied by to occupied by tenant sir received per month.	North Plot No. 550 Plot No. 578 & Co-ordinates of sidered for Valuation he owner / tenant? If nce how long? Rent	Ro	s per Site Inspection of No. 552 per Documents oad No. 4 A As per the Sal N. A. as the plot us 19°01'57.0"N 73°06 Land area = 450.00 (As per Transfer of	Road Plot No. 552 e Deed nder consideration i 3'42.1"E Sq. M.	Godwon No. 665 Plot No. 550 B Actuals			
14.1 14.2 14. 15.	Plot No. 551 Plot No. 551 Dimensions of the site North South East West Latitude, Longitude property Extent of the site Extent of the site cons (least of 14A& 14B) Whether occupied by to occupied by tenant sir received per month. CHARACTERSTICS C	North Plot No. 550 Plot No. 578 & Co-ordinates of sidered for Valuation he owner / tenant? If nce how long? Rent OF THE SITE	PI	s per Site Inspection of No. 552 per Documents oad No. 4 A As per the Sal N. A. as the plot us 19°01'57.0"N 73°06 Land area = 450.00 (As per Transfer of Owner Occupied	Road Plot No. 552 e Deed nder consideration i 3'42.1"E Sq. M.	Godwon No. 665 Plot No. 550 B Actuals			
14.1 14.2 14. 15.	Plot No. 551 Plot No. 551 Dimensions of the site North South East West Latitude, Longitude property Extent of the site Extent of the site cons (least of 14A& 14B) Whether occupied by to occupied by tenant sir received per month.	North Plot No. 550 Plot No. 578 & Co-ordinates of sidered for Valuation he owner / tenant? If nce how long? Rent of the site of the site of tenant? If nce how long? Rent of the site of tenant? If nce how long? Rent of the site of tenant? If nce how long? Rent of the site of tenant? If nce how long? Rent of the site of tenant? If nce how long? Rent of tenant? If nce how long? Rent of tenant?	Ro	s per Site Inspection of No. 552 per Documents oad No. 4 A As per the Sal N. A. as the plot us 19°01'57.0"N 73°06 Land area = 450.00 (As per Transfer of	Road Plot No. 552 e Deed nder consideration i 3'42.1"E Sq. M.	Godwon No. 665 Plot No. 550 B Actuals			



Since 1989





3.			
	Possibility of frequent flooding/ submerging	•	No
4.	Feasibility to the Civic amenities like School, Hospital, Bus Stop, Market etc.	:	All available near by
5.	Level of land with topographical conditions	:	Plain land
6.	Shape of land	:	Irregular in Shape
7.	Type of use to which it can be put		For industrial purpose
8.	Any usage restriction		For warehousing and Steel Warehousing Complex
9.	Is plot in town planning approved layout?	:	N.A.
10.	Corner plot or intermittent plot?	÷	Intermittent
11.	Road facilities	:	Yes
12.	Type of road available at present	÷	B.T. Road
13.	Width of road – is it below 12 meter or more than 20 ft.	:	15.00 Mtr. Wide Road
14.	Is it a Land – Locked land?	:	No
15.	Water potentiality	:	Connected to Municipal supply line
16.	Underground sewerage system	:	Connected to Septic Tank
17.	Is Power supply is available in the site	:	Yes
18.	Advantages of the site	:	Located in developed area
19.	Special remarks, if any like threat of acquisition of land for publics service purposes, road widening or applicability of CRZ provisions etc. (Distance from sea-cost / tidal level must be incorporated)	:	No
Dord	incorporated)	4	
	- A (Valuation of land)	$\overline{}$	Land area = 450 00 Ca. M
1	Size of plot		Land area = 450.00 Sq. M. (As per Transfer of Lease)
	North & South	À	
	East & West		- //
		ŀ	Land area = 450 00 Sq. M
2	Total extent of the plot		Land area = 450.00 Sq. M. (As per Transfer of Lease)
3	Total extent of the plot Prevailing market rate (Along with details / reference of at least two latest deals / transactions with respect to adjacent properties in the areas)		
	Prevailing market rate (Along with details / reference of at least two latest deals / transactions with respect to adjacent properties in the areas) Ready Reckoner rate from Government Portal	:	(As per Transfer of Lease) ₹ 33,500/- to 36,500/- per Sq. M.
3	Prevailing market rate (Along with details / reference of at least two latest deals / transactions with respect to adjacent properties in the areas) Ready Reckoner rate from Government Portal In case of variation of 20% or more in the valuation proposed by the valuer and the Guideline value provided in the State Govt. notification or Income Tax Gazette justification on variation has to be given.	:	(As per Transfer of Lease) ₹ 33,500/- to 36,500/- per Sq. M. Details of online listing are attached with the property
3	Prevailing market rate (Along with details / reference of at least two latest deals / transactions with respect to adjacent properties in the areas) Ready Reckoner rate from Government Portal In case of variation of 20% or more in the valuation proposed by the valuer and the Guideline value provided in the State Govt. notification or Income Tax Gazette justification on variation has to be given. Assessed / adopted rate of valuation of Land		(As per Transfer of Lease) ₹ 33,500/- to 36,500/- per Sq. M. Details of online listing are attached with the property ₹ 25,200/- per Sq. M. It is a foregone conclusion that market value is always more than RR prices. As the RR rates are fixed by respective state governments for computing stamp duty / regn. Fees. Thus, the rates differ from place to place and location. Amenities per se as evident from the fact that even RR rates decided
3 4 5 6	Prevailing market rate (Along with details / reference of at least two latest deals / transactions with respect to adjacent properties in the areas) Ready Reckoner rate from Government Portal In case of variation of 20% or more in the valuation proposed by the valuer and the Guideline value provided in the State Govt. notification or Income Tax Gazette justification on variation has to be given. Assessed / adopted rate of valuation of Land Estimated value of land		(As per Transfer of Lease) ₹ 33,500/- to 36,500/- per Sq. M. Details of online listing are attached with the property ₹ 25,200/- per Sq. M. It is a foregone conclusion that market value is always more than RR prices. As the RR rates are fixed by respective state governments for computing stamp duty / regn. Fees. Thus, the rates differ from place to place and location. Amenities per se as evident from the fact that even RR rates decided by Govt. differ.
3 4 5 6	Prevailing market rate (Along with details / reference of at least two latest deals / transactions with respect to adjacent properties in the areas) Ready Reckoner rate from Government Portal In case of variation of 20% or more in the valuation proposed by the valuer and the Guideline value provided in the State Govt. notification or Income Tax Gazette justification on variation has to be given. Assessed / adopted rate of valuation of Land	:	(As per Transfer of Lease) ₹ 33,500/- to 36,500/- per Sq. M. Details of online listing are attached with the property ₹ 25,200/- per Sq. M. It is a foregone conclusion that market value is always more than RR prices. As the RR rates are fixed by respective state governments for computing stamp duty / regn. Fees. Thus, the rates differ from place to place and location. Amenities per se as evident from the fact that even RR rates decided by Govt. differ. ₹ 35,500/- per Sq. M.





a)	Type of Building (Residential / Commercial / Industrial)	:	Not applicable being valuation of plot only
b)	Type of construction (Load bearing / RCC / Steel Framed)	:	Not applicable being valuation of plot only
c)	Year of construction	:	Not applicable being valuation of plot only
d)	Number of floors and height of each floor including basement, if any	:	Not applicable being valuation of plot only
e)	Plinth area floor-wise	:	Not applicable being valuation of plot only
f)	Condition of the building	:	Not applicable being valuation of plot only
i)	Exterior – Excellent, Good, Normal, Poor	:	Not applicable being valuation of plot only
ii)	Interior – Excellent, Good, Normal, Poor	:	Not applicable being valuation of plot only
g)	Date of issue and validity of layout of approved map	:	Not applicable being valuation of plot only
h)	Approved map / plan issuing authority	:	
i)	Whether genuineness or authenticity of approved map / plan is verified	:	
j)	Any other comments by our empaneled valuers on authentic of approved plan	:	No

Specifications of construction (floor-wise) in respect of

Sr. No.	Description		
1.	Foundation		Not applicable being valuation of plot only
2.	Basement	\	Not applicable being valuation of plot only
3.	Superstructure		Not applicable being valuation of plot only
4.	Joinery / Doors & Windows (Please furnish details about size of frames, shutters, glazing, fitting etc. and specify the species of timber	\	Not applicable being valuation of plot only
5.	RCC Works	:	Not applicable being valuation of plot only
6.	Plastering	:	Not applicable being valuation of plot only
7.	Flooring, Skirting, dado	:	Not applicable being valuation of plot only
8.	Special finish as marble, granite, wooden paneling, grills etc.	:	Not applicable being valuation of plot only
9.	Roofing including weatherproof course	:	Not applicable being valuation of plot only
10.	Drainage	:	Not applicable being valuation of plot only
2.	Compound Wall		
	Height	:	
	Length	:	Not applicable being valuation of plot only
	Type of construction	:	
3.	Electrical installation	:	
	Type of wiring	:	Not applicable being valuation of plot only
	Class of fittings (superior / ordinary / poor)	:	Not applicable being valuation of plot only
	Number of light points	:	Not applicable being valuation of plot only
	Fan points	:	Not applicable being valuation of plot only
	Spare plug points	:	Not applicable being valuation of plot only
	Any other item	:	-
4.	Plumbing installation		
	a) No. of water closets and their type	:	
	b) No. of wash basins	:	



Valuers & Appraisers
Architects & Francisco Constitution of the Co

c) No. of ur	inals	:	
d) No. of ba	thtubs		
e) Water m	eters, taps etc.	:	
f) Any othe	r fixtures	:	

Part -	- C (Extra Items)	:	Amount in ₹
1.	Portico	:	Not applicable being valuation of plot only
2.	Ornamental front door	:	
3.	Sit out / Verandah with steel grills	:	
4.	Overhead water tank	:	
5.	Extra steel / collapsible gates	:	
	Total		

Part -	- D (Amenities)	:	Amount in ₹
1.	Wardrobes	:	Not applicable being valuation of plot only
2.	Glazed tiles		
3.	Extra sinks and bathtub	1	
4.	Marble / ceramic tiles flooring	1	
5.	Interior decorations	1	
6.	Architectural elevation works		
7.	Paneling works		
8.	Aluminum works		
9.	Aluminum handrails		
10.	False ceiling		
	Total		

Part -	- E (Miscellaneous)		:				Amount in	₹	
1.	Separate toilet room		V	Not ap	plicable	being va	luation of	plot only	
2.	Separate lumber room		:					17/	
3.	Separate water tank / sump	~ \	.:,					4//	
4.	Trees, gardening		V		/				
	Total	V							

Pa	art -	- F (Services)	:	Amount in ₹
	1.	Water supply arrangements	:	Not applicable being valuation of plot only
	2.	Drainage arrangements	:	
	3.	Compound wall	:	
	4.	C.B. deposits, fittings etc.	:	
	5.	Pavement		
		Total		

Government Value

Particulars	Area in Sq. Ft.	Rate in ₹	Value in ₹
Land	450.00	25,200/-	1,13,40,000/-

3. TOTAL ABSTRACT OF THE ENTIRE PROPERTY

Part - A	Land	₹ 1,59,75,000/-
Part - B	Buildings	-
Part – C	Compound Wall	-
Part – D	Amenities	-



Since 1989





Part - E	Pavement	-
Part - F	Services	-
	Fair Market Value In (₹)	₹ 1,59,75,000/-
	Realizable Value In (₹)	₹ 1,43,77,500/-
	Distress Sale Value In (₹)	₹ 1,27,80,000/-
	Insurable Value In (₹)	N.A. as the property is open land
Remarks	The structure in the property is used as Industrial purpose. As there are no approved building plans,	
	building completion certificate / occupancy certificate have been provided for verification, hence	
	construction area is not considered for valuat	ion purpose. We have considered the land area as per
	Transfer of Lease for valuation purpose.	

Justification for price /rate

The Market Value of the property is based on facts of markets discovered by us during our enquiries, however the government rate value in this case is less than the market value arrived by us. We are of the opinion that the value arrive by us will prove to be correct if an Auction of the subject property is carried out. As far as Market Value in Index II is concerned, it is not possible to comment on same, may be government rates are fixed by sampling during same point of time in part and whereas, Market values change every month.

In most of the cases the actual deal amount or Transaction value is not reflected in Index II because of various Market practices. As Valuer, we always try to give a value which is correct reflection of actual transaction value irrespective of any factors in market.

METHOD OF VALUATION / APPROACH

Land cost can be estimated using the Sales Comparison Approach or Market Approach by studying recent sales of land close to the subject property, and these sales should be comparable in size and location with subject property.

This approach is most commonly used for real estate properties that are not easily sold like schools, hospitals, government buildings and above type of property.

As the property is an Industrial land, we have adopted Cost approach for the purpose of valuation. The Price for similar type of property in the nearby vicinity is in the range of ₹ 33,500/- to 36,500/- per Sq. M. As the plot under reference is Industrial Land, we have adopted ₹ 35,500/- per Sq. M. for the purpose of valuation. Considering the rate with attached report, current market conditions, demand and supply position, Land size, location, sustained demand for Industrial Plot, all round development of Commercial and industrial application in the locality etc.

The saleability of the property is: Normal Likely rental values in future in: N.A.

Any likely income it may generate: N.A





4. ACTUAL SITE PHOTOGRAPHS

















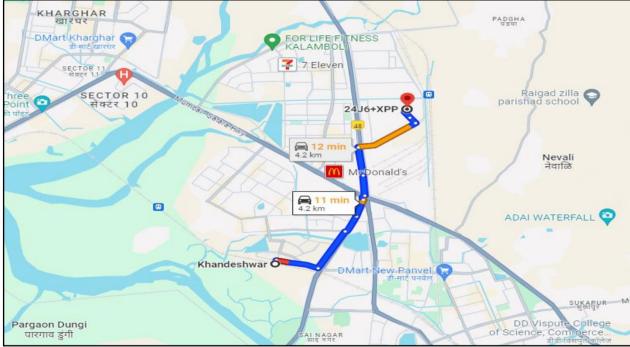
1989

An ISO 9001: 2015 Certified Company



5. ROUTE MAP OF THE PROPERTY





Longitude Latitude: 19°01'57.0"N 73°06'42.1"E

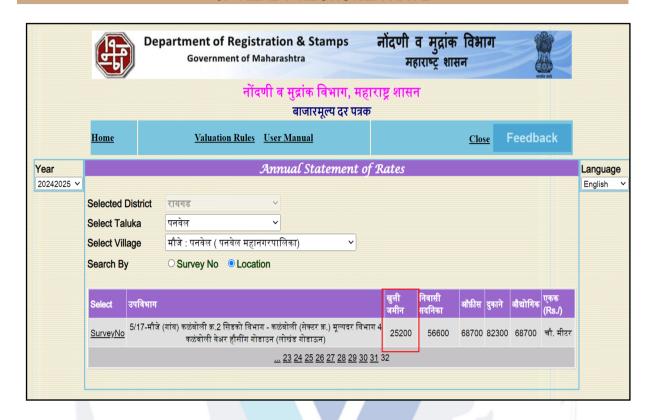
Note: The Blue line shows the route to site from nearest railway station (Khandeshwar – 4.2 KM.)



CONSULTANTO

Architects & Interior Designers |
Chartered Engineers |
Chartered Engineers

6. READY RECKONER RATE

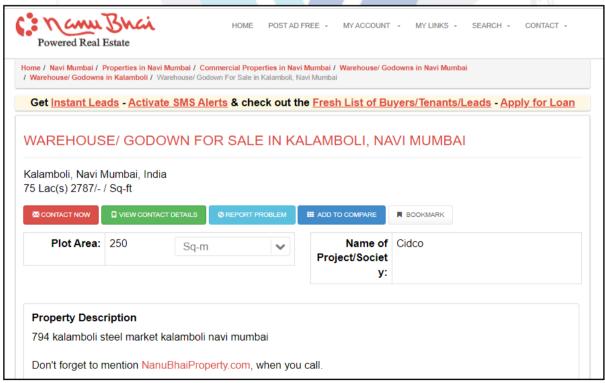






PRICE INDICATOR

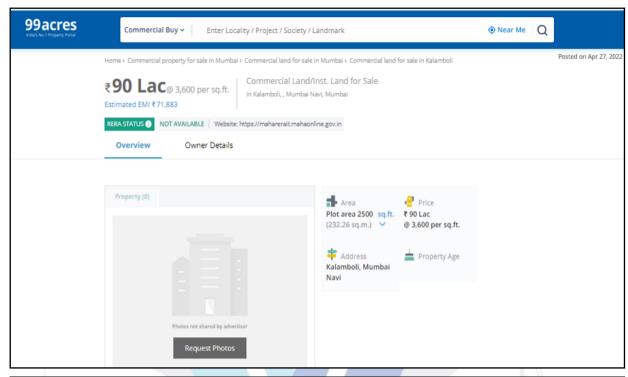


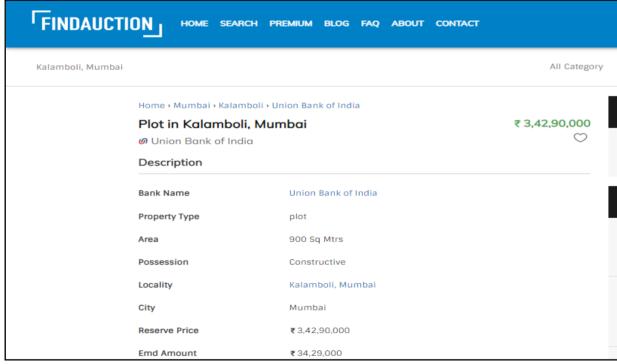






PRICE INDICATOR









As a result of my appraisal and analysis, it is my considered opinion that the present Market value of the above property in the prevailing condition with aforesaid specifications is as follows:

Particulars	Fair Market Value In (₹)	Realizable Value In (₹)	Distress Sale Value In (₹)
N.A. Land	1,59,75,000/-	1,43,77,500/-	1,27,80,000/-

Place: Mumbai
Date: 31.05.2024

For VASTUKALA CONSULTANTS (I) PVT. LTD.

Director	Auth. Sign.	
Manoj Chalikwar Govt. Reg. Valuer Chartered Engineer (India) Reg. No. IBBI/RV/07/2018/10	0 <mark>366 SBI</mark> Empanelment No.: SME/TC	·C/2021-22/86/3
The undersigned has inspected	the property detailed in the Valuation Re	eport dated
on W	e are satisfied that the fair and reasonab	ole market value of the property is
₹	_ (Rupees	
	only).	
Date	(Name	Signature & Designation of the Inspecting Official/s)

Enclosures		
	Declaration-cum-undertaking from the valuer (Annexure- IV)	Attached
	Model code of conduct for valuer - (Annexure - V)	Attached



Countersigned (BRANCH MANAGER)



(Annexure-IV)

7. DECLARATION-CUM-UNDERTAKING

- I, Manoj Chalikwar son of Shri. Baburao Chalikwar do hereby solemnly affirm and state that:
 - a) I am a citizen of India.
 - b) I will not undertake valuation of any assets in which I have a direct or indirect interest or become so interested at any time during a period of three years prior to my appointment as valuer or three years after the valuation of assets was conducted by me.
 - c) The information furnished in my valuation report dated 31.05.2024 is true and correct to the best of my knowledge and belief and I have made an impartial and true valuation of the property.
 - d) I/ my authorized representative has personally inspected the property on 30.05.2024. The work is not sub - contracted to any other valuer and carried out by myself.
 - e) Valuation report is submitted in the format as prescribed by the bank.
 - f) I have not been depanelled / delisted by any other bank and in case any such depanelment by other banks during my empanelment with you, I will inform you within 3 days of such depanelment.
 - g) I have not been removed / dismissed from service / employment earlier.
 - h) I have not been convicted of any offence and sentenced to a term of imprisonment
 - i) I have not been found guilty of misconduct in my professional capacity.
 - j) I have not been declared to be unsound mind
 - I am not an undischarged bankrupt, or has not applied to be adjudicated as a bankrupt;
 - I) I am not an undischarged insolvent.
 - m) I have not been levied a penalty under section 271J of Income-tax Act, 1961 (43 of 1961) and time limit for filing appeal before Commissioner of Income-tax (Appeals) or Income-tax Appellate Tribunal, as the case may be has expired, or such penalty has been confirmed by Income-tax Appellate Tribunal, and five years have not elapsed after levy of such penalty



Valuers & Appraisers
Architects & Appraisers
Architects & Commissions
Commissions
Lander's Engineer

MY2010 PVU

- n) I have not been convicted of an offence connected with any proceeding under the Income Tax Act 1961. Wealth Tax Act 1957 or Gift Tax Act 1958 and
- o) My PAN Card number as applicable is AERPC9086P
- p) I undertake to keep you informed of any events or happenings which would make me ineligible for empanelment as a valuer
- q) I have not concealed or suppressed any material information, facts and records and I have made a complete and full disclosure
- r) I have read the Handbook on Policy, Standards and procedure for Real Estate Valuation, 2011 of the IBA and this report is in conformity to the "Standards" enshrined for valuation in the Part B of the above handbook to the best of my ability.
- s) I have read the International Valuation Standards (IVS) and the report submitted to the Bank for the respective asset class is in conformity to the "Standards" as enshrined for valuation in the IVS in "General Standards" and "Asset Standards" as applicable. The valuation report is submitted in the prescribed format of the bank.
- t) I abide by the Model Code of Conduct for empanelment of valuer in the Bank. (Annexure V A signed copy of same to be taken and kept along with this declaration)
- u) I am valuer registered with Insolvency & Bankruptcy Board of India (IBBI)
- v) My CIBIL Score and credit worthiness is as per Bank's guidelines.
- w) I am the Director of the company, who is competent to sign this valuation report.
- x) I will undertake the valuation work on receipt of Letter of Engagement generated from the system (i.e. LLMS / LOS) only.
- y) Further, I hereby provide the following information.





An ISO 9001: 2015 Certified Company

Sr. No.	Particulars	Valuer comment
1	Background information of the asset being valued;	The property is being purchased by Mr.Deepakkumar Mohanlal Jain From Mr.Varkey Oommen as per vide Transfer of Lease Dated.20.10.2021.
2	Purpose of valuation and appointing authority	As per the request from State Bank of India, SME Fort Branch to assess Fair Market Value of the property for banking purpose.
3	Identity of the Valuer and any other experts involved in the valuation;	Sharadkumar B. Chalikwar – Regd. Valuer Manoj Chalikwar – Regd. Valuer Rajesh Ghardi - Valuation Engineer Binumon Moozhickal – Technical Manager Vinita Surve – Technical Officer
4	Disclosure of Valuer interest or conflict, if any;	We have no interest, either direct or indirect, in the property valued. Further to state that we do not have relation or any connection with property owner / applicant directly or indirectly. Further to state that we are an independent Valuer and in no way related to property owner / applicant
5	Date of appointment, valuation date and date of report;	Date of Appointment – 30.05.2024 Valuation Date – 31.05.2024 Date of Report – 31.05.2024
6	Inspections and/or investigations undertaken;	Physical Inspection done on 30.05.2024
7	Nature and sources of the information used or relied upon;	 Market Survey at the time of site visit Ready Reckoner rates / Circle rates Enquiries with Real estate consultants Existing data of Valuation assignments carried out by us
8	Procedures adopted in carrying out the valuation and valuation standards followed;	Comparative Sales Method (for Land component)
9	Restrictions on use of the report, if any;	This valuation is for the use of the party to whom it is addressed and for no other purpose. No responsibility is accepted to any third party who may use or rely on the whole or any part of this valuation. The valuer has no pecuniary interest that would conflict with the proper valuation of the property.
10	Major factors that were taken into account during the valuation.	Current market conditions, demand and supply position, industrial land size, location, sustained demand for industrial land, all round development of industrial application in the locality etc.
11	Major factors that were taken into account during the valuation.	Nil
12	Caveats, limitations, and disclaimers to the extent they explain or elucidate the limitations faced by valuer, which shall not be for the purpose of limiting his responsibility for the valuation report.	Attached





8. ASSUMPTIONS, DISCLAIMERS, LIMITATIONS & QUALIFICATIONS

Value Subject to Change

The subject appraisal exercise is based on prevailing market dynamics as on 31st May 2024 and does not take into account any unforeseeable developments which could impact the same in the future.

Our Investigations

We are not engaged to carry out all possible investigations in relation to the subject property. Where in our report we identify certain limitations to our investigations, this is to enable the reliant party to instruct further investigations where considered appropriate or where we recommend as necessary prior to reliance. Vastukala Consultants India Pvt. Ltd. (VCIPL) is not liable for any loss occasioned by a decision not to conduct further investigations.

Assumptions

Assumptions are a necessary part of undertaking valuations. VCIPL adopts assumptions for the purpose of providing valuation advise because some matters are not capable of accurate calculations or fall outside the scope of our expertise, or out instructions. The reliant party accepts that the valuation contains certain specific assumptions and acknowledge and accept the risk of that if any of the assumptions adopted in the valuation are incorrect, then this may have an effect on the valuation.

Information Supplied by Others

The appraisal is based on the information provided by the client. The same has been assumed to be correct and has been used for appraisal exercise. Where it is stated in the report that another party has supplied information to VCIPL, this information is believed to be reliable but VCIPL can accept no responsibility if this should prove not to be so.

Future Matters

To the extent that the valuation includes any statement as to a future matter, that statement is provided as an estimate and/or opinion based on the information known to VCIPL at the date of this document. VCIPL does not warrant that such statements are accurate or correct.

Map and Plans

Any sketch, plan or map

this report is included to assist the reader while visualizing the property and assume no responsibility in connection with such matters.

Site Details

Based on inputs received from Client's representative and site visit conducted, we understand that the subject property is currently a contiguous and non-agricultural land parcel admeasuring **450.00 Sq. M.** The



Valuers & Appraisers

Architects de Service Consultation

Conference Consultation

Lender's Engineer

MH2010 PT (19)

Page 20 of 25

property is owned by **Mr. Deepakkumar Mohanlal Jain**. At present, the property is Owner Occupied. Further, VCIPL has assumed that the subject property is free from any encroachment and is available as on the date of the appraisal.

Property Title

Based on our discussion with the Client, we understand that the property is in the name of **Mr. Deepakkumar Mohanlal Jain.** For the purpose of this appraisal exercise, we have assumed that the subject property has a clear title and is free from any encumbrances, disputes and claims. VCIPL has made no further enquiries with the relevant local authorities in this regard and does not certify the property as having a clear and marketable title. Further, no legal advice regarding the title and ownership of the subject property has been obtained for the purpose of this appraisal exercise. It has been assumed that the title deeds are clear and marketable.

Environmental Conditions

We have assumed that the subject property is not contaminated and is not adversely affected by any existing or proposed environmental law and any processes which are carried out on the property are regulated by environmental legislation and are properly licensed by the appropriate authorities.

Town Planning

The permissible land use, zoning, achievable FSI, area statement adopted for purpose of this valuation is based on the information provided by the Client's representative and the same has been adopted for this valuation purpose. VCIPL has assumed the same to be correct and permissible. VCIPL has not validated the same from any authority.

Area

Based on the documents, we understand that the subject property is contiguous and non-agricultural land parcel admeasuring **450.00 Sq. M.**

Condition & Repair

In the absence of any information to the contrary, we have assumed that there are no abnormal ground conditions, nor archaeological remains present which might adversely affect the current or future occupation, development or value of the property. The property is free from rat, infestation, structural or latent defect. No currently known deleterious or hazardous materials or suspect techniques will be used in the construction of or subsequent alteration or additions to the property and comments made in the property details do not purport to express an opinion about, or advise upon, the condition of uninspected parts and should not be taken as making an implied representation or statement about such parts.





An ISO 9001: 2015 Certified Company

Valuation Methodology

For the purpose of this valuation exercise, the valuation methodology used is cost approach.

The cost approach is a Real Property Valuation method which considers the value of a property as the cost of the land plus the replacement cost of the building (construction costs) minus the physical and functional depreciation.

This approach is most commonly used for real estate properties that are not easily sold like schools, hospitals, government buildings and above type of property.

Land cost can be estimated using the Sales Comparison Approach by studying recent sales of land close to the subject property, and these sales should be comparable in size and location with subject property.

There are different ways to estimate replacement costs, the most common being finding out the cost to build a square foot of comparable properties multiplied by the total square footage of the building. The cost approach is commonly used for Industrial purpose, Industrial Building and properties mentioned above.

Where reliance has been placed upon external sources of information in applying the valuation methodologies, unless otherwise specifically instructed by Client and/or stated in the valuation, VCIPL has not independently verified that information and VCIPL does not advise nor accept it as reliable. The person or entity to whom the report is addressed acknowledges and accepts the risk that if any of the unverified information in the valuation is incorrect, then this may have an effect on the valuation.

Not a Structural Survey

We state that this is a valuation report and not a structural survey.

Other

All measurements, areas and ages quoted in our report are approximate.

Legal

We have not made any allowances with respect to any existing or proposed local legislation relating to taxation on realization of the sale value of the subject property. VCIPL is not required to give testimony or to appear in court by reason of this appraisal report, with reference to the property in question, unless arrangement has been made thereof. Further, no legal advice on any aspects has been obtained for the purpose of this appraisal exercise.

Property specific assumptions

Based on inputs received from the client and site visit conducted, we understand that the subject property is currently vacant and Bank Possession, contiguous and non-agricultural land parcel admeasuring **450.00 Sq. M**.





9. ASSUMPTIONS, CAVEATS, LIMITATION AND DISCLAIMERS

- 1. We assume no responsibility for matters of legal nature affecting the property appraised or the title thereto, nor do we render our opinion as to the title, which is assumed to be good and marketable.
- 2. The property is valued as though under responsible ownership.
- 3. It is assumed that the property is free of liens and encumbrances.
- 4. It is assumed that there are no hidden or unapparent conditions of the subsoil or structure that would render it more or less valuable. No responsibility is assumed for such conditions or for engineering that might be required to discover such factors.
- 5. There is no direct/ indirect interest in the property valued.
- 6. The rates for valuation of the property are in accordance with the Govt. approved rates and prevailing market rates.





10. MODEL CODE OF CONDUCT FOR VALUERS

Integrity and Fairness

- 7. A valuer shall, in the conduct of his/its business, follow high standards of integrity and fairness in all his/its dealings with his/its clients and other valuers.
- 8. A valuer shall maintain integrity by being honest, straightforward, and forthright in all professional relationships.
- 9. A valuer shall endeavour to ensure that he/it provides true and adequate information and shall not misrepresent any facts or situations.
- 10. A valuer shall refrain from being involved in any action that would bring disrepute to the profession.
- 11. A valuer shall keep public interest foremost while delivering his services.

Professional Competence and Due Care

- 12. A valuer shall render at all times high standards of service, exercise due diligence, ensure proper care and exercise independent professional judgment.
- 13. A valuer shall carry out professional services in accordance with the relevant technical and professional standards that may be specified from time to time.
- 14. A valuer shall continuously maintain professional knowledge and skill to provide competent professional service based on up-to-date developments in practice, prevailing regulations / guidelines and techniques.
- 15. In the preparation of a valuation report, the valuer shall not disclaim liability for his/its expertise or deny his/its duty of care, except to the extent that the assumptions are based on statements of fact provided by the company or its auditors or consultants or information available in public domain and not generated by the valuer.
- 16. A valuer shall not carry out any instruction of the client insofar as they are incompatible with the requirements of integrity, objectivity and independence.
- 17. A valuer shall clearly state to his client the services that he would be competent to provide and the services for which he would be relying on other valuers or professionals or for which the client can have a separate arrangement with other valuers.

Independence and Disclosure of Interest

- 18. A valuer shall act with objectivity in his/its professional dealings by ensuring that his/its decisions are made without the presence of any bias, conflict of interest, coercion, or undue influence of any party, whether directly connected to the valuation assignment or not.
- 19. A valuer shall not take up an assignment if he/it or any of his/its relatives or associates is not independent in terms of association to the company.



Vastukala Consultants (I) Pvt. An ISO 9001: 2015 Certified Company

- 20. A valuer shall maintain complete independence in his/its professional relationships and shall conduct the valuation independent of external influences.
- 21. A valuer shall wherever necessary disclose to the clients, possible sources of conflicts of duties and interests, while providing unbiased services.
- 22. A valuer shall not deal in securities of any subject company after any time when he/it first becomes aware of the possibility of his / its association with the valuation, and in accordance with the Securities and Exchange Board of India (Prohibition of Insider Trading)Regulations,2015 or till the time the valuation report becomes public, whichever is earlier.
- 23. A valuer shall not indulge in "mandate snatching" or offering "convenience valuations" in order to cater to a company or client's needs.
- 24. As an independent valuer, the valuer shall not charge success fee.
- 25. In any fairness opinion or independent expert opinion submitted by a valuer, if there has been a prior engagement in an unconnected transaction, the valuer shall declare the association with the company during the last five years.

Confidentiality

26. A valuer shall not use or divulge to other clients or any other party any confidential information about the subject company, which has come to his / its knowledge without proper and specific authority or unless there is a legal or professional right or duty to disclose.

Information Management

- 27. A valuer shall ensure that he/ it maintains written contemporaneous records for any decision taken, the reasons for taking the decision, and the information and evidence in support of such decision. This shall be maintained so as to sufficiently enable a reasonable person to take a view on the appropriateness of his /its decisions and actions.
- 28. A valuer shall appear, co-operate and be available for inspections and investigations carried out by the authority, any person authorised by the authority, the registered valuers organisation with which he/it is registered or any other statutory regulatory body.
- 29. A valuer shall provide all information and records as may be required by the authority, the Tribunal, Appellate Tribunal, the registered valuers organisation with which he/it is registered, or any other statutory regulatory body.
- 30. A valuer while respecting the confidentiality of information acquired during the course of performing professional services, shall maintain proper working papers for a period of three years or such longer period as required in its contract for a specific valuation, for production before a regulatory authority or for a peer review. In the event of a pending case before the Tribunal or Appellate Tribunal, the record shall be maintained till the disposal of the case.





Gifts and hospitality:

- 31. A valuer or his / its relative shall not accept gifts or hospitality which undermines or affects his independence as a valuer.
- 32. Explanation: For the purposes of this code the term 'relative' shall have the same meaning as defined in clause (77) of Section 2 of the Companies Act, 2020.
- 33. A valuer shall not offer gifts or hospitality or a financial or any other advantage to a public servant or any other person with a view to obtain or retain work for himself / itself, or to obtain or retain an advantage in the conduct of profession for himself / itself.

Remuneration and Costs.

- 34. A valuer shall provide services for remuneration which is charged in a transparent manner, is a reasonable reflection of the work necessarily and properly undertaken, and is not inconsistent with the applicable rules.
- 35. A valuer shall not accept any fees or charges other than those which are disclosed in a written contract with the person to whom he would be rendering service.

Occupation, employability and restrictions.

- 36. A valuer shall refrain from accepting too many assignments, if he/it is unlikely to be able to devote adequate time to each of his/ its assignments.
- 37. A valuer shall not conduct business which in the opinion of the authority or the registered valuer organisation discredits the profession.

Miscellaneous

- 38. A valuer shall refrain from undertaking to review the work of another valuer of the same client except under written orders from the bank or housing finance institutions and with knowledge of the concerned valuer.
- 39. A valuer shall follow this code as amended or revised from time to time.

For VASTUKALA CONSULTANTS (I) PVT. LTD.

Director

Auth. Sign.

Manoj Chalikwar

Govt. Reg. Valuer

Chartered Engineer (India)

Reg. No. IBBI/RV/07/2018/10366 SBI Empanelment No.: SME/TCC/2021-22/86/3



Valuers & Appraisers

Architects de Service Consultation

Conference Consultation

Lender's Engineer

MH2010 PT (19)