



Valuation Report of the Immovable Property



Details of the property under consideration:

Name of Owner: Mr. Anil Ramdas Dandge & Mrs. Sujata Anil Dandge

Residential Room No. B-1, Ground Floor, "Akurli Sukh-Sagar Co-op. Hsg. Soc. Ltd."
Plot No. BD-10, MHADA Layout, RSC - 1, Mun. 'R' Ward, Village - Akurli, Kandivali (East)
Mumbai - 400 101, State - Maharashtra, Country - India.

Latitude Longitude: 19°11'47.5"N 72°52'29.6"E

Think.Innovate.Create

Intended User:

Janseva Sahakari Bank

Kandivali East Thakur House

Tushar Bungalow, Ashok Chakravarti Road, Near Thakur House, Kandivali (East), Mumbai - 400 101 State – Maharashtra, Country – India.



Regd. Office: B1-001, U/B Floor, Boomerang, Chandivali Farm Road, Andheri (East), Mumbai - 400 072, (M.S.), INDIA

TeleFax: +91 22 28371325/24

mumbai@vastukala.org

CIN: U74120MH2010PTC207869 MSME Reg. No.: UDYAM-MH-18-0083617 An ISO 9001:2015 Certified Company





Valuation Report Prepared For Janaseva Sahakari Bank / Kandivali East Thakur House / Mr. Anil Ramdas Dandge (7652/2305551) Page 2 of 19

Vastu/Mumbai/03/2024/7652/2305551 16/09-299-JASH

Date: 16.03.2024

VALUATION OPINION REPORT

This is to certify that the property bearing Residential Room No. B-1, Ground Floor, "Akurli Sukh-Sagar Co-op. Hsg. Soc. Ltd.", Plot No. BD-10, RSC - 1, Mun. 'R' Ward, Village - Akurli, Kandivali (East), Mumbai - 400 101, State - Maharashtra, Country - India belongs to Mr. Anil Ramdas Dandge & Mrs. Sujata Anil Dandge.

Boundaries of the property.

North : MHADA Property

South : Road No. 1

East : MHADA Plot No. 10

West : Plot No. 9

Considering various parameters recorded, existing economic scenario, and the information that is available with reference to the development of neighborhood and method selected for valuation, we are of the opinion that, the property premises can be assessed and Fair Market Value for this particular purpose at ₹ 48,42,000.00 (Rupees Forty Eight Lakh Forty Two Thousand Only).

The valuation of the property is based on the documents produced by the concern. Legal aspects have not been taken into considerations while preparing this valuation report.

Hence certified

For VASTUKALA CONSULTANTS (I) PVT. LTD.

Valuer & Approises
Valuer & Approises
Architects & Interior Designers
Charter Engineers ()
TEV Consultants
Lender & Engineers ()
Architect & Engineers ()
TEV Consultants

Director Auth. Sign.

Manoj B. Chalikwar Registered Valuer Chartered Engineer (India) Reg. No. CAT-I-F-1763

JSB Emp. No. 36/LOAN H.O./2016-17/232

Encl: Valuation report.





Regd. Office: B1-001, U/B Floor, Boomerang, Chandivali Farm Road, Andheri (East), Mumbai - 400 072, (M.S.), INDIA

Vastukala Consultants (I) Pvt. Ltd.

B1-001, U/B Floor, **Boomerang**, Chandivali Farm Road, Powai, Andheri (East), Mumbai – 400 072.

VALUATION REPORT (IN RESPECT OF RESIDENTIAL ROOM)

-	General		
1.	Purpose for which the valuation is made	:	To assess Fair Market value of the property for Bank Loan Purpose.
2.	a) Date of inspection	:	14.03.2024
	b) Date on which the valuation is Made		16.03.2024
3.	 List of documents produced for perusal: Copy of Agreement for Sale dated 16.01.2024 between Mr. Shubhangi Balaram Dongre (Vendor) AND Mr. Anil Ramdas Dandge & Mrs. Sujata Anil Dondge (Purchasers) Copy of Legal Opinion – A/c. Mr. Dandge Anil Ramdas, issued by Bhalchandra M. Ganu, Advocate High Court. Copy of Letter dated 05.03.2024 in the name of Shri. Anil Ramdas Dandge & Mrs. Sujata anil Dandge issued by MHADA. Copy of No Objection Certificate No. 2024 / 51 dated 09.01.2024 regarding registration of property ir favour of Shri. Anil Ramdas Dandge & Mrs. Sujata anil Dandge issued by Akurli Sukhsagar Co-op Hsg. Soc. Ltd. 		
4.	Name of the owner(s) and his / their addre (es) with Phone no. (details of share of ea owner in case of joint ownership)		Mr. Anil Ramdas Dandge & Mrs. Sujata Anil Dandge Address: Residential Room No. B-1, Ground Floor, "Akurli Sukh-Sagar Co-op. Hsg. Soc. Ltd.", Plot No. BD-10, RSC - 1, Mun. 'R' Ward, Village - Akurli, Kandivali (East), Mumbai - 400 101, State - Maharashtra, Country - India. Contact Person: Mr. Anil Ramdas Dange (Owner) Contact No.: 9820950626 Joint Ownership Details of ownership share is not available
5.	Brief description of the property (Includi Leasehold / freehold etc.)	ng V	The property is a Residential Room No. B-1 on Ground Floor load bearing structure with AC sheet roof. The composition of residential room is Living Room + Kitchen + WC + Bath (i.e., 1RK + WC + bath). The property is at 3.2 km. traveling distance from nearest railway station Kandivali.
6.	Location of property	:	
	a) Plot No. / Survey No.	:	Plot No. BD-10
	b) Door No.	:	Residential Room No. B-1
	c) C.T.S. No. / Village	:	171 of Village - Akurli
	d) Ward / Taluka	:	'R' Ward of MCGM, Taluka - Borivali
	e) Mandal / District	:	District - Mumbai Suburban
	f) Date of issue and validity of layout approved map / plan g) Approved map / plan issuing authority		The property is developed by MHADA and issuing authority MHADA itself.
	g g Approved map / plan issuing admon	., .	



	of approved map/ plan is verified			
	i) Any other comments by our		N.A.	
	empanelled valuers on authentic of			
	approved plan			
7.	Postal address of the property	:	Residential Room No.	B-1, Ground Floor, "Akurli
				J. Soc. Ltd." , Plot No. BD-10,
				rd, Village - Akurli, Kandivali
				, State - Maharashtra, Country
			- India.	
8.	City / Town	:	Kandivali (East), Mumbai	Suburban
	Residential area	:	Yes	
	Commercial area	:	No	
	Industrial area	:	No	
9.	Classification of the area	/		
	i) High / Middle / Poor	/	Middle Class	
	ii) Urban / Semi Urban / Rural	/	Urban Area	
10.	Coming under Corporation limit / Village	:	Village - Akurli	
	Panchayat / Municipality		MHADA / Municipal Co	rporation of Greater Mumbai
	, ,		(MCGM)	•
11.	Whether covered under any State / Central		No	
	Govt. enactments (e.g., Urban Land Ceiling			
	Act) or notified under agency area/ scheduled			
	area / cantonment area			
12.	Boundaries of the property		As per site	As per documents
	North	:	MHADA Property	Details not available
	South	:	Road No. 1	Details not available
	East	:	MHADA Plot No. 10	Details not available
	West	!	Plot No. 9	Details not available
	1 1 1 1 1 1 1 1 1 1 1 1 1 1 1 1 1 1 1 1	:	I IOLINO. J	Details flot available
13	Dimensions of the site			
13		-		onsideration is an independent
13		/	N. A. as property under c	
13			N. A. as property under concern. A	onsideration is an independent
13			N. A. as property under concern.	onsideration is an independent
13	Dimensions of the site		N. A. as property under concern. A	onsideration is an independent
13	Dimensions of the site North South		N. A. as property under concern. A	onsideration is an independent
13	Dimensions of the site North	:	N. A. as property under concern. A	onsideration is an independent
13	North South East		N. A. as property under conscious A As per the Deed	onsideration is an independent B Actuals
	North South East West	· · · · · · · · · · · · · · · · · · ·	N. A. as property under control Room. A As per the Deed	onsideration is an independent B Actuals 245.00
	North South East West	· · · · · · · · · · · · · · · · · · ·	N. A. as property under conscious A As per the Deed	B Actuals 245.00 00 (Height 4 Feet)
	North South East West	· · · · · · · · · · · · · · · · · · ·	N. A. as property under control Room. A As per the Deed	B Actuals 245.00 00 (Height 4 Feet)
	North South East West	· · · · · · · · · · · · · · · · · · ·	N. A. as property under consorm. A As per the Deed	B Actuals 245.00 00 (Height 4 Feet) neasurement) = 269.00 (25.00 Sq. M.)
14.	North South East West Extent of the site	· · · · · · · · · · · · · · · · · · ·	N. A. as property under control Room. A As per the Deed	B Actuals
14.	North South East West Extent of the site Latitude, Longitude & Co-ordinates of Room	· · · · · · · · · · · · · · · · · · ·	N. A. as property under corrections. A As per the Deed	B Actuals
14.	North South East West Extent of the site Latitude, Longitude & Co-ordinates of Room Extent of the site considered for Valuation	· · · · · · · · · · · · · · · · · · ·	N. A. as property under control Room. A As per the Deed	B Actuals 245.00 00 (Height 4 Feet) neasurement) = 269.00 (25.00 Sq. M.) of for Sale) 'E = 269.00
14.1 15.	North South East West Extent of the site Latitude, Longitude & Co-ordinates of Room Extent of the site considered for Valuation (least of 13A& 13B)	:::::::::::::::::::::::::::::::::::::::	N. A. as property under control Room. A As per the Deed	B Actuals 245.00 00 (Height 4 Feet) neasurement) = 269.00 (25.00 Sq. M.) of for Sale) 'E = 269.00
14.	North South East West Extent of the site Latitude, Longitude & Co-ordinates of Room Extent of the site considered for Valuation (least of 13A& 13B) Whether occupied by the owner / tenant? If	· · · · · · · · · · · · · · · · · · ·	N. A. as property under control Room. A As per the Deed	B Actuals 245.00 00 (Height 4 Feet) neasurement) = 269.00 (25.00 Sq. M.) of for Sale) 'E = 269.00
14.1 15.	North South East West Extent of the site Latitude, Longitude & Co-ordinates of Room Extent of the site considered for Valuation (least of 13A& 13B) Whether occupied by the owner / tenant? If occupied by tenant since how long? Rent	:::::::::::::::::::::::::::::::::::::::	N. A. as property under control Room. A As per the Deed	B Actuals 245.00 00 (Height 4 Feet) neasurement) = 269.00 (25.00 Sq. M.) of for Sale) 'E = 269.00
14.1 15.	North South East West Extent of the site Latitude, Longitude & Co-ordinates of Room Extent of the site considered for Valuation (least of 13A& 13B) Whether occupied by the owner / tenant? If occupied by tenant since how long? Rent received per month.	:::::::::::::::::::::::::::::::::::::::	N. A. as property under control Room. A As per the Deed	B Actuals 245.00 00 (Height 4 Feet) neasurement) = 269.00 (25.00 Sq. M.) of for Sale) 'E = 269.00
14.1 15.	North South East West Extent of the site Latitude, Longitude & Co-ordinates of Room Extent of the site considered for Valuation (least of 13A& 13B) Whether occupied by the owner / tenant? If occupied by tenant since how long? Rent received per month. APARTMENT BUILDING	: : : : : : : : : : : : : : : : : : : :	N. A. as property under control Room. A As per the Deed	B Actuals 245.00 00 (Height 4 Feet) neasurement) = 269.00 (25.00 Sq. M.) of for Sale) 'E = 269.00
14.1 15.	North South East West Extent of the site Latitude, Longitude & Co-ordinates of Room Extent of the site considered for Valuation (least of 13A& 13B) Whether occupied by the owner / tenant? If occupied by tenant since how long? Rent received per month.	:::::::::::::::::::::::::::::::::::::::	N. A. as property under control Room. A As per the Deed	B Actuals 245.00 00 (Height 4 Feet) neasurement) = 269.00 (25.00 Sq. M.) of for Sale) 'E = 269.00



	C.T.S. No.	:	171
	Block No.	:	-
	Ward No.	:	'R' Ward of MCGM
	Village / Municipality / Corporation		Village – Akurli
	Service Print, Co. Persion		MHADA / Municipal Corporation of Greater Mumbai
			(MCGM)
	Door No., Street or Road (Pin Code)	:	Residential Room No. B-1, Ground Floor, "Akurli
			Sukh-Sagar Co-op. Hsg. Soc. Ltd.", Plot No. BD-10,
			RSC - 1, Mun. 'R' Ward, Village - Akurli, Kandivali
			(East), Mumbai - 400 101, State - Maharashtra, Country
			- India.
3.	Description of the locality Residential /	:	Residential
4	Commercial / Mixed		(4000 02 (Ap pay Casisty NOC)
4.	Year of Construction	/	1992-93 (As per Society NOC.)
5.	Number of Floors	/-	Ground floor structure only
	Type of Structure	/ <u>:</u>	Load bearing structure 29 Rooms on Ground Level
	Number of Dwelling units in the building Quality of Construction	:	Normal
	Appearance of the Building	:	Normal
	Maintenance of the Building		Normal
	Facilities Available		Normal
	Lift	:	No Lift
	Protected Water Supply	:	Municipal Water supply
	Underground Sewerage		Connected to Municipal Sewerage System
	Car parking - Open / Covered	:	Open Car Parking
	Is Compound wall existing?	:	Yes
	Is pavement laid around the building	:	Yes
Ш	ROOM		
1	The floor in which the Room is situated	-/	Ground Floor Structure
2	Door No. of the Room	:	Residential Room No. B-1
3	Specifications of the room	Ė	
	Roof	:	A.C. Sheet Roofing
	Flooring	:	Partly Spartex and Partly Mosaic tiles flooring
	Doors		Teak Wood door frame with shutter to main entrance
	Windows Think Inno	\/	Alluminum sliding window
	Fittings	Y	Open plumbing with C.P. fittings.
			Electrical wiring with Casing capping.
	Finishing	• •	Cement Plastering
4	House Tax	:	
	Assessment No.	:	Details not available
	Tax paid in the name of:	:	Details not available
	Tax amount:	:	Details not available
5	Electricity Service connection No.:	:	Details not available
	Meter Card is in the name of:	:	Details not available
6	How is the maintenance of the room?	:	Normal
7	Sale Deed executed in the name of	:	Mr. Anil Ramdas Dandge & Mrs. Sujata Anil Dandge
8	What is the undivided area of land as per	:	Details not available
	Sale Deed?		
9	What is the plinth area of the room?	:	Built-up Area in Sq. Ft. = 269.00





			(Area as per Agreement for Sale)
10	What is the floor space index (app.)	:	As per MHADA norms
11	What is the Carpet Area of the room?	:	Carpet Area in Sq. Ft. = 245.00
	'		Loft Area in Sq. Ft. = 93.00 (Height 4 Feet)
			(Area as per actual site measurement)
12	Is it Posh / I Class / Medium / Ordinary?	:	Medium
13	Is it being used for Residential or Commercial	:	Residential purpose
	purpose?		
14	Is it Owner-occupied or let out?	:	Owner Occupied
15	If rented, what is the monthly rent?	:	₹ 12,000.00 Expected rental income per month
IV	MARKETABILITY	:	
1	How is the marketability?	:	Good
2	What are the factors favouring for an extra	:	Located in developed area
	Potential Value?		
3	Any negative factors are observed which	/-	No
	affect the market value in general?		
٧	Rate	:	
1	After analyzing the comparable sale	:	₹ 17,500.00 to ₹ 19,500.00 per Sq. Ft. on Built-up Area
	instances, what is the composite rate for a		
	similar room with same specifications in the		
	adjoining locality? - (Along with details /		
	reference of at - least two latest deals /		
	transactions with respect to adjacent		
	properties in the areas)		
2	Assuming it is a new construction, what is the	:	₹ 18,000.00 per Sq. Ft. on Built-up Area
	adopted basic composite rate of the room		
	under valuation after comparing with the		
	specifications and other factors with the room		
	under comparison (give details).		
3	Break – up for the rate	:	7.0.700.00
	I. Building + Services	:	₹ 2,500,00 per Sq. Ft.
	II. Land + others	:	₹ 16,100.00 per Sq. Ft.
4	Guideline rate obtained from the Registrar's	:	₹ 1,54,860.00 per Sq. M.
	office		i.e. ₹ 14,387.00 per Sq. Ft.
	Guideline rate (after deprecation)	17	₹ 1,29,443.00 per Sq. M.
	111111.111110	٧	i.e. ₹ 12,026.00 per Sq. Ft.
5	Age of the building	:	31 years
6	Life of the building estimated	:	29 years Subject to proper, preventive periodic
			maintenance & structural repairs.
	Remark:		

Details of Valuation:

Sr. No.	Description	Qty.	Rate per unit (₹)	Estimated Value (₹)
1	Present value of the room	269.00 Sq. Ft.	18,000.00	48,42,000.00
2	Total Fair Market Value of the Property			48,42,000.00
3	Realizable value of the property			43,57,800.00
4	Distress value of the property	38,73,600.00		
5	Insurable value of the property (269.00 Sq. Ft. X 2,	6,72,500.00		
6	Guideline value of the property (269.00 Sq. Ft. X 12	32,34,994.00		





Justification for price / rate

The Market Value of the property is based on facts of markets discovered by us during our enquiries, however the government rate value in this case is less than the market value arrived by us. We are of the opinion that the value arrive by us will prove to be correct if an Auction of the subject property is carried out. As far as Market Value in Index II is concerned, it is not possible to comment on same, may be government rates are fixed by sampling during same point of time in part and whereas, Market values change every month. In most of the cases the actual deal amount or Transaction value is not reflected in Index II because of various Market practices. As Valuer, we always try to give a value which is correct reflection of actual transaction value irrespective of any factors in market.

Method of Valuation / Approach

The sales comparison approach uses the market data of sale prices to estimate the value of a real estate property. Property valuation in this method is done by comparing a property to other similar properties that have been recently sold. Comparable properties, also known as comparables, or comps, must share certain features with the property in question. Some of these include physical features such as square footage, number of rooms, condition, and age of the building; however, the most important factor is no doubt the location of the property. Adjustments are usually needed to account for differences as no two properties are exactly the same. To make proper adjustments when comparing properties, real estate appraisers must know the differences between the comparable properties and how to value these differences. The sales comparison approach is commonly used for Residential Room, where there are typically many comparables available to analyze. As the property is a Residential Room, we have adopted Sale Comparison Approach Method for the purpose of valuation. The Price for similar type of property in the nearby vicinity is in the range of ₹ 17,500.00 to ₹ 19,500.00 per Sq. Ft. on Built-up Area. Considering the rate with attached report, current market conditions, demand and supply position, Room size, location, upswing in real estate prices, sustained demand for Residential Room, all round development of Residential and Commercial application in the locality etc. We estimate ₹ 18,000.00 per Sq. Ft. on Built-up Area after depreciation for valuation.



Actual site Photographs















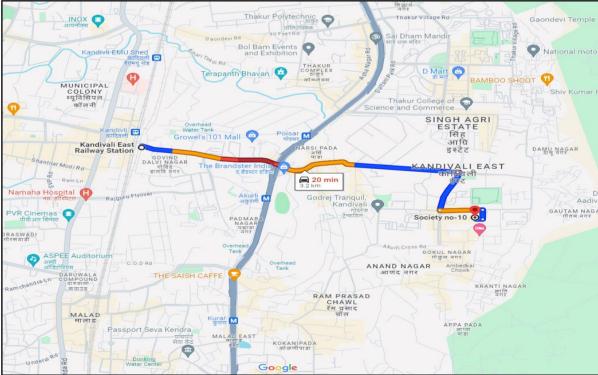




Route Map of the property

Site u/r





Latitude Longitude: 19°11'47.5"N 72°52'29.6"E

Note: The Blue line shows the route to site from nearest metro station (Kandivali – 3.2 km.)





Ready Reckoner Rate



Stamp Duty Ready Reckoner Market Value Rate for Flat	1,54,860.00			
No Reduced on Flat Located on Ground Floor	-			
Stamp Duty Ready Reckoner Market Value Rate (After Reduced) (A)	1,54,860.00	Sq. Mtr.	14,387.00	Sq. Ft.
Stamp Duty Ready Reckoner Market Value Rate for Land (B)	72,870.00			
The difference between land rate and building rate (A – B = C)	81,990.00			
Depreciation Percentage as per table (D) [100% - 31%]	69%			
(Age of the Building – 31 Years)				
Rate to be adopted after considering depreciation [B + (C x D)]	1,29,443.00	Sq. Mtr.	12,026.00	Sq. Ft.

Building not having lift

The following table gives the valuation of residential building / flat / commercial unit / office in such building on above floor where there is no lift. Depending upon the floor, ready reckoner rates will be reduced.

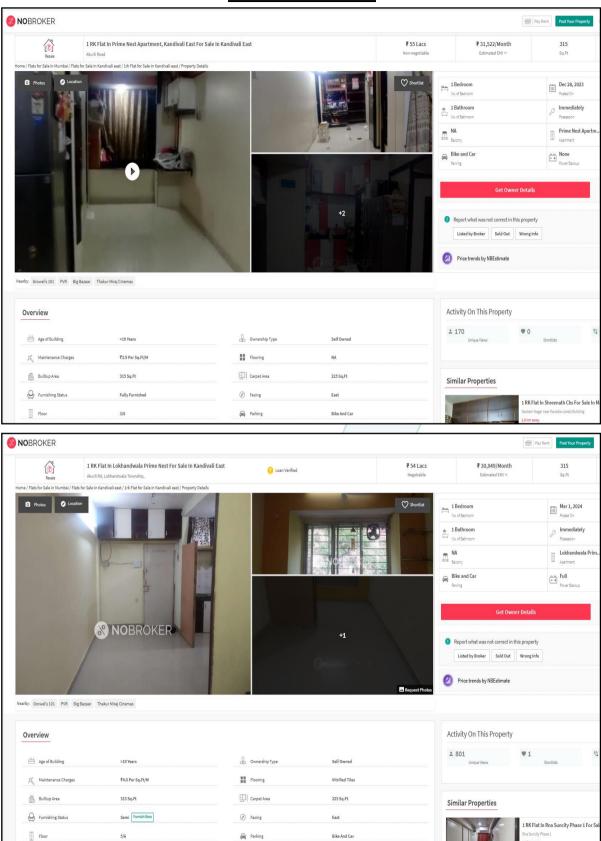
	Floor on which flat is Located	Rate to be adopted
a)	Ground Floor / Stilt / Floor	100%
b)	First Floor	95%
c)	Second Floor	90%
d)	Third Floor	85%
e)	Fourth Floor and above	.Innovate.Crewte

<u>Table – D: Depreciation Percentage Table</u>

Completed Age of Building in Years	Value in percent after depreciation			
	R.C.C. Structure / other Pukka Structure	Cessed Building, Half or Semi – Pukka Structure & Kaccha Structure.		
0 to 2 Years	100%	100%		
Above 2 & up to 5 Years	95%	95%		
Above 5 Years	After initial 5 year for every year 1% depreciation is to be considered. However maximum deduction available as per this shall be 70% of Market Value rate	After initial 5 year for every year 1.5% depreciation is to be considered. However maximum deduction available as per this shall be 85% of Market Value rate		

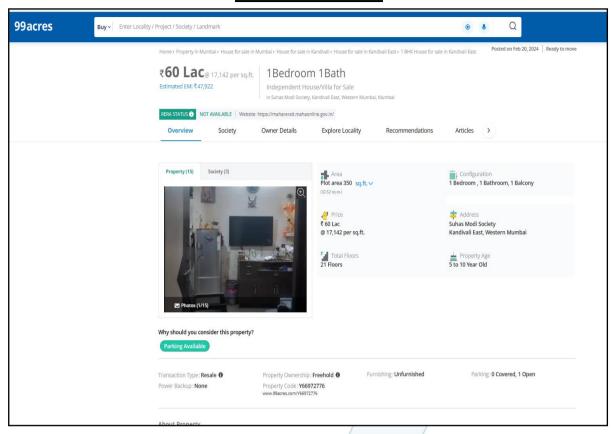


Price Indicators





Price Indicators



Think.Innovate.Create



Sales Instance

i/24, 3:27 PM	igr_298	50
980324 28-02-2024	सूची क्र.2	दुय्यम निबंधक : सह दु.नि. बोरीवली 1
Note:-Generated Through eSearch		दस्त क्रमांक : 2980/2024
Module,For original report please		नोदंणी :
ontact concern SRO office.		Regn:63m
	गावाचे नाव: आकुर्ली	
(1)विलेखाचा प्रकार	करारनामा	
(2)मोबदला	4950000	
(३) बाजारभाव(भाडेपटटयाच्या	4645800	
बाबतितपटटाकार आकारणी देतो की		
पटटेदार ते नमुद करावे)		
(4) भू-मापन,पोटहिस्सा व	1) पालिकेचे नाव:Mumbai Ma.na	.pa. इतर वर्णन् :सदनिका नं: रूम नं
घरक्रमांक(असल्यास)		र्वे नाव: आकुर्ली सहजीवन को ऑप हौ सो र्ल
	ब्लॉक नं: आकुली,कांदिवली पूर्व,मुं	बई-400 101, रोड : आर एस सी - 3((
	C.T.S. Number: 171/48/51;))	
(5) क्षेत्रफळ	30 चौ.मीटर	
(6)आकारणी किंवा जुडी देण्यात असेल तेव्हा.		
(७) दस्तऐवज करुन देणा-या/लिहून		ता:-प्लॉट नं: रूम नं सी-20, प्लॉट नं. सी डी-30 , माळा
ठेवणा-या पक्षकाराचे नाव किंवा दिवाणी		ॉप हौ सो ली, ब्लॉक नं: आकुर्ली, कांदिवली पुर्व, मुंबई
न्यायालयाचा हुकुमनामा किंवा आदेश	रोड नं: आर एस सी - 3 , महाराष्ट्र, MUME	BAI. पिन कोड:-400101 पॅन नं:-ANKPD1925C
असल्यास,प्रतिवादिचे नाव व पत्ता.		
(8) दस्तऐवज कुरुन घेणा-या पक्षकाराचे		ग्ता:-प्लॉट् नं:्रू रूम नं 388/सी, माळा नं: -, इमारतीचे
व किंवा दिवाणी न्यायालयाचा हुकुमनामा		इ, कुरार व्हिलेज, मालाड (पूर्व), मुंबई , रोड नं: -,
किंवा आदेश असल्यास,प्रतिवादिचे नाव व पत्ता	महाराष्ट्र, MUMBAI. पिन कोड:-400097	/ ЧП П:-AYXPP390/A
(9) दस्तऐवज करुन दिल्याचा दिनांक	24/02/2024	
(10)दस्त नोंदणी केल्याचा दिनांक	24/02/2024	
(11)अनुक्रमांक,खंड व पृष्ठ	2980/2024	
(12)बाजारभावाप्रमाणे मुद्रांक शुल्क	297000	
(13)बाजारभावाप्रमाणे नोंदणी शुल्क	30000	
(14)शेरा		
-: 00))	1	



Sales Instance

15/24, 12:58 PM	igr_21	561		
21561388 04-01-2024 Note:-Generated Through eSearch Module,For original report please contact concern SRO office.	सूची क्र.2	दुय्यम निबंधक : सह दु.नि. बोरीवली 5 दस्त क्रमांक : 21561/2023 नोदंणी : Regn:63m		
	गावाचे नाव: आकुर्ल	f		
(1)विलेखाचा प्रकार	करारनामा			
(2)मोबदला	4500000			
(3) बाजारभाव(भाडेपटटयाच्या बाबतितपटटाकार आकारणी देतो की पटटेदार ते नमुद करावे)	3871500			
(४) भू.मापन,पोटहिस्सा व घरक्रमांक(असल्यास) 1) पालिकेचे नाव:मुंबई मनपाइतर वर्णन :सदनिका नं: बी/11, इमारतीचे : आकुर्ली यश को ऑप हौ सो ली,प्लॉट नं बीडी-26, ब्लॉक नं: रोड नं आरप म्हाडा कॉलनी नं 2, रोड : आकुर्ली रोड कांदिवली पुर्व मुंबई 400101((C Number : 171/48/51 ;))				
(5) क्षेत्रफळ	25 चौ.मीटर			
(6)आकारणी किंवा जुडी देण्यात असेल तेव्हा.				
(७) दस्तऐवज करुन देणा-या/लिहून ठेवणा-या पक्षकाराचे नाव किंवा दिवाणी न्यायालयाचा हुकुमनामा किंवा आदेश असल्यास,प्रतिवादिचे नाव व पत्ता.	1): नाव:-हडमानाराम संग्रमरामजी चौधरी वय:-39 पत्ता:-प्लॉट नं: रूम नं 102, माळा नं: -, इमारतीचे नाव: अप्पा जाधव चाळ , ब्लॉक नं: आकुर्ली रोड हनुमान नगर , रोड नं: कांदिवली पुर्व मुंबई, , मुम्बई. पिन कोड:-400101 पॅन नं:-AIHPC3447Q			
(8)दस्तऐवज करुन घेणा-या पक्षकाराचे व किंवा दिवाणी न्यायालयाचा हुकुमनामा किंवा आदेश असल्यास,प्रतिवादिचे नाव व पत्ता	1): नाव:-कुंभार शंकर बसवराज वय:-30; पत्ता:-प्लॉट नं: रूम नं 06, माळा नं: -, इमारतीचे नाव: शिव शंकर चाळ, ब्लॉक नं: क्रांती नगर आकुर्ली रोड , रोड नं: क्रांदिवली पुर्व मुंबई, महाराष्ट्र, MUMBAI. पिन कोड:-400101 पॅन नं:-BAKPK0376C 2): नाव:-बसवराज नागप्पा कुंभार वय:-59; पत्ता:-प्लॉट नं: रूम नं 06, माळा नं: -, इमारतीचे नाव: शिव शंकर चाळ, ब्लॉक नं: क्रांती नगर आकुर्ली रोड , रोड नं: क्रांदिवली पुर्व मुंबई, महाराष्ट्र, मुम्बई. पिन कोड:-400101 पॅन नं:-AGKPK0015F			
(9) दस्तऐवज करुन दिल्याचा दिनांक	28/12/2023			
(10)दस्त नोंदणी केल्याचा दिनांक	28/12/2023			
(11)अनुक्रमांक,खंड व पृष्ठ	21561/2023			
(12)बाजारभावाप्रमाणे मुद्रांक शुल्क	270000			
(13)बाजारभावाप्रमाणे नोंदणी शुल्क	30000			
(14)शेरा				



As a result of my appraisal and analysis, it is my considered opinion that the Fair Market Value of the above property in the prevailing condition with aforesaid specifications is ₹ 48,42,000.00 (Rupees Forty Eight Lakh Forty Two Thousand Only).

Sr. No.	Particulars	Valuer comment
1.	Background information of the asset being valued;	The property was owned by Mr. Anil Ramdas Dandge & Mrs. Sujata Anil Dandge, as per Agreement for Sale, Registration No. 907/2024 dated 16.01.2024.
2.	Purpose of valuation and appointing authority	As per the request from Janseva Sahakari Bank, Kandivali East Thakur House Branch to assess Fair Market value of the property for Bank Loan Purpose
3.	Identity of the valuer and any other experts involved in the valuation;	Manoj B. Chalikwar – Regd. Valuer Deepak Jain - Valuation Engineer Shobha Kuperkar - Technical Manager Jayaraja Acharya - Technical Officer
4.	Disclosure of valuer interest or conflict, if any;	We have no interest, either direct or indirect, in the property valued. Further to state that we do not have relation or any connection with property owner / applicant directly or indirectly. Further to state that we are an independent Valuer and in no way related to property owner / applicant
5.	Date of appointment, valuation date and date of report;	Date of Appointment - 14.03.2024 Valuation Date - 16.03.2024 Date of Report - 16.03.2024
6.	Inspections and/or investigations undertaken;	Physical Inspection done on 14.03.2024
7.	Nature and sources of the information used or relied upon;	 Market Survey at the time of site visit Ready Reckoner rates / Circle rates Online search for Registered Transactions Online Price Indicators on real estate portals Enquiries with Real estate consultants Existing data of Valuation assignments carried out by us
8.	Procedures adopted in carrying out the valuation and valuation standards followed;	Sales Comparison Method
9.	Restrictions on use of the report, if any; Think.Inno	This valuation is for the use of the party to whom it is addressed and for no other purpose. No responsibility is accepted to any third party who may use or rely on the whole or any part of this valuation. The valuer has no pecuniary interest that would conflict with the proper valuation of the property.
10.	Major factors that were taken into account during the valuation;	current market conditions, demand and supply position, Residential Room size, location, upswing in real estate prices, sustained demand for Residential Room, all round development of commercial and residential application in the locality etc.
11.	Caveats, limitations and disclaimers to the extent they explain or elucidate the limitations faced by valuer, which shall not be for the purpose of limiting his responsibility for the valuation report.	Attached



Assumptions, Disclaimers, Limitations & Qualifications

Value Subject to Change

The subject appraisal exercise is based on prevailing market dynamics as on 16th March 2024 and does not take into account any unforeseeable developments which could impact the same in the future.

Our Investigations

We are not engaged to carry out all possible investigations in relation to the subject property. Where in our report we identify certain limitations to our investigations, this is to enable the reliant party to instruct further investigations where considered appropriate or where we recommend as necessary prior to reliance. Vastukala Consultants India Pvt. Ltd. (VCIPL) is not liable for any loss occasioned by a decision not to conduct further investigations

Assumptions

Assumptions are a necessary part of undertaking valuations. VCIPL adopts assumptions for the purpose of providing valuation advise because some matters are not capable of accurate calculations or fall outside the scope of our expertise, or out instructions. The reliant party accepts that the valuation contains certain specific assumptions and acknowledge and accept the risk of that if any of the assumptions adopted in the valuation are incorrect, then this may have an effect on the valuation.

Information Supplied by Others

The appraisal is based on the information provided by the client. The same has been assumed to be correct and has been used for appraisal exercise. Where it is stated in the report that another party has supplied information to VCIPL, this information is believed to be reliable but VCIPL can accept no responsibility if this should prove not to be so.

Future Matters

To the extent that the valuation includes any statement as to a future matter, that statement is provided as an estimate and/or opinion based on the information known to VCIPL at the date of this document. VCIPL does not warrant that such statements are accurate or correct.

Map and Plans

Any sketch, plan or map in this report is included to assist the reader while visualising the property and assume no responsibility in connection with such matters.

Site Details

Based on inputs received from Client and site visit conducted, we understand that the subject property is Residential Room, admeasuring **269.00 Sq. Ft. Built-up Area** in the name of **Mr. Anil Ramdas Dandge & Mrs. Sujata Anil Dandge**. Further, VCIPL has assumed that the subject property is free from any encroachment and is available as on the date of the appraisal.





Property Title

Based on our discussion with the Client, we understand that the subject property is owned by Mr. Anil Ramdas Dandge & Mrs. Sujata Anil Dandge. For the purpose of this appraisal exercise, we have assumed that the subject property has a clear title and is free from any encumbrances, disputes and claims. VCIPL has made no further enquiries with the relevant local authorities in this regard and does not certify the property as having a clear and marketable title. Further, no legal advice regarding the title and ownership of the subject property has been obtained for the purpose of this appraisal exercise. It has been assumed that the title deeds are clear and marketable.

Environmental Conditions

We have assumed that the subject property is not contaminated and is not adversely affected by any existing or proposed environmental law and any processes which are carried out on the property are regulated by environmental legislation and are properly licensed by the appropriate authorities.

Area

Based on the information provided by the Client, we understand that the Residential Room, admeasuring 269.00 Sq. Ft. Built-up Area.

Condition & Repair

In the absence of any information to the contrary, we have assumed that there are no abnormal ground conditions, nor archaeological remains present which might adversely affect the current or future occupation, development or value of the property. The property is free from rat, infestation, structural or latent defect. No currently known deleterious or hazardous materials or suspect techniques will be used in the construction of or subsequent alteration or additions to the property and comments made in the property details do not purport to express an opinion about, or advise upon, the condition of uninspected parts and should not be taken as making an implied representation or statement about such parts

Valuation Methodology

For the purpose of this valuation exercise, the valuation methodology used is Direct Comparison Approach / Method and proposed Current use / Existing use premise is considered for this assignment.

The Direct Comparison Approach involves a comparison of the property being valued to similar properties that have actually been sold in arms - length transactions or are offered for sale. This approach demonstrates what buyers have historically been willing to pay (and sellers willing to accept) for similar properties in an open and competitive market and is particularly useful in estimating the value of the room and properties that are typically traded on a unit basis.

In case of inadequate recent transaction activity in the subject micro-market, the appraiser would collate details of older transactions. Subsequently, the appraiser would analyse rental / capital value trends in the subject micro-market in order to calculate the percentage increase / decrease in values since the date of the identified transactions. This percentage would then be adopted to project the current value of the same.





Valuation Report Prepared For Janaseva Sahakari Bank / Kandivali East Thakur House / Mr. Anil Ramdas Dandge (7652/2305551) Page 18 of 19

Where reliance has been placed upon external sources of information in applying the valuation methodologies, unless otherwise specifically instructed by Client and/or stated in the valuation, VCIPL has not independently verified that information and VCIPL does not advise nor accept it as reliable. The person or entity to whom the report is addressed acknowledges and accepts the risk that if any of the unverified information in the valuation is incorrect, then this may have an effect on the valuation.

Not a Structural Survey

We state that this is a valuation report and not a structural survey

Other

All measurements, areas and ages quoted in our report are approximate

Legal

We have not made any allowances with respect to any existing or proposed local legislation relating to taxation on realization of the sale value of the subject property. VCIPL is not required to give testimony or to appear in court by reason of this appraisal report, with reference to the property in question, unless arrangement has been made thereof. Further, no legal advice on any aspects has been obtained for the purpose of this appraisal exercise

Property specific assumptions

Based on inputs received from the client and site visit conducted, we understand that the subject property is Residential Room, admeasuring **269.00 Sq. Ft. Built-up Area**.

ASSUMPTIONS, CAVEATS, LIMITATION AND DISCLAIMERS

lhink.Innovate.Create

- 1. We assume no responsibility for matters of legal nature affecting the property appraised or the title thereto, nor do we render our opinion as to the title, which is assumed to be good and marketable.
- 2. The property is valued as though under responsible ownership.
- 3. It is assumed that the property is free of liens and encumbrances.
- 4. It is assumed that there are no hidden or unapparent conditions of the subsoil or structure that would render it more or less valuable. No responsibility is assumed for such conditions or for engineering that might be required to discover such factors.
- 5. There is no direct/ indirect interest in the property valued.
- 6. The rates for valuation of the property are in accordance with the Govt. approved rates and prevailing market rates.





DEFINITION OF VALUE FOR THIS SPECIFIC PURPOSE

This exercise is to assess Fair Market Value of the property under reference as on 16th March 2024.

The term Fair Market Value is defined as

"The most probable price, as of a specified date, in cash, terms equivalent to cash, or in other precisely revealed terms for which the specified property rights would sell after reasonable exposure in a competitive market under all conditions requisite to a fair sale, with the buyer and seller each acting prudently knowledgeably and for self interest assuming that neither is under undue duress".

Fundamental assumptions and conditions presumed in this definition are:

- 1. Buyer and seller are motivated by self-interest.
- 2. Buyer and seller are well informed and are acting prudently.
- 3. The property is exposed for a reasonable time on the open market.
- 4. Payment is made in cash or equivalent or in specified financing terms.

DECLARATION OF PROFESSIONAL FEES CHARGED

We hereby declare that, our professional fees are not contingent upon the valuation findings. However, if the statute AND/OR clients demands that, the fees should be charged on the percentage of assessed value then, with the full knowledge of the AND/OR end user, it is being charged accordingly.

VALUATION OF THE PROPERTY PREMISES

Think.Innovate.Create

Considering various parameters recorded herein above, existing economic scenario, and the information that is available with reference to the development of neighborhood and method selected for valuation, we are of the opinion that, the property premises can be assessed and Fair Market value for this particular purpose at ₹ 46,90,822.00 (Rupees Forty Six Lakh Ninety Thousand Eight Hundred Twenty Two Only).

For VASTUKALA CONSULTANTS (I) PVT. LTD.

Director

Auth. Sign.

Manoj B. Chalikwar Registered Valuer Chartered Engineer (India) Reg. No. CAT-I-F-1763 JSB Emp. No. 36/LOAN H.O./2016-17/232



