An ISO 9001:2015 Certified Company





Valuation Report of the Immovable Property



Details of the property under consideration:

Name of Owner: Mr. Nilesh Shankar Nikam & Indumati Shankar Nikam

Residential Flat No.12, Third Floor, "Radha Tower", C.T.S No.1114+1115+1116+1117+1118 Beside Kanchan Collections, Viman Nagar, Main Road, Village - Ozar, Taluka - Nifhad, District - Nashik, PIN Code - 422 207, State - Maharashtra, Country - India.

> Latitude Longitude: 20°05'40.7"N 73°55'39.5"E K.Innovate.Create

Valuation Prepared for: Bank of Baroda

Regional Office

BSNL Building, Datta Mandir Road, Nashik Road, Nashik, PIN - 422 101, State - Maharashtra, Country - India.



Nashik: 4, 1st Floor, Madhusha Elite, Vrundavan Nagar, Jatra-Nandur Naka Link Road, Adgaon, Nashik - 422 003, (M.S.) E-mail: nashik@vastukala.org, Tel.: +91 253 4068262 / 9890380564

Our Pan India Presence at:

P Delhi NCR P Nashik

Thane

- ♀ Aurangabad ♀ Pune Nanded

 - Rajkot
 - Raipur Ahmedabad 9 Jaipur
- Regd. Office: B1-001, U/B Floor, Boomerang, Chandivali Farm Road, Andheri (East), Mumbai - 400 072, (M.S.), INDIA
- TeleFax: +91 22 28371325/24 mumbai@vastukala.org

CIN: U74120MH2010PTC207869 MSME Reg. No.: UDYAM-MH-18-0083617 An ISO 9001:2015 Certified Company





Valuation Report Prepared For: BOB / Regional Office Branch / Mr. Nilesh Shankar Nikam (5099/2303519)

Page 2 of 24

Vastu/Nashik/11/2023/5099/2303519 18/07-215-CHV

Date: 18.11.2023

VALUATION OPINION REPORT

This is to certify that the property bearing Residential Flat No.12, Third Floor, "Radha Tower", C.T.S No.1114+1115+1116+1117+1118Beside Kanchan Collections, Viman Nagar, Main Road, Village - Ozar, Taluka - Nifhad, District - Nashik, PIN Code - 422 207, State - Maharashtra, Country - India belongs to Mr. Nilesh Shankar Nikam & Indumati Shankar Nikam.

Boundaries of the property.

Boundaries	Building	Flat	
North	Houses	Open to Sky	
South	Building	Staircase and Flat No.9	
East	Road	Open to Sky	
West	Road	Flat No.11	

Considering various parameters recorded, existing economic scenario, and the information that is available with reference to the development of neighborhood and method selected for valuation, we are of the opinion that, the property premises can be assessed for this particular purpose at ₹ 23,00,100.00 (Rupees Twenty Three Lakh One Hundred Only)

The valuation of the property is based on the documents produced by the concern. Legal aspects have not been taken into considerations while preparing this valuation report.

Hence certified

For VASTUKALA CONSULTANTS (I) PVT. LTD

Sharadkumar Digitally signed by Sharadkum B. Chalikwar

o=Vastukala Consultants (I) Pvt-Ltd

Date: 2023.11.18 15:14:26 +05'30'

Director

Sharadkumar B, Chalikwar

Govt. Reg. Valuer

Chartered Engineer (India)

Reg. No. (N) CCIT/1-14/52/2008-09

Encl: Valuation report.





Nashik: 4, 1° Floor, Madhusha Elite, Vrundavan Nagar, Jatra-Nandur Naka Link Road, Adgaon, Nashik - 422 003, (M.S.) E-mail: nashik@vastukala.org, Tel.: +91 253 4068262 / 9890380564

Our Pan India Presence at :

Mumbai 🖓 Thane

Delhi NCR P Nashik

Aurangabad Pune Nanded

Indore

Rajkot Raipur Ahmedabad V Jaipur

Regd. Office: B1-001, U/B Floor, Boomerang, Chandivali Farm Road, Andheri (East), Mumbai - 400 072, (M.S.), INDIA

TeleFax: +91 22 28371325/24 mumbai@vastukala.org

Vastukala Consultants (I) Pvt. Ltd.

B1-001, U/B Floor, Boomerang, Chandivali Farm Road, Powai, Andheri (East), Mumbai - 400 072.

To,

The Chief Manager,

Bank of Baroda

Regional Office

BSNL Building, Datta Mandir Road, Nashik Road, Nashik, PIN – 422 101, State - Maharashtra, Country - India.

VALUATION REPORT (IN RESPECT OF FLAT)

I	General		
1.	Purpose for which the valuation is made	: To assess Fair Market value of the property for Bank Loan Purpose.	
2.	a) Date of inspection	; 17.11.2023	
	b) Date on which the valuation is made	: 18.11.2023	
3.	Grapampachayat. 5) Copy of Approved Building Plan No.12 Planning Department, Nashik 6) Copy of Approved Building Plan No. 9 Planning Department, Nashik	date 11.08.2023 339/2022 Dated.28.03.2022 davak No.115/2018 dated 18.04.2018 issued by Ozar (Mig) 234 dated 28.04.2022, issued by Assistant Director of Town 213 dated 05.04.2019, issued by Assistant Director of Town 214 icate No. P51600026264 dated 08.09.2021 issued by	
4.	Name of the owner(s) and his / their address (es) with Phone no. (details of share of each owner in case of joint ownership)	The state of the s	
5.	Brief description of the property (Including Leasehold / freehold etc.)	Contact No. +91 9405556389 Joint Ownership The property is a Residential Flat No.12 is located on Third Floor. As per Approved Plan the composition of flat is Living + Kitchen + 2 Bedrooms + Toilet + Bath + Passage+ Balcony (i.e.2BHK).	



		D POTENS		The property is at 21.2 Km. distance from nearest railway station Nashik Road.	
				Landmark: Beside Kanchan Collections	
5a.	1 60	Lease Period & remaining period (if ehold)	:	N.A. as the property is freehold.	
6.	Loca	tion of property	:		
	a)	Plot No. / Survey No.	:	C.T.S No.1114+1115+1 116+ 1117+1118	
	b)	Door No.	:	Residential Flat No.12	
THE	c)	T.S. No. / Village	:	Village – Ozar	
100	d)	Ward / Taluka	:	Taluka – Nifhad	
	e)	Mandal / District	:	District – Nashik	
	f)	Date of issue and validity of layout of approved map / plan	1	Copy of Approved Building Plan No.1234 dated 28.04.2022, issued by Assistant Director of Town Planning Department, Nashik	
	g)	Approved map / plan issuing authority	:	Assistant Director of Town Planning Department, Nashik	
	h)	Whether genuineness or authenticity of approved map/ plan is verified	:	Yes	
	i)	Any other comments by our empanelled valuers on authentic of approved plan		No	
7.	Post	C.T.S No.1114+1115+1 116+ 1117+1118, Kanchan Collections, Viman Nagar, Mair Village – Ozar, Taluka – Nifhad, District - Nas Code – 422 207, State – Maharashtra, Ce		Residential Flat No. 12, Third Floor, "Radha Tower", C.T.S No.1114+1115+1 116+ 1117+1118, Beside Kanchan Collections, Viman Nagar, Main Road, Village – Ozar, Taluka – Nifhad, District - Nashik, PIN Code – 422 207, State – Maharashtra, Country – India	
8.	City	Town	:	Village – Ozar	
		dential area	:	Yes	
	Com	mercial area	:	Yes	
===	Indus	strial area		No	
9.	Class	sification of the area	:	sta Craata	
	i) Hig	h / Middle / Poor		Middle Class	
	ii) Ur	ban / Semi Urban / Rural	:	Urban	
	111)				
10.	Com	ing under Corporation limit / Village Chhayat / Municipality	:		
10.	Com PanC Where Govt Act)	ing under Corporation limit / Village	:	Assistant Director of Town Planning Department,	
	Com PanO Whe Govt Act) area	ing under Corporation limit / Village Chhayat / Municipality ther covered under any State / Central . enactments (e.g., Urban Land Ceiling or notified under agency area/ scheduled / cantonment area ensions / Boundaries of the Property /	•	Assistant Director of Town Planning Department, Nashik	





	South	:	Building	C.T.S No.1154
	East	:	Road	Road
	West	:	Road	Road
13.1	Flat	-	As per Actual Site	As per the Deed
	North		Open to Sky	Open to Sky
	South		Staircase and Flat	Staircase and Flat No.9
	58 00		No.9	
	East		Open to Sky	Open to Sky
	West		Flat No.11	Flat No.11
13.2	Whether Boundaries Matching with Actual		Yes	
13.3	Latitude, Longitude & Co-ordinates of the site	1:/	20°05'40.7"N 73°55'39.5	5"E
14.	Extent of the site	/: 	Carpet Area in Sq. Ft. = Balcony Area in Sq. Ft. = (Area as per Site Measu Carpet Area in Sq. Ft. = Built up area in Sq. Ft. (Area as per Correction	= 23.00 rement) 617.00 = 697.00
15.	Extent of the site considered for Valuation	1	Built up area in Sq. Ft.	
	(least of 13A& 13B)		(Area as per Correction Deed)	
16	Whether occupied by the owner / tenant? If occupied by tenant since how long? Rent received per month.		: Owner Occupied	
II	APARTMENT BUILDING			
1.	Nature of the Apartment	:/	: Residential Cum Commercial	
2.	Location	:	/	
	S. No.	:	C.T.S No.1114+1115+1	116+ 1117+1118
	Block No.	:	• /	
	Ward No.	:	/	
	Village / Municipality / Corporation Think.Innov	V C	Village – Ozar Assistant Director of Nashik	Town Planning Department,
	Door No., Street or Road (Pin Code)	•	C.T.S No.1114+1115+1 Kanchan Collections, Village – Ozar, Taluka –	Third Floor, "Radha Tower" , I 116+ 1117+1118, Beside Viman Nagar, Main Road, Nifhad, District - Nashik, PIN e – Maharashtra, Country –
3.	Description of the locality Residential / Commercial / Mixed	:	Residential Cum Comme	ercial
4.	Year of Construction	:	2023 (As per Site Inform	ation)
5.	Number of Floors	:	Ground / Parking + 3rd U	1.1
6.	Type of Structure	:	R.C.C. Framed Structure	
7.	Number of Dwelling units in the building	:	4 Flats on Third Floor	land a m





8.	Quality of Construction	:	Good
9.	Appearance of the Building	:	Good
10.	Maintenance of the Building	:	Good
11.	Facilities Available	:	
	Lift	:	1 Lift
S	Protected Water Supply		Municipal Water supply
	Underground Sewerage		Connected to Municipal Sewerage System
	Car parking - Open / Covered	<u>:</u>	Covered Car Parking
	Is Compound wall existing?		Yes
	Is pavement laid around the building	:	Yes
III	FLAT		
1	The floor in which the Flat is situated	:	Third Floor
2	Door No. of the Flat	:	Residential Flat No.12
3	Specifications of the Flat	1	2 BHK
	Roof	1:	R.C.C. Slab
	Flooring	1:	Vitrified tile Flooring
	Doors	:	Teak Wood door framed with flush doors
	Windows	:	Aluminum sliding window with M.S. Grills
	Fittings	1:	Concealed Plumbing, Concealed Electrical wiring
-	Finishing	:	Cement Plastering
4	Paint		Lustre Paint
4	House Tax	1	Details Not Provided
	Assessment No.	l:	Details Not Provided
224	Tax paid in the name of:	1:	Details Not Provided
-	Tax amount:	1	Details Not Provided
5	Electricity Service connection No.:	1	Details Not Provided
^	Meter Card is in the name of:	1	Details Not Provided
7	How is the maintenance of the Flat?	1	Good Mr. Nilesh Shankar Nikam &
1	Sale Deed executed in the name of	1	Indumati Shankar Nikam.
8	What is the undivided area of land as per Sale Deed?	:	Details not available
9	What is the plinth area of the Flat?		Built up area in Sq. Ft. = 697.00
-			(Area as per Correction Deed)
10	What is the floor space index (app.)		As per NMC norms
11	What is the libor space index (app.) What is the Carpet Area of the Flat?	10	Carpet Area in Sq. Ft. =495.00
11	What is the Calpet Area of the Flat?		Balcony Area in Sq. Ft. = 23.00
			(Area as per Site Measurement)
			Carpet Area in Sq. Ft. =617.00
er office	194 455		(Area as per Correction Deed)
12	Is it Posh / I Class / Medium / Ordinary?	:	Medium
13	Is it being used for Residential or Commercial purpose?	:	Residential purpose
14	Is it Owner-occupied or let out?	:	Owner Occupied
15	If rented, what is the monthly rent?	:	₹ 5,000.00 Expected rental income per month
IV	MARKETABILITY	:	Take the state of
1	How is the marketability?	:	Good
2	What are the factors favouring for an extra Potential Value?	:	Located in developing area
3	Any negative factors are observed which	:	No





	affect the market value in general?		
٧	Rate	:	
1	After analyzing the comparable sale instances, what is the composite rate for a similar Flat with same specifications in the adjoining locality? - (Along with details / reference of at least two latest deals / transactions with respect to adjacent properties in the areas)	:	₹ 3,000.00 to ₹ 3,500.00 per Sq. Ft. on Built Up Area
2	Assuming it is a new construction, what is the adopted basic composite rate of the Flat under valuation after comparing with the specifications and other factors with the Flat under comparison (give details).	:	₹ 3,300.00 per Sq. Ft. on Built Up Area
3	Break – up for the rate	:	
	i) Building + Services	:	₹2,000.00 per Sq. Ft.
	ii) Land + others	:/	₹1,300.00 per Sq. Ft.
4	Guideline rate obtained from the Registrar's office (an evidence thereof to be enclosed)	/: -	₹ 5,500.00 per Sq. M. (For Land)
	Guideline rate obtained (after Depreciation)	:	
5	Registered Value (if available)	:	Purchase Value- ₹18,00,000.00 Document No.1339/2022 Dated.28.03.2022
VI	COMPOSITE RATE ADOPTED AFTER DEPRECIATION		
а	Depreciated building rate	:	N.A. as the age of the property is below 5 years
	Replacement cost of Flat with Services (v(3)i)	:	₹ 2,000.00 per Sq. Ft.
	Age of the building	:	New Construction
	Life of the building estimated	:	60 years Subject to proper, preventive periodic maintenance & structural repairs.
	Depreciation percentage assuming the salvage value as 10%	1	N.A. as the age of the property is below 5 years
	Depreciated Ratio of the building	:	N.A. as the age of the property is below 5 years
b	Total composite rate arrived for Valuation	:	
	Depreciated building rate VI (a)	:	₹2,000.00 per Sq. Ft.
	Rate for Land & other V (3) ii	:	₹1,300.00 per Sq. Ft.
	Total Composite Rate		₹ 3,300,00per Sq. Ft.

Details of Valuation:

Sr. No.	Description	Qty.	Rate per unit (₹)	Estimated Value (₹)
1	Present value of the Flat	697.00 Sq. Ft.	3,300.00	23,00,100.00
2	Open Balcony Value of the property			
3	Showcases	1 0, 7 8		
4	Kitchen arrangements	STEEL STREET		
5	Superfine finish			
6	Interior Decorations			
7	Electricity deposits / electrical fittings, etc.			
8	Extra collapsible gates / grill works etc.		Depth White	
9	Potential value, if any		Suct organization	





	Total		23,00,100.00
13	After 100% completion final value of Flat		
12	As per current stage of work completion the value of the Flat (if Flat is under construction)		
11	Parking	- E/ 1 x 2/	
10	Others	Part No. 5	

Value of Flat

Fair Market Value	23,00,100.00
Realizable value	21,85,095.00
Distress Value	18,40,080.00
Insurable value of the property (697.00 Sq. Ft. X ₹ 2,000.00)	13,94,000.00
Guideline value of the property (As per Documents)	17,35,735.00

Justification for price / rate

The Market Value of the property is based on facts of markets discovered by us during our enquiries, however the government rate value in this case is less than the market value arrived by us. We are of the opinion that the value arrive by us will prove to be correct if an Auction of the subject property is carried out. As far as Market Value in Index Il is concerned, it is not possible to comment on same, may be government rates are fixed by sampling during same point of time in part and whereas, Market values change every month.

In most of the cases the actual deal amount or Transaction value is not reflected in Index II because of various Market practices. As Valuer, we always try to give a value which is correct reflection of actual transaction value irrespective of any factors in market.

Method of Valuation / Approach


The sales comparison approach uses the market data of sale prices to estimate the value of a real estate property. Property valuation in this method is done by comparing a property to other similar properties that have been recently sold. Comparable properties, also known as comparables, or comps, must share certain features with the property in question. Some of these include physical features such as square footage, number of rooms, condition, and age of the building; however, the most important factor is no doubt the location of the property. Adjustments are usually needed to account for differences as no two properties are exactly the same. To make proper adjustments when comparing properties, real estate appraisers must know the differences between the comparable properties and how to value these differences. The sales comparison approach is commonly used for Residential Flat, where there are typically many comparables available to analyze. As the property is a Residential Flat, we have adopted Sale Comparison Approach Method for the purpose of valuation. The Price for similar type of property in the nearby vicinity is in the range of ₹ 3,000.00 to ₹ 3,500.00 per Sq. Ft. on Built Up Area. Considering the rate with attached report, current market conditions, demand and supply position, Flat size, location, upswing in real estate prices, sustained demand for Residential Flat, all-round development of commercial and residential application in the locality etc. We estimate ₹ 3,300.00 per Sq. Ft. on Built Up Area for valuation.

widenin	ding threat of acquisition by government for roading / publics service purposes, sub merging & ability of CRZ provisions (Distance from sea-cost / well must be incorporated) and their effect on	
i)	Saleability	Good
ii)	Likely rental values in future in and	₹ 5,000.00 Expected rental income per month
iii)	Any likely income it may generate	Rental Income





Actual site photographs

















Route Map of the property Site u/r





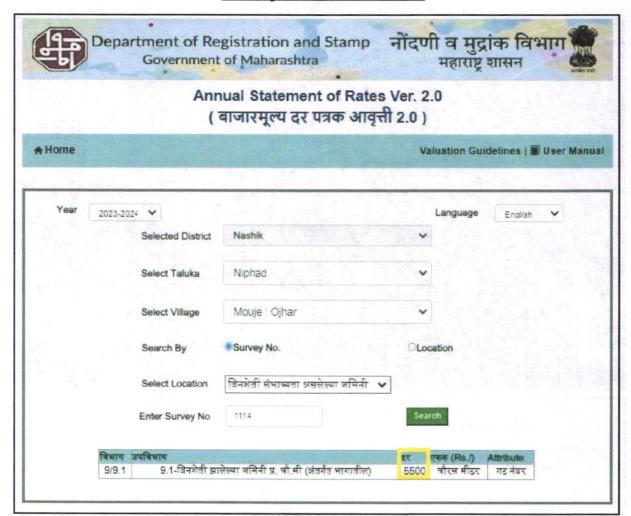
Latitude Longitude: 20°05'40.7"N 73°55'39.5"E

Note: The Blue line shows the route to site from nearest railway station (Nashik Road - 21.2 Km.)





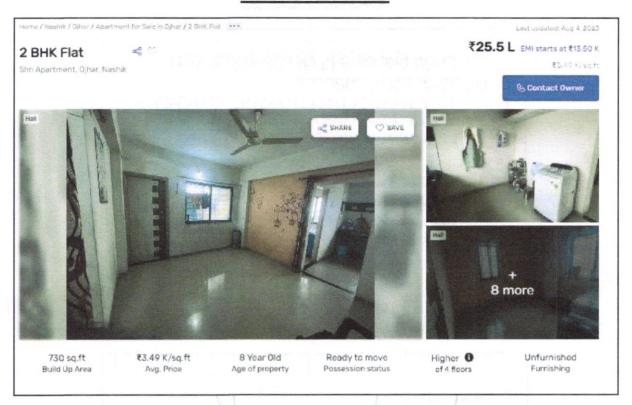
Ready Reckoner Rate

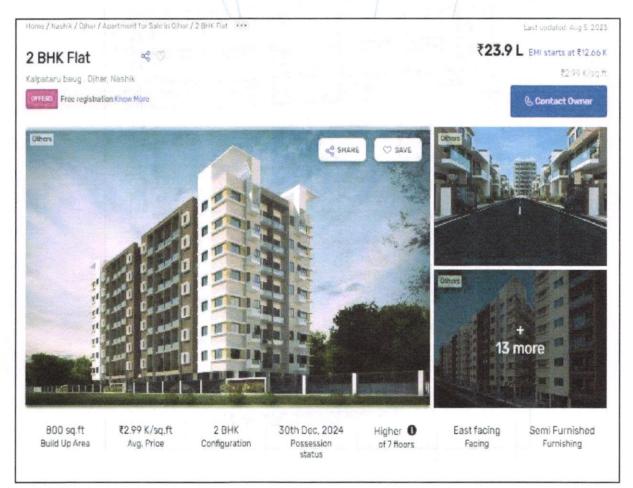


Think.Innovate.Create



Price Indicators

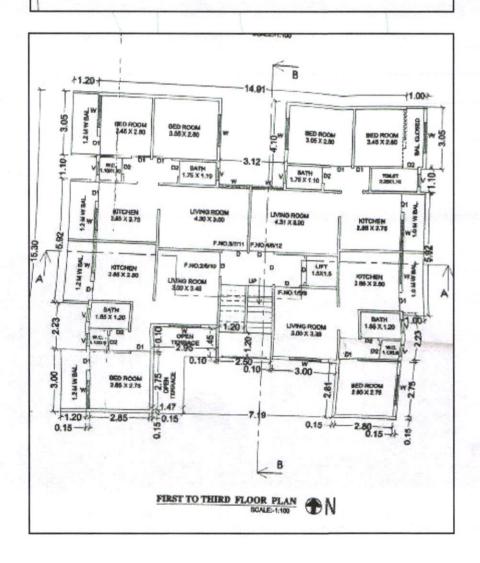






Approved Plan

COMPLETION BUILDING PLAN FOR RESIDENTIAL CUM COMMERCIAL PURPOSE IN C.T.S. NO. 1114+1115+1116+1117+1118, WITHIN GAOTHAN LIMIT OF VILLAGE- OZAR, TALUKA- NIPHAD, DISTRICT- NASHIK. FOR - MR. RAMDAYAL RAMPRATAP BHATTAD. Wecommanded as per the accoupaining Occupancy Certificate Purpose as amended in ______ subject to the condition Purpose as amended in ______ subject to the condition Mesticoned in this office letter No. 92-35 _____ Date 22/312222







Commencement Certificate & RERA Certificate



大田 本本: リラップランカラ へ

दिनांक: १ (/ 11/२०

बी.रामद्वारा रामक्ताप घरहर, रा.औहल (मिंग)

> विषय :- भीखे अग्रिस, सा.निषास जि.वासिकः वेथान कि.मा.मं. ७२५४ ते ५७५८ श्रिप.४०४.३० चौ.बी. स्वाया श्रा.पे.मि.सं.३४७ व ३४८ मध्ये वारिका ग विकारो स्वसामध्ये आहं भी हो। इसतात बांधनाम प्राचानमी बांबत . .

संदर्ध :- १) आवला सोद्वार झा.पं.कडे असीता बांधकाम परवानगी विकार सामारण हि. १६/११ /पवनद्या अर्थ

- ६) इ.व.क. इ. ... /६०१५. हि.१६/०१/६०१९ चे मार स्वनः जिल्लाम दिलिले का
- a) ता. सञ्चालक श्रेत्रात्रक, नगर त्यना, गाहिक वार्यमतील मा.इ. बाप/वी. लेहर ят. Павав / П. н. н. 1994 у В 1996 / наймин / 191 विशोध (१४/१०५) वर्ष के क्षेत्रकार नकारी बेचूनी बाधान वे दन

उन्होंका संबंधित विकासको कालीम्यात केते की, आया झा.यं.कहे अर्च करन ग्रा.पं.ओसर (प्रिम) ता.नियस्त कि.मासिक येथील मात्रताम क्रमीतील किटी सर्वे रांबर- ७९९४ ते 999८ आर्थने मानकाचे तेत .voq.20 बीजी. कावे झा.यं.मि.वं.2४७ व ३४८ वाराओं नारिताय न निवासी स्वरुपार्थ आर.सी.सी. इयासा ब्रीडनामस यंजूते जिस्ती कामी वन्तानगीनी भारती नेत्री देती. त्या अनुसंतर्भ हातां है कावता बोह्याचा प्रस्तानवीचा अर्च बेजुनेनाती हा.सहस्थक संचातक को त्यार त्यमा, विधाप नारिक बॉबेक्ट पाठविता होसा.

ली मा,सहाक्ष्यक संचालक, तमा रचना विभाग, गारिक यांनी आयते बांधकान परवानतीचे निवासी कारायाचे आर.सी.सी.क्सास्त बांडकारास परवानके विशेषा आहे. सपूरचे संक्रमान परवागमीओ सक्कल व बांधकामाथै मंजूर केलेले तकारी - ३ प्रती आपणाल भीवत देखात उत्पन त्यानुसारक व पर्यालयो प्रधानीत अधीच्या अधीय सञ्चाय आयात्रा वरिल निवनतीत एकतिलीच्या बांधकाम कर्मात वापयंत्राचन जोमन (मिन) ला,निमात कि,नाविक की हरूज आहे. सरस्ये बांधकाव नवार रचना विभाग, नाशिक यांचे निकासप्रवाणे काम्यान याचे.





Maharashtra Real Estate Regulatory Authority

REGISTRATION CERTIFICATE OF PROJECT

This registration is granted under section 5 of the Act to the following project under project registration number

Project RADHA TOWER , Plot Bearing / CTS / Survey / Final Plot Ho.: S. NO. 1114 TO 1118 at Quar (CT), Niphad.

- 1. Samerth Group having its registered office / principal place of business at Tehsil: Mahad, District Neshik, Plv:
- 2. This registration is granted subject to the following conditions, namely:
 - The promoter shall enter into an agreement for sale with the allottees,
 - The promoter shall execute and register a conveyance deed in favour of the allottee or the association of the allottees, as the case may be, of the apartment or the common areas as per Rule 9 of Maharashtra Resi Estate (Regulation and Development) (Registration of Real Estate Projects, Registration of Real Estate Agents, Railes of Interest and Disclosures on Website) Rules, 2017;
 - The promoter shall deposit severally percent of the amounts realized by the promoter in a separate account to be maintained in a schedule bank to cover the cost of construction and the land cost in the used only for that purpose as per sub- dause (D) of clause (i) of sub-section (2) of section 4 read with Rule 5;

That entire of the amounts to be realised hereinafter by promoter for the real estate project from the allottees, from time to time, shall be deposited in a separate account to be maintained in a scheduled bank to cover the cost of construction and the land cost and shall be used only for that oursous, since the estimated receivable of the project is less than the estimated cost of completion of the project.

- The Registration shall be valid for a period commencing from 02/09/2020 and ending with 38/12/2021 unless. renewed by the Maharasirtra Real Estate Regulatory Authority in accordance with section 5 of the Act read with rue E
- The promoter shall comply with the provisions of the Act and the rules and regulations made there under:
- That the promoter shall take all the pending approvals from the competent authorities
- 3. If the above mentioned conditions are not fulfilled by the promoter, the Authority may take necessary action against the promoter including revoking the registration granted herein, as per the Act and the rules and regulations made there

Dated 88/98/2021 Place Mumbal

Signature and seal of the Authorized Officer Maharashtra Real Estate Regulatory Authority







Correction Deed



तुक दुरुस्ती लेख

हा चुक दुकरती लेख आज दिनांक ०६ माहे नोव्हेंबर सन २०२३ रोजी सोमवार ते दिवशी पिपळगांव ब. गुक्कामी नींटबून देल आहे. मागील नींटबीकृत सावेखत दरस क्र. न.प.ड.२ - १३३९/२०२२ लिकून देणार व लिहुन देणार खांवे दरम्यान झाळेल्या सावेखत दस्तामध्ये चुक दुरुस्ती लेख

श्री, निलेश शंकर निकम
 ३.३ ६ वर्षे, व्यवसाय : नोकरी
 पंत्र नं : AHYPN2584M
 आधार नं : 704298210470
 २.इंट्रमती शंकर निकम
 ३.६ ५८ वर्षे, व्यवसाय : गृहिणी
 आधार नं : 814748210470

उ.६, ५,८ वर्ष, व्यवसाय : गृह्या आधार नं, 814748210470 दोचे रा. ओझर निग,ता निफाड, जि. नाशिक

... यांसी ...

२. पंकज तानाजी थोरात

वय : 3 ४ वर्षे, व्यवसाय : व्यापार

पॅन नं : ADMPT7230L आधार नं . 284532455790

रामदयाल रामप्रताम भट्टड वयः : ८ ५ वर्षे, व्यवसायः खाणार वेन नं. : AAVPB3913G आधार नं. 53388800806B रा. : ओझर मिग, ता.निष्माढ, जि. नाशिक यांचे विकराक व जनरल पुरक्तयाच म्हणून मे. समर्थ गुपचे भागीवार ५. विनोद शामन्दव दुस्राणे वयः ४५ वर्षे, व्यवसायः व्यापार वेन नं. : AAOPD0285C आधार नं. 603361070379 रा. : गणेशम्मप्र, निषम्बड, जि. नाशिक

लिङ्न देणार

लिहून घेणार



रा : ओइन्ट निग,ता निफार, जि.नाशिक इ. परेश रमेश प्रवार वय : ३१ वर्षे, व्यवसाय : व्यापार पंन नं : AIQPP0972N आधार मं. 837839899366 रा : ओझर गिग,ता निफाड, जि.माशिक ४ कल्पेश सुरेश प्रवार वय : ३७ वर्षे, व्यवसाय : व्यापार वंग नं : AMZPP5753A

वयः ३७ वर्षे, व्यवसायः व्यापार पॅन नं : AMZPP5753A आधार नं .5994499172D6 रा : ओद्धार मिग,ता.किमाङ,ति नाशिक भ. सुनित निश्च दुसाणे ययः ५४ वर्षे, व्यवसायः व्यापार पॅन नं : AAXPD3584D आधार नं .454131751932

रा. : ओझर निग,ता निफाड, जि नाशिक

लिहन देणार

कारणे कायमधे सुक दुरुरती लेख लिङ्ग् देखात ऐसा जे की, १) मिळकतीचे वर्णन :-

तुकडी जिल्हा परिषद नाशिक पोट तुकडी तालुका पंचायत समिती निफाड पैकी गीजे ओक्सर गावचे शियासारील व नगरपरिषद ह्योतील सिन्दी सन्हें नगर १९४,९९५,९९६,९९७,९९८ यांसी एकुण क्षेत्र ४०६,३ वाँ भी. व्यवसील सभा टॉवर नावाच्या इम्मरतीमधील तिसन्या मजल्यावरील सदिनिका क. ९२ थांसी कारपेट श्रीत्रफळ ५७.२८ चाँ.गी., बिल्टअप क्षेत्रफळ ६४.७८ चाँ.गी. यांसी चतुःसीमा पुढीलज्ञमाणे :-

पूर्वेस : खुले आकाश पश्चिमेस : फलेंट मं. १९ दक्षिणेस : जिमा व फलेंट मं ०९ उत्तरेस : खुले आकाश

येणेप्रमाणे बतुःसीनेतील दरोबस्त मिळकत, जमीन जल, तरु, काष्ट्र,

Think.Innovate.Create





As a result of my appraisal and analysis, it is my considered opinion that the Fair Market Value for this particular above property in the prevailing condition with aforesaid specification is ₹ 23,00,100.00 (Rupees Twenty Three Lakh One Hundred Only). The Realizable Value of the above property ₹ 21,85,095.00 (Rupees Twenty One Lakh Eighty Five Thousand Ninety Five Only) and the Distress Value ₹ 18,40,080.00 (Rupees Eighteen Lakh Forty Thousand Eighty Only).

Place: Nashik

Date: 18.11.2023

For VASTUKALA CONSULTANTS (I) PVT. LTD.

Sharadkumar Digitally signed by Sharadkumar B. Chalikwar DN: cn=Sharadkumar B. Chalikwar. B. Chalikwar

ou=CMD, email=cmd@vastukala.org

Date: 2023.11.18 15:14:56 +05'30' Auth. Sian.

Director

Sharadkumar B. Chalikwar

Govt. Reg. Valuer

Chartered Engineer (India)

Reg. No. (N) CCIT/1-14/52/2008-09

Encl: Valuation report.

Enclosures		
	Declaration from the valuer (Annexure – I)	Attached
	Model code of conduct for valuer (Annexure - II)	Attached

The undersigne	d has inspected the property detailed in the Valuation Report dated
on	. We are satisfied that the fair and reasonable market value of the property is
	only).

Date

Signature (Name Branch Official with seal)





(Annexure - I)

DECLARATION FROM VALUERS

- I, Sharadkumar Chalikwar son of Shri. Baburao Chalikwar declare that:
- a. The information furnished in my valuation report dated 18.11.2023 is true and correct to the best of my knowledge and belief and I have made an impartial and true valuation of the property.
- b. I have no direct or indirect interest in the property valued;
- c. I/ my authorized representative have personally inspected the property on 17.11.2023. The work is not sub - contracted to any other valuer and carried out by myself.
- I have not been convicted of any offence and sentenced to a term of imprisonment.
- e. I have not been found guilty of misconduct in my professional capacity.
- f. I have read the Handbook on Policy, Standards and procedure for Real Estate Valuation, 2011 of the IBA and this report is in conformity to the "Standards" enshrined for valuation in the Part B of the above handbook to the best of my ability.
- g. I have read the International Valuation Standards (IVS) and the report submitted to the Bank for the respective asset class is in conformity to the "Standards" as enshrined for valuation in the IVS in "General Standards" and "Asset Standards" as applicable.
- I abide by the Model Code of Conduct for empanelment of valuer in the Bank. (Annexure IV - A signed copy of same to be taken and kept along with this declaration)
- I am Director of the company, who is competent to sign this valuation report.
- j. Further, I hereby provide the following information.



Sr. No.	Particulars	Valuer comment
1.	background information of the asset being valued;	The property was purchased by Mr. Nilesh Shankar Nikam & Indumati Shankar Nikam from Mr. Ramdayal Rampratap Bhattad as per vide Rectification Deed Dated 06.11.2023
2.	purpose of valuation and appointing authority	As per client request, to ascertain the present market value of the property for Bank of Baroda, Regional Office Branch. to assess value of the property for Banking purpose
3.	identity of the valuer and any other experts involved in the valuation;	Sharadkumar B. Chalikwar – Regd. Valuer Sanjay Phadol- Regional Technical Manager Swapnil Wagh – Site Engineer Vinita Surve – Technical Manager Chintamani Chaudhari – Technical Officer
4.	disclosure of valuer interest or conflict, if any;	We have no interest, either direct or indirect, in the property valued. Further to state that we do not have relation or any connection with property owner / applicant directly or indirectly. Further to state that we are an independent Valuer and in no way related to property owner / applicant
5.	date of appointment, valuation date and date of report;	Date of Appointment – 17.11.2023 Valuation Date - 18.11.2023 Date of Report - 18.11.2023
6.	inspections and/or investigations undertaken;	Physical Inspection done on 17.11.2023
7.	nature and sources of the information used or relied upon;	 Market Survey at the time of site visit Ready Reckoner rates / Circle rates Online search for Registered Transactions Online Price Indicators on real estate portals Enquiries with Real estate consultants Existing data of Valuation assignments carried out by us
8.	procedures adopted in carrying out the valuation and valuation standards followed;	Sales Comparison Method
9.	restrictions on use of the report, if any; Think.Inno	This valuation is for the use of the party to whom it is addressed and for no other purpose. No responsibility is accepted to any third party who may use or rely on the whole or any part of this valuation. The valuer has no pecuniary interest that would conflict with the proper valuation of the property.
10.	major factors that were taken into account during the valuation;	current market conditions, demand and supply position, Residential Flat size, location, upswing in real estate prices, sustained demand for Residential Flat, all-round development of commercial and residential application in the locality etc.
11.	major factors that were not taken into account during the valuation;	Nil
12.	Caveats, limitations and disclaimers to the extent they explain or elucidate the limitations faced by valuer, which shall not be for the purpose of limiting his responsibility for the valuation report.	Attached





Assumptions, Disclaimers, Limitations & Qualifications

Value Subject to Change

The subject appraisal exercise is based on prevailing market dynamics as on 18th November 2023 and does not take into account any unforeseeable developments which could impact the same in the future.

Our Investigations

We are not engaged to carry out all possible investigations in relation to the subject property. Where in our report we identify certain limitations to our investigations, this is to enable the reliant party to instruct further investigations where considered appropriate or where we recommend as necessary prior to reliance. Vastukala Consultants India Pvt. Ltd. (VCIPL) is not liable for any loss occasioned by a decision not to conduct further investigations

Assumptions

Assumptions are a necessary part of undertaking valuations. VCIPL adopts assumptions for the purpose of providing valuation advise because some matters are not capable of accurate calculations or fall outside the scope of our expertise, or out instructions. The reliant party accepts that the valuation contains certain specific assumptions and acknowledge and accept the risk of that if any of the assumptions adopted in the valuation are incorrect, then this may have an effect on the valuation.

Information Supplied by Others

The appraisal is based on the information provided by the client. The same has been assumed to be correct and has been used for appraisal exercise. Where it is stated in the report that another party has supplied information to VCIPL, this information is believed to be reliable but VCIPL can accept no responsibility if this should prove not to be so.

Future Matters

To the extent that the valuation includes any statement as to a future matter, that statement is provided as an estimate and/or opinion based on the information known to VCIPL at the date of this document. VCIPL does not warrant that such statements are accurate or correct.

Map and Plans

Any sketch, plan or map in this report is included to assist the reader while visualising the property and assume no responsibility in connection with such matters.

Site Details

Based on inputs received from Client and site visit conducted, we understand that the subject property is Residential Flat, admeasuring 697.00 Sq. Ft. Built Up Area owned by Mr. Nilesh Shankar Nikam & Indumati Shankar Nikam Further, VCIPL has assumed that the subject property is free from any encroachment and is available as on the date of the appraisal.





Property Title

Based on our discussion with the Client, we understand that the subject property is being owned by Mr. Nilesh Shankar Nikam & Indumati Shankar Nikam. For the purpose of this appraisal exercise, we have assumed that the subject property has a clear title and is free from any encumbrances, disputes and claims. VCIPL has made no further enquiries with the relevant local authorities in this regard and does not certify the property as having a clear and marketable title. Further, no legal advice regarding the title and ownership of the subject property has been obtained for the purpose of this appraisal exercise. It has been assumed that the title deeds are clear and marketable.

Environmental Conditions

We have assumed that the subject property is not contaminated and is not adversely affected by any existing or proposed environmental law and any processes which are carried out on the property are regulated by environmental legislation and are properly licensed by the appropriate authorities.

Area

Based on the information provided by the Client, we understand that the Residential Flat, admeasuring 697.00 Sq. Ft. Built Up Area

Condition & Repair

In the absence of any information to the contrary, we have assumed that there are no abnormal ground conditions, nor archaeological remains present which might adversely affect the current or future occupation, development or value of the property. The property is free from rat, infestation, structural or latent defect. No currently known deleterious or hazardous materials or suspect techniques will be used in the construction of or subsequent alteration or additions to the property and comments made in the property details do not purport to express an opinion about, or advise upon, the condition of uninspected parts and should not be taken as making an implied representation or statement about such parts

Valuation Methodology

For the purpose of this valuation exercise, the valuation methodology used is Direct Comparison Approach Method and proposed Current use / Existing use premise is considered for this assignment.

The Direct Comparison Approach involves a comparison of the property being valued to similar properties that have actually been sold in arms - length transactions or are offered for sale. This approach demonstrates what buyers have historically been willing to pay (and sellers willing to accept) for similar properties in an open and competitive market and is particularly useful in estimating the value of the Flat and properties that are typically traded on a unit basis.

In case of inadequate recent transaction activity in the subject micro-market, the appraiser would collate details of older transactions. Subsequently, the appraiser would analyse rental / capital value trends in the subject micro-market in order to calculate the percentage increase / decrease in values since the date of the identified transactions. This percentage would then be adopted to project the current value of the same.

Where reliance has been placed upon external sources of information in applying the valuation methodologies, unless otherwise specifically instructed by Client and/or stated in the valuation, VCIPL has not independently verified that information and VCIPL does not advise nor accept it as reliable. The person or entity





to whom the report is addressed acknowledges and accepts the risk that if any of the unverified information in the valuation is incorrect, then this may have an effect on the valuation.

Not a Structural Survey

We state that this is a valuation report and not a structural survey

Other

All measurements, areas and ages quoted in our report are approximate

Legal

We have not made any allowances with respect to any existing or proposed local legislation relating to taxation on realization of the sale value of the subject property. VCIPL is not required to give testimony or to appear in court by reason of this appraisal report, with reference to the property in question, unless arrangement has been made thereof. Further, no legal advice on any aspects has been obtained for the purpose of this appraisal exercise

Property specific assumptions

Based on inputs received from the client and site visit conducted, we understand that the subject property is Residential Flat, admeasuring 697.00 Sq. Ft. Built Up Area

ASSUMPTIONS, CAVEATS, LIMITATION AND DISCLAIMERS

- We assume no responsibility for matters of legal nature affecting the property appraised or the title thereto, nor do we render our opinion as to the title, which is assumed to be good and marketable.
- The property is valued as though under responsible ownership.
- 3. It is assumed that the property is free of liens and encumbrances.
- 4. It is assumed that there are no hidden or unapparent conditions of the subsoil or structure that would render it more or less valuable. No responsibility is assumed for such conditions or for engineering that might be required to discover such factors.
- 5. There is no direct/ indirect interest in the property valued.
- The rates for valuation of the property are in accordance with the Govt. approved rates and prevailing market rates.





(Annexure – II)

MODEL CODE OF CONDUCT FOR VALUERS

Integrity and Fairness

- 1. A valuer shall, in the conduct of his/its business, follow high standards of integrity and fairness in all his/its dealings with his/its clients and other valuers.
- A valuer shall maintain integrity by being honest, straightforward, and forthright in all professional relationships.
- A valuer shall endeavour to ensure that he/it provides true and adequate information and shall not misrepresent any facts or situations.
- 4. A valuer shall refrain from being involved in any action that would bring disrepute to the profession.
- 5. A valuer shall keep public interest foremost while delivering his services.

Professional Competence and Due Care

- A valuer shall render at all times high standards of service, exercise due diligence, ensure proper care and exercise independent professional judgment.
- A valuer shall carry out professional services in accordance with the relevant technical and professional standards that may be specified from time to time.
- 8. A valuer shall continuously maintain professional knowledge and skill to provide competent professional service based on up-to-date developments in practice, prevailing regulations / guidelines and techniques.
- 9. In the preparation of a valuation report, the valuer shall not disclaim liability for his/its expertise or deny his/its duty of care, except to the extent that the assumptions are based on statements of fact provided by the company or its auditors or consultants or information available in public domain and not generated by the valuer.
- 10. A valuer shall not carry out any instruction of the client insofar as they are incompatible with the requirements of integrity, objectivity and independence.
- 11. A valuer shall clearly state to his client the services that he would be competent to provide and the services for which he would be relying on other valuers or professionals or for which the client can have a separate arrangement with other valuers.

Independence and Disclosure of Interest

- 12. A valuer shall act with objectivity in his/its professional dealings by ensuring that his/its decisions are made without the presence of any bias, conflict of interest, coercion, or undue influence of any party, whether directly connected to the valuation assignment or not.
- A valuer shall not take up an assignment if he/it or any of his/its relatives or associates is not independent in terms of association to the company.
- A valuer shall maintain complete independence in his/its professional relationships and shall conduct the valuation independent of external influences.





- A valuer shall wherever necessary disclose to the clients, possible sources of conflicts of duties and interests, while providing unbiased services.
- 16. A valuer shall not deal in securities of any subject company after any time when he/it first becomes aware of the possibility of his / its association with the valuation, and in accordance with the Securities and Exchange Board of India (Prohibition of Insider Trading)Regulations,2015 or till the time the valuation report becomes public, whichever is earlier.
- 17. A valuer shall not indulge in "mandate snatching" or offering "convenience valuations" in order to cater to a company or client's needs.
- 18. As an independent valuer, the valuer shall not charge success fee.
- 19. In any fairness opinion or independent expert opinion submitted by a valuer, if there has been a prior engagement in an unconnected transaction, the valuer shall declare the association with the company during the last five years.

Confidentiality

20. A valuer shall not use or divulge to other clients or any other party any confidential information about the subject company, which has come to his / its knowledge without proper and specific authority or unless there is a legal or professional right or duty to disclose.

Information Management

- 21. A valuer shall ensure that he/ it maintains written contemporaneous records for any decision taken, the reasons for taking the decision, and the information and evidence in support of such decision. This shall be maintained so as to sufficiently enable a reasonable person to take a view on the appropriateness of his /its decisions and actions.
- 22. A valuer shall appear, co-operate and be available for inspections and investigations carried out by the authority, any person authorised by the authority, the registered valuers organisation with which he/it is registered or any other statutory regulatory body.
- 23. A valuer shall provide all information and records as may be required by the authority, the Tribunal, Appellate Tribunal, the registered valuers organisation with which he/it is registered, or any other statutory regulatory body.
- 24. A valuer while respecting the confidentiality of information acquired during the course of performing professional services, shall maintain proper working papers for a period of three years or such longer period as required in its contract for a specific valuation, for production before a regulatory authority or for a peer review. In the event of a pending case before the Tribunal or Appellate Tribunal, the record shall be maintained till the disposal of the case.

Gifts and hospitality:

25. A valuer or his / its relative shall not accept gifts or hospitality which undermines or affects his independence as a valuer.

Explanation: For the purposes of this code the term 'relative' shall have the same meaning as defined in clause (77) of Section 2 of the Companies Act, 2013 (18 of 2013).





26. A valuer shall not offer gifts or hospitality or a financial or any other advantage to a public servant or any other person with a view to obtain or retain work for himself / itself, or to obtain or retain an advantage in the conduct of profession for himself / itself.

Remuneration and Costs.

- 27. A valuer shall provide services for remuneration which is charged in a transparent manner, is a reasonable reflection of the work necessarily and properly undertaken, and is not inconsistent with the applicable rules.
- 28. A valuer shall not accept any fees or charges other than those which are disclosed in a written contract with the person to whom he would be rendering service.

Occupation, employability and restrictions.

- 29. A valuer shall refrain from accepting too many assignments, if he/it is unlikely to be able to devote adequate time to each of his/ its assignments.
- 30. A valuer shall not conduct business which in the opinion of the authority or the registered valuer organisation discredits the profession.

Place: Nashik Date: 18.11.2023

For VASTUKALA CONSULTANTS (I) PVT. LTD.

Sharadkumar Digitally signed by Sharadkumar B. Challikwar B. Chalikwar

DN: cn=Sharadkumar B. Chalikwa

o=Vastukala Consultants (I) Pvt. Ltd ou=CMD, email=cmd@vastukala.or Date: 2023.11.18 15:15:20 +05'20

Director

Sharadkumar B, Chalikwar

Govt. Reg. Valuer

Chartered Engineer (India)

Reg. No. (N) CCIT/1-14/52/2008-09

Encl: Valuation report.

Think.Innovate.Create

