



Valuation Report of the Immovable Property



Details of the property under consideration:

Name of Borrower A/c.: M/s. Oyster Infrastructure Pvt. Ltd.

Name of Owner: Smt. Shivani Agrawal W/o Shri. Avinash Agrawal

Residential Plot No. 43, "Green Field Town", Indore Bypass Road, Gram Bihadia, Tehsil & District - Indore, PIN – 452 020, State - Madhya Pradesh, Country - India

Latitude Longitude - 22°37'28.1"N 75°55'26.4"E

Thin Valuation Done for: Create

Union Bank of India A. B. Road (Khajrana) Branch

"Fortuna" Plot No. 6, Road No. 2, Anoop Nagar, A. B. Road, Indore PIN - 452 018, State - Madhya Pradesh, Country - India



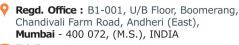
Indore: 106, 1st Floor, Gold Star Tower, 576, M. G. Road, Opp. TI Mall, Indore - 452 001, (M.P.), INDIA E-mail: indore@vastukala.org, Tel.: +91 7313510884 +91 9926411111

Our Pan India Presence at:

Aurangabad Pune Mumbai **♀** Nanded Thane Delhi NCR 💡 Nashik

🕈 Ahmedabad 💡 Jaipur

🦞 Rajkot **♀** Raipur



TeleFax: +91 22 28371325/24

CIN: U74120MH2010PTC207869 MSME Reg. No.: UDYAM-MH-18-0083617 An ISO 9001:2015 Certified Company





Valuation Report Prepared For: UBI/A.B. Road (Khairana) Branch/ Smt. Shivani Agrawal W/o Shri. Avinash Agrawal (003857/2303340)

Vastu/Indore/11/2023/003857/2303340 03/6-36-BSA

Date: 12.10.2023

VALUATION OPINION REPORT

This is to certify that the Residential Plot No. 43, "Green Field Town", Indore Bypass Road, Gram Bihadia, Tehsil & District - Indore, PIN - 452 020, State - Madhya Pradesh, Country - India belongs to Smt. Shivani Agrawal W/o Shri. Avinash Agrawal.

Boundaries of the property.

Plot No. 42 North South Plot No. 44 East Plot No. 46 West Colony Road

Considering various parameters recorded, existing economic scenario, and the information that is available with reference to the development of neighborhood and method selected for valuation, we are of the opinion that, the property premises can be assessed for this particular purpose at

Particulars	Fair Market Value In (₹)	Realizable Value In	(₹) Distress Sale Value In (₹)
Residential Land	39,52,800/-	35,57,	520/- 31,62,240/-

The valuation of the property is based on the documents produced by the concern. Legal aspects have not been taken into considerations while preparing this valuation report.

Think.Innovate.Create Hence certified.

For Vastukala Consultants (I) Pvt. Ltd.



Sharadkumar B. Chalikwar

Govt. Reg. Valuer Chartered Engineer (India) Reg. No. (N) CCIT/1-14/52/2008-09

Encl: Valuation report.

www.vastukala.org

Indore: 106, 1st Floor, Gold Star Tower, 576, M. G. Road, Opp. TI Mall, Indore - 452 001, (M.P.), INDIA E-mail: indore@vastukala.org, Tel.: +91 7313510884 +91 9926411111



Mumbai Aurangabad Pune 💡 Nanded Indore Thane Delhi NCR 💡 Nashik

🦞 Rajkot **♀** Raipur 🕈 Ahmedabad 💡 Jaipur

Regd. Office: B1-001, U/B Floor, Boomerang, Chandivali Farm Road, Andheri (East), Mumbai - 400 072, (M.S.), INDIA

TeleFax: +91 22 28371325/24

Vastukala Consultants (I) Pvt. Ltd.

106, 1st Floor, Gold Star Tower, Opp. Treasure Island Mall, M.G. Road, Indore – 452 001

To,
The Branch Manager
Union Bank of India
A.B. Road (Khajrana) Branch
"Fortuna" Plot No. 6, Road No. 2
Anoop Nagar, A. B. Road
Indore, PIN - 452 018
State – Madhya Pradesh, Country – India

VALUATION REPORT (IN RESPECT OF RESIDENTIAL LAND)

I	General
1.	Purpose for which the valuation : To assess fair market value of the property for Bank Loan is made Purpose.
2.	a) Date of inspection : 13.09.2023
	b) Date on which the : 12.10.2023 valuation is made
3.	Copy of documents produced : for perusal
	 Sale Deed, Registration No. MP179092021A1440526 dated 16.06.2021 between M/s. Oyster Building Pvt. Ltd. Authorized Parson Shri. Dinesh Sharma, (the Seller) AND Smt. Shivani Agrawal W/o Shri. Avinash Agrawal (the Purchaser) Name Transfer in Revenue Records No. 1336/A-6/ 2021-22 Dated 25.11.2021, Transfer Name of M/s. Oyster Building Pvt. Ltd. Authorized Parson Shri. Dinesh Sharma, (the Seller) AND Smt. Shivani Agrawal W/o Shri. Avinash Agrawal. Passed by Court Naib Tehsildar, Tehsil Bicholi Hapsi District Indore. Approved Layout Plan of Land, Memo No. 10845 dated 29.12.2018 issued by Town & Country Planning, Indore (M.P.)
4.	Name of the Leaser (s) and his / their address (es) with Phone no. (details of share of each owner in case of joint ownership) Smt. Shivani Agrawal W/o Shri. Avinash Agrawal Address: Residential Plot No. 43, "Green Field Town", Indore Bypass Road, Gram Bihadia, Tehsil & District - Indore, PIN – 452 020, State – Madhya Pradesh, Country – India. Contact Person: Self-Visit
5.	Brief description of the property (Including Leasehold / freehold etc.)



Property:

The immovable property comprises of freehold open residential plot. The property is located in a developing area having basic infrastructure, well connected by road and train. It is located at 15.4 KM. travelling distance from Indore Junction railway station.

Nearest Landmark: Riviera Hill Resort

Land:

	As per Sale Deed, the land area is 136.00 Sq. M. equivalent to 1,464.00 Sq. Ft., which is considered for the purpose of valuation.							
6.		cation of property	aiu	auon.				
	a)	Plot No. / Survey No.	:	Plot No. 43. Survey No. 79/1.79	9/2, 80, 81 Peki, 81 Peki, 82/1/1.			
	b)	Door No.	:	-	-, -, -, -, -, -, -, -, -, -, -, -, -, -			
	c)	T.S. No. / Village	:	Gram Bihadia				
	d)	Ward / Taluka	:	Patwari Halka No. 62, Tehsil - Ir	ndore			
I	e)	Mandal / District	:	District - Indore				
7.	Pos	stal address of the property	:		en Field Town", Indore Bypass District - Indore, PIN – 452 020, try – India.			
8.	City	/ / Town	:	Town				
		sidential area	:	Yes				
	Cor	mmercial area	:	No				
	Ind	ustrial area	:	No				
9.	Cla	ssification of the area	:		/			
		igh / Middle / Poor	:	Middle Class				
	ii) l	Jrban / Semi Urban / Rural	: 1	Urban				
10.	Cor	ming under Corporation limit	:	Nagar Palika Nigam Indore				
	/ Mu	Village Panchayat / nicipality						
11.	1	ether covered under any	:	No				
	Sta	•						
	Cei	actments (e.g., Urban Land ling Act) or notified under	(.	nnovate.Cre	ate			
		ency area/ scheduled area / atonment area						
12.	In	Case it is Agricultural land,	:	N.A.				
	any	conversion to house site						
		ts is contemplated						
13.	Bou	undaries of the property		As per Actual	As per T & CP Layout Plan			
	Nor	th	:	Plot No. 42	Plot No. 42			
	Sou	uth	:	Plot No. 44	Plot No. 44			
	Eas	st	:	Plot No. 46	Plot No. 46			
	We	st	:	Colony Road	Colony Road			
14.1	Din	nensions of the site						



		1	
			A
			As per the Sale Deed
	North	:	
	South	:	8.50 M. X 16 M.
	East	:	0.00 W. 70 W.
	West	:	
14.2	Latitude, Longitude & Co- ordinates of Property	:	22°37′28.1″N 75°55′26.4″E
15.	Extent of the site	:	Land Area = 1,464.00 Sq. Ft.
			(As per Sale Deed)
16.	Extent of the site considered for	:	Land Area = 1,464.00 Sq. Ft.
	Valuation (least of 14A& 14B)		(As per Sale Deed)
17.	Whether occupied by the owner	:	Vacant plot under Owners' possession
	/ tenant? If occupied by tenant		
	since how long? Rent received		
	per month.		
	CHARACTERSTICS OF THE		
	SITE		
1.	Classification of locality	:	Located in middle class locality
2.	Development of surrounding	:	Developing Residential Area
	areas		
3.	Possibility of frequent flooding/	:	No /
	sub-merging		
4.	Feasibility to the Civic amenities	١,	All available nearby
	like School, Hospital, Bus Stop,		
	Market etc.		
5.	Level of land with topographical	:	Plain
	conditions		
6.	Shape of land	:	Rectangular
7.	Type of use to which it can be	:	Residential
	put Inink		nnovate.Create
8.	Any usage restriction	:	Residential
9.	Is plot in town planning	:	Nagar Palika Nigam Indore
40	approved layout?		1.1.29
10.	Corner plot or intermittent plot?	:	Intermittent
11.	Road facilities	:	Yes
12.	Type of road available at	:	R.C.C. Road
40	present		Many than 20 ft
13.	Width of road – is it below 20 ft.	:	More than 20 ft.
4.4	or more than 20 ft.		No
14.	Is it a Land – Locked land?	<u>:</u>	No
15.	Water potentiality	<u> </u>	N.A. as the property is an open land only
16.	Underground sewerage system	<u>.</u>	N.A. as the property is an open land only
17.	Is Power supply is available in	Ŀ	N.A. as the property is an open land only





	the site		
18.	Advantages of the site	:	Located in developed residential area
19.	Special remarks, if any like	:	No
	threat of acquisition of land		
	for publics service purposes,		
	road widening or applicability		
	of CRZ provisions		
	etc.(Distance from sea-cost /		
	tidal level must be		
	incorporated)		
Part -	- A (Valuation of land)		R
1	Size of plot	:	Land Area = 1,464.00 Sq. Ft.
			(As per Sale Deed)
	North & South	:	-
	East & West	:	-
2	Total extent of the plot	:	Land Area = 1,464.00 Sq. Ft. (As per Sale Deed)
3	Prevailing market rate (Along	:	₹ 2,000/- to ₹ 3,000/- per Sq. Ft.
	With details / reference of at		
	least two latest deals /		
	transactions with respect to adjacent properties in the areas)		
4	Guideline rate obtained from	:	₹ 7,900/- per Sq. M. i.e.
•	the Register's Office (evidence		₹ 734/- per Sq. Ft.
	thereof to be enclosed)		
5	Assessed / adopted rate of	: (₹ 2,700/- per Sq. Ft.
6	valuation Estimated value of land (A)		₹ 39,52,800/-
_	- B (Valuation of Building)	•	(35,32,000/-
1	Technical details of the building	:	
•	a) Type of Building	•	N.A. as the property is an open land only
	(Residential / Commercial	'	The state of the s
	/ Industrial) Thin!		nnovate Create
	b) Type of construction (Load		N.A. as the property is an open land only
	bearing / RCC / Steel Framed)		
	c) Year of construction		N.A. as the property is an open land only
	d) Number of floors and		N.A. as the property is an open land only
	height of each floor	•	The state of property to an open failed only
	including basement, if any		
	e) Plinth area floor-wise	:	N.A. as the property is an open land only
	f) Condition of the building	:	N.A. as the property is an open land only
	i) Exterior – Excellent, Good, Normal, Poor	:	N.A. as the property is an open land only
	ii) Interior – Excellent,	:	N.A. as the property is an open land only
	Good, Normal, Poor		
	g) Date of issue and validity of	:	Copy of Approved Layout Plan of Land, Memo No. 10845 dated
	layout of approved map		29.12.2018 issued by Town & Country Planning, Indore (M.P.)





D	7	- 4	22
Page			

h) Approved map / plan	:	has been verified.
issuing authority		
Whether genuineness or authenticity of approved map / plan is verified	••	
j) Any other comments by our empaneled valuers on authentic of approved plan	:	No

Specifications of construction (floor-wise) in respect of

	Description	l l	· · ·
Sr. No	/		R
1.	Foundation	:	N.A. as the property is an open land only
2.	Basement	:	N.A. as the property is an open land only
3.	Superstructure	:	N.A. as the property is an open land only
4.	Joinery / Doors & Windows (Please	:	N.A. as the property is an open land only
	furnish details about size of frames,		
	shutters, glazing, fitting etc. and		
	specify the species of timber		
5.	RCC Works	:	N.A. as the property is an open land only
6.	Plastering	:	N.A. as the property is an open land only
7.	Flooring, Skirting, dado	:	N.A. as the property is an open land only
8.	Special finish as marble, granite,	:	N.A. as the property is an open land only
	wooden paneling, grills etc.		
9.	Roofing including weather proof	:	N.A. as the property is an open land only
	course		
10.	Drainage)	N.A. as the property is an open land only
2.	Compound Wall	:	
2.	Height	:	Brick masonry compound wall
2.	Height Length	:	Brick masonry compound wall
	Height Length Type of construction	:	Brick masonry compound wall
3.	Height Length Type of construction Electrical installation	:	ovate.Create
	Height Length Type of construction Electrical installation Type of wiring	:	N.A. as the property is an open land only
	Height Length Type of construction Electrical installation Type of wiring Class of fittings (superior / ordinary / poor)	:	N.A. as the property is an open land only N.A. as the property is an open land only
	Height Length Type of construction Electrical installation Type of wiring Class of fittings (superior / ordinary / poor) Number of light points	:	N.A. as the property is an open land only N.A. as the property is an open land only N.A. as the property is an open land only
	Height Length Type of construction Electrical installation Type of wiring Class of fittings (superior / ordinary / poor) Number of light points Fan points	:	N.A. as the property is an open land only N.A. as the property is an open land only N.A. as the property is an open land only N.A. as the property is an open land only N.A. as the property is an open land only
	Height Length Type of construction Electrical installation Type of wiring Class of fittings (superior / ordinary / poor) Number of light points Fan points Spare plug points		N.A. as the property is an open land only N.A. as the property is an open land only N.A. as the property is an open land only N.A. as the property is an open land only N.A. as the property is an open land only N.A. as the property is an open land only
3.	Height Length Type of construction Electrical installation Type of wiring Class of fittings (superior / ordinary / poor) Number of light points Fan points Spare plug points Any other item		N.A. as the property is an open land only N.A. as the property is an open land only N.A. as the property is an open land only N.A. as the property is an open land only N.A. as the property is an open land only
	Height Length Type of construction Electrical installation Type of wiring Class of fittings (superior / ordinary / poor) Number of light points Fan points Spare plug points Any other item Plumbing installation	:	N.A. as the property is an open land only N.A. as the property is an open land only N.A. as the property is an open land only N.A. as the property is an open land only N.A. as the property is an open land only N.A. as the property is an open land only N.A. as the property is an open land only No
3.	Height Length Type of construction Electrical installation Type of wiring Class of fittings (superior / ordinary / poor) Number of light points Fan points Spare plug points Any other item Plumbing installation a) No. of water closets and their type	:	N.A. as the property is an open land only N.A. as the property is an open land only N.A. as the property is an open land only N.A. as the property is an open land only N.A. as the property is an open land only N.A. as the property is an open land only No N.A. as the property is an open land only
3.	Height Length Type of construction Electrical installation Type of wiring Class of fittings (superior / ordinary / poor) Number of light points Fan points Spare plug points Any other item Plumbing installation a) No. of water closets and their type b) No. of wash basins	:	N.A. as the property is an open land only N.A. as the property is an open land only N.A. as the property is an open land only N.A. as the property is an open land only N.A. as the property is an open land only N.A. as the property is an open land only No N.A. as the property is an open land only N.A. as the property is an open land only N.A. as the property is an open land only
3.	Height Length Type of construction Electrical installation Type of wiring Class of fittings (superior / ordinary / poor) Number of light points Fan points Spare plug points Any other item Plumbing installation a) No. of water closets and their type b) No. of wash basins c) No. of urinals	:	N.A. as the property is an open land only N.A. as the property is an open land only N.A. as the property is an open land only N.A. as the property is an open land only N.A. as the property is an open land only No N.A. as the property is an open land only No N.A. as the property is an open land only N.A. as the property is an open land only N.A. as the property is an open land only N.A. as the property is an open land only
3.	Height Length Type of construction Electrical installation Type of wiring Class of fittings (superior / ordinary / poor) Number of light points Fan points Spare plug points Any other item Plumbing installation a) No. of water closets and their type b) No. of wash basins	:	N.A. as the property is an open land only N.A. as the property is an open land only N.A. as the property is an open land only N.A. as the property is an open land only N.A. as the property is an open land only N.A. as the property is an open land only No N.A. as the property is an open land only N.A. as the property is an open land only N.A. as the property is an open land only



Page 8 of 22

	f) Any other fixtures	:	No
Part	– C (Extra Items)	:	Amount in ₹
1.	Portico	:	N.A. as the property is an open land only
2.	Ornamental front door	:	
3.	Sit out / Verandah with steel grills	:	
4.	Overhead water tank	:	
5.	Extra steel / collapsible gates	:	
	Total		
Part	– D (Amenities)	:	Amount in ₹
1.	Wardrobes	:	N.A. as the property is an open land only
2.	Glazed tiles	:	
3.	Extra sinks and bath tub	:	
4.	Marble / ceramic tiles flooring	:	
5.	Interior decorations	:	
6.	Architectural elevation works		
7.	Paneling works		
8.	Aluminum works		
9.	Aluminum hand rails		
10.	False ceiling		
	Total		
Part	– E (Miscellaneous)	:	Amount in ₹
1.	Separate toilet room	:	N.A. as the property an open land only
2.	Separate lumber room	:	
3.	Separate water tank / sump	-	
4.	Trees, gardening	:	
	Total		
Part	– F (Services)		Amount in ₹
1.	Water supply arrangements	:	N.A. as the property an open land only
2.	Drainage arrangements)(<u>vate.Create</u>
3.	Compound wall	:	-
4.	C.B. deposits, fittings etc.	:	-
5.	Pavement	:	-
	Total		-

Government Value

Particulars	Area in Sq. Ft.	Rate in ₹	Value in ₹
Land	1,464/-	734/-	10,74,576/-
Total			10,74,576/-





Total abstract of the entire property

Part – A	Land	:	39,52,800/-
Part – B	Structure	:	-
Part – C	Extra Items	:	•
Part - D	Amenities	:	•
Part – E	Miscellaneous	:	•
Part – F	Services	:	-
	Market Value	:	39,52,800/-
	Realizable Value		35,57,520/-
	Distress Sale Value	:	31,62,240/-
	Insurable value	:	N.A. as the property is an open land only
Remarks		I	

Justification for price /rate

The Market Value of the property is based on facts of markets discovered by us during our enquiries, however the government rate value in this case is less than the market value arrived by us. We are of the opinion that the value arrive by us will prove to be correct if an Auction of the subject property is carried out. As far as Market Value as per property document is concerned, it is not possible to comment on same, may be government rates are fixed by sampling during same point of time in part and whereas, Market values change every month.

In most of the cases the actual deal amount or Transaction value is not reflected in the property documents because of various Market practices. As Valuer, we always try to give a value which is correct reflection of actual transaction value irrespective of any factors in market.

Method of Valuation / Approach

Land cost can be estimated using the Sales Comparison Approach by studying recent sales of land close to the subject property, and these sales should be comparable in size and location with subject property.

As the property is Commercial land, we have adopted Comparative Sales Method / Market Approach for the purpose of valuation. The Price for similar type of property in the nearby vicinity is in the range of ₹ 2,000/- to ₹ 3,000/- per Sq. Ft. for land Considering the rate with attached report, current market conditions and use, demand and supply position, Land size, location, sustained demand for Commercial Land, all round development of Commercial and residential application in the locality etc. We estimate ₹ 2,700/- per Sq. Ft. for Land.

The saleability of the property is: Average

Likely rental values in future in: N.A. as the property is open plot.

Any likely income it may generate: N.A.





Actual Site Photographs

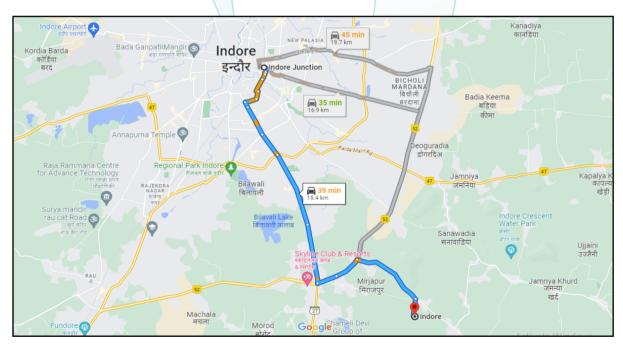


Think.Innovate.Create



Route Map of the property Site u/r





Latitude Longitude: 22°37'28.1"N 75°55'26.4"E

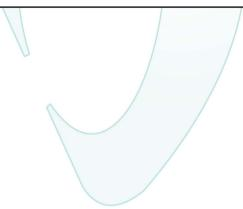
Note: The Blue line shows the route to site from nearest Railway Station (Indore Junction – 15.4 KM.)





Ready Reckoner Rate

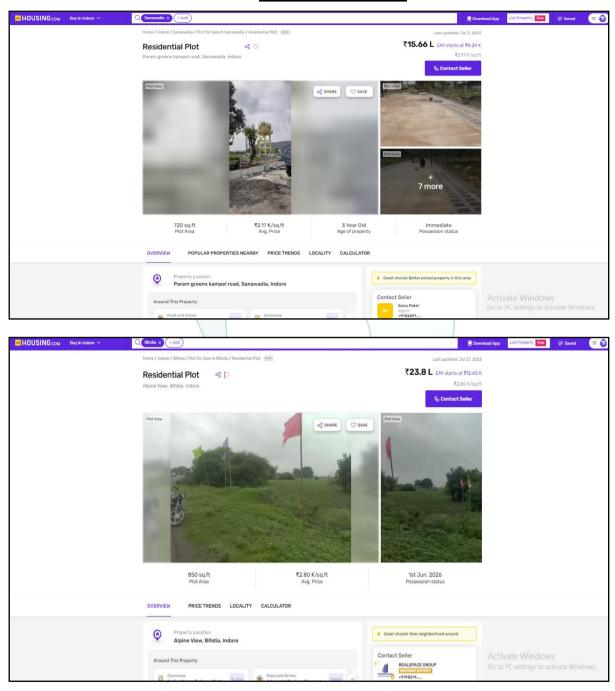
S.No Mohalla/Colony/ Society/Road/Village			BUILDING RESIDENTIAL (SQM)				BUILDING COMMERCIAL (SQM)			BUILDING MULTI(SQM)		AGRICULTURAL LAND(HECTARE)		AGRICULTURAL PLOT(SQM)			
		Residential	Commercial	Industrial	RCC	RBC	Tin shade	Kaccha kabelu	Shop	Office	Godown	Residential	Commercial	Irrigated	Un irrigated	Sub Clause wise	Sub Clau wise
(1)	(2)	(3)	(4)	(5)	(6)	(7)	(8)	(9)	(10)	(11)	(12)	(13)	(14)	(15)	(16)	(17)	(18)
							Tehsil: IN	DORE									
				Sub-Area:	PLANNIN	IG AREA,	Ward/Pat	wari Halka	PATWAR	RI HALKA	NO. 62						
3703	BIHADIYA	3600	6400	3600	15600	10000	8400	6800	19800	19400	19000	0	0	7920000	7920000	3600	640
3704	BIHADIYA ROAD PAR	4800	8500	4800	16800	11200	9600	8000	21900	21500	21100	0	0	10560000	10560000	4800	850
3705	GREEN FIELD TOWN (BIHADIYA)	7900	11900	7900	19900	14300	12700	11100	25300	24900	24500	0	0	79000000	79000000	7900	119
3706	GREEN LIFE CITY (BIHADIYA)	5300	8300	5300	17300	11700	10100	8500	21700	21300	20900	0	0	53000000	53000000	5300	830
3707	HILL VIEW RESIDENCY (BIHADIYA)	6000	9000	6000	18000	12400	10800	9200	22400	22000	21600	0	0	60000000	60000000	6000	900



Think.Innovate.Create



Price Indicators





As a result of my appraisal and analysis, it is my considered opinion that the present fair market value of the above property in the prevailing condition with aforesaid specifications is:

Particulars	Fair Market Value In (₹)	Realizable Value In (₹)	Distress Sale Value In (₹)
Residential Land	39,52,800/-	35,57,520/-	31,62,240/-

Place: Indore Date: 12.10.2023

For Vastukala Consultants (I) Pvt. Ltd.

Sharadkumar B. Chalikwar

Govt. Reg. Valuer Chartered Engineer (India) Reg. No. (N) CCIT/1-14/52/2008-09

The undersigned ha	s inspected the property detailed in the Valuati	on Report dated
•		
on	We are satisfied that the fair and reas	sonable market value of the property is
₹	(Rupees	
	only).	

Think.Innovate.Create

Date

Signature (Name of the Branch Manager with Official seal)

End	Enclosures			
	Declaration From Valuers	Attached		
	(Annexure- II)			
	Model code of conduct for	Attached		
	valuer - (Annexure III)			





Annexure-II

DECLARATION FROM VALUERS

I, hereby declare that:

- a. The information furnished in my valuation report dated 12.10.2023 is true and correct to the best of my knowledge and belief and I have made an impartial and true valuation of the property.
- b. I have no direct or indirect interest in the property valued;



- c. I/ my authorized representative have personally inspected the property on 13.09.2023 The work is not sub contracted to any other valuer and carried out by myself.
- d. I have not been convicted of any offence and sentenced to a term of Imprisonment;
- e. I have not been found guilty of misconduct in my professional capacity.
- f. I have read the Handbook on Policy, Standards and procedure for Real Estate Valuation, 2011 of the IBA and this report is in conformity to the "Standards" enshrined for valuation in the Part B of the above handbook to the best of my ability.
- g. I have read the International Valuation Standards (IVS) and the report submitted to the Bank for the respective asset class is in conformity to the "Standards" as enshrined for valuation in the IVS in "General Standards" and "Asset Standards" as applicable. The valuation report is submitted in the prescribed format of the bank.
- h. I abide by the Model Code of Conduct for empanelment of valuer in the Bank. (Annexure III A signed copy of same to be taken and kept along with this declaration)
- i. I am registered under Section 34 AB of the Wealth Tax Act, 1957.
- j. I am Chairman & Managing Director of the company, who is competent to sign this valuation report.
- k. Further, I hereby provide the following information.



Sr. No.	Particulars	Valuer comment
1.	Background information of the asset being valued;	The property owned by Smt. Shivani Agrawal W/o Shri. Avinash Agrawal as per Sale Deed Registration No. MP179092021A1440526 dated 16.06.2021
2.	Purpose of valuation and appointing authority	As per the request from Union Bank of India, A. B. Road (Khajrana) Branch to assess fair market value of the property for Banking purpose
3.	Identity of the valuer and any other experts involved in the valuation;	Sharadkumar B. Chalikwar – Govt. Regd. Valuer Dinesh Kanere – Reginal Technical Manager Somesh Nahar – Valuation Engineer Akhilesh Yadav – Technical Manager Bhupendra Sanoriya – Technical Officer
4.	Disclosure of valuer interest or conflict, if any;	We have no interest, either direct or indirect, in the property valued. Further to state that we do not have relation or any connection with property owner / applicant directly or indirectly. Further to state that we are an independent Valuer and in no way related to property owner / applicant
5.	Date of appointment, valuation date and date of report;	Date of Appointment – 13.09.2023 Valuation Date – 12.10.2023 Date of Report – 12.10.2023
6.	Inspections and/or investigations undertaken;	Physical Inspection done on 13.09.2023
7.	Nature and sources of the information used or relied upon;	 Market Survey at the time of site visit Ready Reckoner rates / Circle rates Online Price Indicators on real estate portals Enquiries with Real estate consultants
8.	Procedures adopted in carrying out the valuation and valuation standards followed;	Comparative Sales Method / Market Approach
9.	Restrictions on use of the report, if any;	This valuation is for the use of the party to whom it is addressed and for no other purpose. No responsibility is accepted to any third party who may use or rely on the whole or any part of this valuation. The valuer has no pecuniary interest that would conflict with the proper valuation of the property.
10.	Major factors that were taken into account during the valuation;	current market conditions, demand and supply position, Residential land size, location, upswing in real estate prices, sustained demand for Residential land, all round development of Commercial and residential application in the locality etc.
11.	Major factors that were not taken into account during the valuation;	Nil
12.	Caveats, limitations and disclaimers to the extent they explain or elucidate the limitations faced by valuer, which shall not be for the purpose of limiting his responsibility for the valuation report.	Attached



Assumptions, Disclaimers, Limitations & Qualifications

Value Subject to Change

The subject appraisal exercise is based on prevailing market dynamics as on 12th October 2023 and does not take into account any unforeseeable developments which could impact the same in the future.

Our Investigations

We are not engaged to carry out all possible investigations in relation to the subject property. Where in our report we identify certain limitations to our investigations, this is to enable the reliant party to instruct further investigations where considered appropriate or where we recommend as necessary prior to reliance. Vastukala Consultants India Pvt. Ltd. (VCIPL) is not liable for any loss occasioned by a decision not to conduct further investigations

Assumptions

Assumptions are a necessary part of undertaking valuations. VCIPL adopts assumptions for the purpose of providing valuation advise because some matters are not capable of accurate calculations or fall outside the scope of our expertise, or out instructions. The reliant party accepts that the valuation contains certain specific assumptions and acknowledge and accept the risk of that if any of the assumptions adopted in the valuation are incorrect, then this may have an effect on the valuation.

Information Supplied by Others

The appraisal is based on the information provided by the client. The same has been assumed to be correct and has been used for appraisal exercise. Where it is stated in the report that another party has supplied information to VCIPL, this information is believed to be reliable but VCIPL can accept no responsibility if this should prove not to be so.

Future Matters

To the extent that the valuation includes any statement as to a future matter, that statement is provided as an estimate and/or opinion based on the information known to VCIPL at the date of this document. VCIPL does not warrant that such statements are accurate or correct.

Map and Plans Think.Innovate.Create

Any sketch, plan or map in this report is included to assist the reader while visualising the property and assume no responsibility in connection with such matters.

Site Details

Based on inputs received from Client's representative and site visit conducted, we understand that the subject property is currently a contiguous land parcel admeasuring **1,464.00 Sq. Ft.** It is a leasehold land in the name of **Smt. Shivani Agrawal W/o Shri. Avinash Agrawal.** Further, VCIPL has assumed that the subject property is free from any encroachment and is available as on the date of the appraisal.





Property Title

Based on our discussion with the Client, we understand that the subject property is owned by Smt. Shivani Agrawal W/o Shri. Avinash Agrawal. For the purpose of this appraisal exercise, we have assumed that the subject property has a clear title and is free from any encumbrances, disputes and claims. VCIPL has made no further enquiries with the relevant local authorities in this regard and does not certify the property as having a clear and marketable title. Further, no legal advice regarding the title and Leaser ship of the subject property has been obtained for the purpose of this appraisal exercise. It has been assumed that the title deeds are clear and marketable.

Environmental Conditions

We have assumed that the subject property is not contaminated and is not adversely affected by any existing or proposed environmental law and any processes which are carried out on the property are regulated by environmental legislation and are properly licensed by the appropriate authorities.

Town Planning

The permissible land use, zoning, achievable FSI, area statement adopted for purpose of this valuation is based on the information provided by the Client's representative and the same has been adopted for this valuation purpose. VCIPL has assumed the same to be correct and permissible. VCIPL has not validated the same from any authority.

Area

Based on the information provided by the Client, we understand that the subject property is a contiguous land parcel admeasuring 1,464.00 Sq. Ft.

Condition & Repair

In the absence of any information to the contrary, we have assumed that there are no abnormal ground conditions, nor archaeological remains present which might adversely affect the current or future occupation, development or value of the property. The property is free from rat, infestation, structural or latent defect. No currently known deleterious or hazardous materials or suspect techniques will be used in the construction of or subsequent alteration or additions to the property and comments made in the property details do not purport to express an opinion about, or advise upon, the condition of uninspected parts and should not be taken as making an implied representation or statement about such parts VOTE. CTEOTE

Valuation Methodology

For the purpose of this valuation exercise, the valuation methodology used is Direct Comparison Approach Method and proposed Current Use / Existing Use premise is considered for this assignment.

The Direct Comparison Approach involves a comparison of the property being valued to similar properties that have actually been sold in arms - length transactions or are offered for sale. This approach demonstrates what buyers have historically been willing to pay (and sellers willing to accept) for similar properties in an open and competitive market and is particularly useful in estimating the value of the land and properties that are typically traded on a unit basis.

In case of inadequate recent transaction activity in the subject micro-market, the appraiser would collate details of older transactions. Subsequently, the appraiser would analyse rental / capital value trends in the subject micro-market in order to calculate the percentage increase / decrease in values since the date of the identified transactions. This percentage would then be adopted to project the current value of the same.





Where reliance has been placed upon external sources of information in applying the valuation methodologies, unless otherwise specifically instructed by Client and/or stated in the valuation, VCIPL has not independently verified that information and VCIPL does not advise nor accept it as reliable. The person or entity to whom the report is addressed acknowledges and accepts the risk that if any of the unverified information in the valuation is incorrect, then this may have an effect on the valuation.

Not a Structural Survey

We state that this is a valuation report and not a structural survey

Other

All measurements, areas and ages quoted in our report are approximate

Legal

We have not made any allowances with respect to any existing or proposed local legislation relating to taxation on realization of the sale value of the subject property. VCIPL is not required to give testimony or to appear in court by reason of this appraisal report, with reference to the property in question, unless arrangement has been made thereof. Further, no legal advice on any aspects has been obtained for the purpose of this appraisal exercise

Property specific assumptions

Based on inputs received from the client and site visit conducted, we understand that the subject property is currently contiguous land parcel admeasuring 1,464.00 Sq. Ft.

ASSUMPTIONS, CAVEATS, LIMITATION AND DISCLAIMERS

- 1. We assume no responsibility for matters of legal nature affecting the property appraised or the title thereto, nor do we render our opinion as to the title, which is assumed to be good and marketable.
- 2. The property is valued as though under responsible ownership.
- 3. It is assumed that the property is free of liens and encumbrances.
- 4. It is assumed that there are no hidden or unapparent conditions of the subsoil or structure that would render it more or less valuable. No responsibility is assumed for such conditions or for engineering that might be required to discover such factors.
- 5. There is no direct/ indirect interest in the property valued.
- 6. The rates for valuation of the property are in accordance with the Govt. approved rates and prevailing market rates



MODEL CODE OF CONDUCT FOR VALUERS

(Adopted in line with Companies (Registered Valuers and Valuation Rules, 2017))

All valuers empanelled with bank shall strictly adhere to the following code of conduct:

Integrity and Fairness

- 1. A valuer shall, in the conduct of his/its business, follow high standards of integrity and fairness in all his/its dealings with his/its clients and other valuers.
- 2. A valuer shall maintain integrity by being honest, straightforward, and forthright in all professional relationships.
- 3. A valuer shall endeavour to ensure that he/it provides true and adequate information and shall not misrepresent any facts or situations.
- 4. A valuer shall refrain from being involved in any action that would bring disrepute to the profession.
- 5. A valuer shall keep public interest foremost while delivering his services.

Professional Competence and Due Care

- 6. A valuer shall render at all times high standards of service, exercise due diligence, ensure proper care and exercise independent professional judgment.
- 7. A valuer shall carry out professional services in accordance with the relevant technical and professional standards that may be specified from time to time.
- 8. A valuer shall continuously maintain professional knowledge and skill to provide competent professional service based on up-to-date developments in practice, prevailing regulations / guidelines and techniques.
- 9. In the preparation of a valuation report, the valuer shall not disclaim liability for his/its expertise or deny his/its duty of care, except to the extent that the assumptions are based on statements of fact provided by the company or its auditors or consultants or information available in public domain and not generated by the valuer.
- 10. A valuer shall not carry out any instruction of the client insofar as they are incompatible with the requirements of integrity, objectivity and independence.
- 11. A valuer shall clearly state to his client the services that he would be competent to provide and the services for which he would be relying on other valuers or professionals or for which the client can have a separate arrangement with other valuers.

Independence and Disclosure of Interest

12. A valuer shall act with objectivity in his/its professional dealings by ensuring that his/its decisions





are made without the presence of any bias, conflict of interest, coercion, or undue influence of any party, whether directly connected to the valuation assignment or not.

- 13. A valuer shall not take up an assignment if he/it or any of his/its relatives or associates is not independent in terms of association to the company.
- 14. A valuer shall maintain complete independence in his/its professional relationships and shall conduct the valuation independent of external influences.
- 15. A valuer shall wherever necessary disclose to the clients, possible sources of conflicts of duties and interests, while providing unbiased services.
- 16. A valuer shall not deal in securities of any subject company after any time when he/it first becomes aware of the possibility of his / its association with the valuation, and in accordance with the Securities and Exchange Board of India (Prohibition of Insider Trading)Regulations,2015 or till the time the valuation report becomes public, whichever is earlier.
- 17. A valuer shall not indulge in "mandate snatching" or offering "convenience valuations" in order to cater to a company or client's needs.
- 18. As an independent valuer, the valuer shall not charge success fee. (Success fees may be defined as a compensation / incentive paid to any third party for successful closure of transaction. In this case, approval of credit proposals).
- 19. In any fairness opinion or independent expert opinion submitted by a valuer, if there has been a prior engagement in an unconnected transaction, the valuer shall declare the association with the company during the last five years.

Confidentiality

20. A valuer shall not use or divulge to other clients or any other party any confidential information about the subject company, which has come to his / its knowledge without proper and specific authority or unless there is a legal or professional right or duty to disclose.

Information Management Think.Innovate.Create

- 21. A valuer shall ensure that he/ it maintains written contemporaneous records for any decision taken, the reasons for taking the decision, and the information and evidence in support of such decision. This shall be maintained so as to sufficiently enable a reasonable person to take a view on the appropriateness of his /its decisions and actions.
- 22. A valuer shall appear, co-operate and be available for inspections and investigations carried out by the authority, any person authorised by the authority, the registered valuers organisation with which he/it is registered or any other statutory regulatory body.
- 23. A valuer shall provide all information and records as may be required by the authority, the Tribunal, Appellate Tribunal, the registered valuers organisation with which he/it is registered, or any other statutory regulatory body.
- 24. A valuer while respecting the confidentiality of information acquired during the course of performing





professional services, shall maintain proper working papers for a period of three years or such longer period as required in its contract for a specific valuation, for production before a regulatory authority or for a peer review. In the event of a pending case before the Tribunal or Appellate Tribunal, the record shall be maintained till the disposal of the case.

Gifts and hospitality:

- 25. A valuer or his / its relative shall not accept gifts or hospitality which undermines or affects his independence as a valuer.
 - Explanation: For the purposes of this code the term 'relative' shall have the same meaning as defined in clause (77) of Section 2 of the Companies Act, 2013 (18 of 2013).
- 26. A valuer shall not offer gifts or hospitality or a financial or any other advantage to a public servant or any other person with a view to obtain or retain work for himself / itself, or to obtain or retain an advantage in the conduct of profession for himself / itself.

Remuneration and Costs.

- 27. A valuer shall provide services for remuneration which is charged in a transparent manner, is a reasonable reflection of the work necessarily and properly undertaken, and is not inconsistent with the applicable rules.
- 28. A valuer shall not accept any fees or charges other than those which are disclosed in a written contract with the person to whom he would be rendering service.

Occupation, employability and restrictions.

- 29. A valuer shall refrain from accepting too many assignments, if he/it is unlikely to be able to devote adequate time to each of his/ its assignments.
- 30. A valuer shall not conduct business which in the opinion of the authority or the registered valuer organisation discredits the profession.

Think.Innovate.Create

For Vastukala Consultants (I) Pvt. Ltd.

Sharadkumar B. Chalikwar

Govt. Reg. Valuer Chartered Engineer (India) Reg. No. (N) CCIT/1-14/52/2008-09



