

Valuation Report of the Immovable Property



Details of the property under consideration:

Name of Proposed Purchaser: Shri. Satish Yadunath Shukla & Sau. Reeta Shukla.

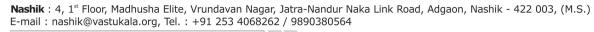
Name of Owner: Shri. Kanhaiyalal Prakash Patil & Sau. Kamini Kanhaiyalal Patil.

Residential Flat No. 17, Fourth Floor, B - Wing, **"Gokul Gram Co - Op. Housing Society"**, Survey No. 207 / 1 / 2, Plot No. 75 to 78, Behind Rudra Residency, Banarasi Nagar, Hirawadi Road, Panchavati, Village – Nashik, Taluka & District - Nashik, PIN Code – 422 003, State – Maharashtra, Country – India.

Longitude Latitude: 20°01'09.5"N 73°48'43.0"E

Valuation Done for: Union Bank of India Gangapur Road Branch

Shree Ganesh Avenue, Chunchale Road, Nashik - 422 013, State – Maharashtra, Country – India.



 Our Pan India Presence at :

 Mumbai
 Pune
 Aurangabad
 Pune
 Pune
 Rajkot
 Thane
 Punded
 Indore
 Raipur
 Delhi NCR
 Nashik
 Ahmedabad
 Pune
 Aurangabad
 Pune
 Pune

www.vastukala.org

- Regd. Office : B1-001, U/B Floor, Boomerang, Chandivali Farm Road, Andheri (East), Mumbai - 400 072, (M.S.), INDIA
- 🖀 TeleFax: +91 22 28371325/24
- 🖂 mumbai@vastukala.org





Page2 of 23 Vastu/Nashik/08/2023/3100/2302033 12/04-179-RYSH Date 12.08.2023

VALUATION OPINION REPORT

This is to certify that the property bearing Residential Flat No. 17, Fourth Floor, B - Wing, "Gokul Gram Co - Op. Housing Society", Survey No. 207/ 1/ 2, Plot No. 75 to 78, Behind Rudra Residency, Banarasi Nagar, Hirawadi Road, Panchavati, Village - Nashik, Taluka & District - Nashik, PIN Code - 422 003, State - Maharashtra, Country - India belongs to Name of Owner: Shri. Kanhaiyalal Prakash Patil & Sau. Kamini Kanhaiyalal Patil. Name of Proposed Purchaser: Shri. Satish Yadunath Shukla & Sau. Reeta Shukla.

Boundaries of the property:

Boundaries	Building	Flat
North	Open plot	Flat No. B-16
South	Road	Marginal Space
East	Building	Passage/ Staircase/ Flat No. B-18
West	Open Plot	Marginal Space

Considering various parameters recorded, existing economic scenario, and the information that is available with reference to the development of neighborhood and method selected for valuation, we are of the opinion that, the property premises can be assessed and valued for this particular purpose at₹25,60,000.00 (Rupees Twenty

Five Lakh Sixty Thousand Only).

The valuation of the property is based on the documents produced by the concern. Legal aspects have not been taken into considerations while preparing this valuation report.

Hence certified

www.vastukala.org



C.M.D.

Auth. Sign

Sharadkumar B. Chalikwar Govt. Reg. Valuer Chartered Engineer (India) Reg. No. (N) CCIT/1-14/52/2008-09 Encl: Valuation report.

> Nashik : 4, 1st Floor, Madhusha Elite, Vrundavan Nagar, Jatra-Nandur Naka Link Road, Adgaon, Nashik - 422 003, (M.S.) E-mail : nashik@vastukala.org, Tel. : +91 253 4068262 / 9890380564

Our Pan India Presence at : Mumbai 💡 Aurangabad **Pune** 💡 Rajkot 💡 Raipur Nanded 💡 Indore Thane 💡 Nashik 🕈 Ahmedabad 💡 Jaipur Delhi NCR

- Read. Office : B1-001, U/B Floor, Boomerang, Chandivali Farm Road, Andheri (East), Mumbai - 400 072, (M.S.), INDIA
- TeleFax: +91 22 28371325/24
- 🖂 mumbai@vastukala.org

Page3 of 23

Vastukala Consultants (I) Pvt. Ltd.

B1-001, U/B Floor, **Boomerang**, Chandivali Farm Road, Powai, Andheri (East), Mumbai – 400 072.

To,

The Branch Manager Union Bank of India Gangapur Road Branch

Shree Ganesh Avenue, Chunchale Road, Nashik - 422 013, State – Maharashtra, Country – India.

VALUATION REPORT (IN RESPECT OF FLAT)

Ι	General	\bigcirc (R)
1.	Purpose for which the valuation is made	: To assess fair market value of the property for Bank Loan Purpose.
2.	a) Date of inspection	: 09.08.2023
	b) Date on which the valuation is made	: 12.08.2023
3.	List of documents produced for perusal	
4	 Reeta Shukla (Proposed Purchaser) an Patil (Owner) Copy of Seller Registered Sale Deed No Copy of Commencement Certificate No Nashik Municipal Corporation, Nashik. Copy of Approved Building Plan Accordated 09.01.2014 issued by Executive F Copy of Occupancy Certificate No. NN Municipal Corporation, Nashik. 	. LND/ BP/ Panch/ C-1/ 817/ 4552 dated 09.01.2014 issued by ompanying Commencement Certificate No. C-1 / 817 / 4552 Engineer Town Planning Nashik Municipal Corporation. IRV / C-1 / 24617 / 2019 dated 29.06.2019 issued by Nashik er No.049017744843 dated 20.06.2023 in the Name of Mr. E.D.C.L.





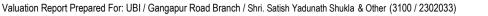
5. Brief description of the property (Including Leasehold / freehold etc.) 1 The property is a residential flat is located on Fourth floor. As per Approved Building Plan, the composition of flat is Living + bedroom + Kitchen + Toilet + Balcony + Passage (is.1BHK). 6. Location of property 1 a) Plot No. / Survey No. 1 b) Door No. 2 c) C.T.S. No. / Village 2 d) Ward / Taluka 1 e) Mandal / District 2 g) Approved map / plan 2 f) Date of issue and validity of layout of approved map / plan 2 f) Approved map / plan 2 h) Whether genuineness or authentic of approved map / plan is verified 1 i) Any other comments by our empanelled valuers on authentic of approved plan 1 7. Postal address of the property 1 8. City / Town 1 8. City / Town 1 8. City / Town 1 9. Aproved map / plan is verified 1 1) Any other comments by our enpanelled valuers on authentic of approved plan 1 </th <th></th> <th></th> <th>epared For: UBI/ Gangapur Road Branch / Snri. Satish Ya</th> <th></th> <th>Joint Ownership</th>			epared For: UBI/ Gangapur Road Branch / Snri. Satish Ya		Joint Ownership
Leasehold / freehold etc.) floor. As per Approved Building Plan, the composition of flat is Living + bedroom + Kitchen + Toilet + Balcony + Passage (i.e.1BHK). The property is at 11.3 Km. travelling distance from Nashik Road Railway Station. a) Plot No. / Survey No. b) Door No. c) C.T.S. No. / Village d) Ward / Taluka e) Mandal / District e) Mandal / District f) Date of issue and validity of layout of issue flaw therein the property is issue and validity of layout of	5	Brief	description of the property (Including		
Asshik Road Railway Station. Asshik Road Railway Station. Landmark: Behind Rudra Residency. 6. Location of property a) Plot No. / Survey No. b) Door No. c) C.T.S. No. / Village d) Ward / Taluka e) Mandal / District ii) Date of issue and validity of layout of approved map / plan g) Approved map / plan g) Approved map / plan issuing authority i) Wether genuineness or authenticity of approved map / plan is verified ii) Any other comments by our empanelled valuers on authentic of approved plan r. Postal address of the property f. Residential Flat No. 17, Fourth Floor, B - Wing, "Gokul Gram Co - Op. Housing Society", Survey No. 207/ 1/ 2, Plot No. 75 to 78, Behind Rudra Residency, Baarasi Nagar, Hirawadi Road, Pachavati, Village - Nashik, Taluka & District - Nashik, PlN Code - 422 003, State - Maharashtra, Country - India 8. City / Town ves Residential area No ii) Urban / Semi Urban / Rural Widel Class ii) Urban / Semi Urban / Rural Widel Class ii) Urban / Semi Urban / Rural Widel Class ii) Urban / Semi Ur	5.				floor. As per Approved Building Plan, the composition of flat is Living + bedroom + Kitchen + Toilet + Balcony +
6. Location of property : a) Plot No. / Survey No. : b) Door No. : c) C.T.S. No. / Village : d) Ward / Tatuka : Tatuka – Nashik e) Mandal / District : District – Nashik f) Date of issue and validity of layout of approved map / plan : Corp. of Approved Building Plan Accompanying Commencement Certificate No. C-1 / 817 / 4552 dated g) Approved map / plan issuing authority : O9.01.2014 issued by Executive Engineer Town Planning Nashik Municipal Corporation. h) Whether genuineness or authenticity of approved map / plan is verified : Yes ii) Any other comments by our empanelled valuers on authentic of approved plan : Residential Flat No. 17, Fourth Floor, B - Wing, "Gokul Gram Co-Op. Housing Society", Survey No. 2071 / 1/ 2, Plot No. 75 to 78, Behind Rudra Residency, Banarasi Nagar, Hirawadi Road, Panchavati, Village - Nashik, Tatuka & District - Nashik, PIN Code - 422 003, State - Maharashtra, County - India 8. City / Town : Yes Commercial area : No Industrial area : No 9. Classification of the area : <t< td=""><td></td><td colspan="3"></td><td></td></t<>					
a) Plot No. / Survey No. : Survey No. 207/ 1/2, Plot No. 75 to 78 b) Door No. : Residential Flat No. 17 c) C.T.S. No. / Village ? Village – Nashik d) Ward / Taluka : Taluka – Nashik e) Mandal / District : District – Nashik e) Mandal / District : District – Nashik f) Date of issue and validity of layout of i approved map / plan issuing authority : Commencement Certificate No. C-1 / 817 / 4552 dated g) Approved map / plan issuing authority : Op 01.2014 issued by Executive Engineer Town Planning Nashik Municipal Corporation. h) Whether genuineness or authentic of approved map / plan is verified : Yes i) Any other comments by our empanelled valuers on authentic of approved plan No 7. Postal address of the property : Residential Flat No. 17, Fourth Floor, B - Wing, "Gokul Gram Co - Op. Housing Society", Survey No. 207/ 1/ 2, Plot No. 75 to 78, Behind Rudra Residency, Banarasi Nagar, Hirawadi Road, Panchavati, Village – Nashik, Taluka & District - Nashik, PlN Code – 422 003, State – Maharashtra, Country – India 8. City / Town V Mashik C r C C C C C Manashik, C r C C C C C Manashik, C r C C C C C Manashik<					Landmark: Behind Rudra Residency.
b) Door No. : Residential Flat No. 17 c) C.T.S. No. / Village / Village – Nashik d) Ward / Taluka : Taluka – Nashik e) Mandal / District : District – Nashik f) Date of issue and validity of layout of approved map / plan : District – Nashik g) Approved map / plan : Copy of Approved Building Plan Accompanying Commencement Certificate No. C-1 / 817 / 4552 dated g) Approved map / plan issuing authority : 09.01.2014 issued by Executive Engineer Town Planning Nashik Municipal Corporation. h) Whether genuineness or authenticity of approved plan : Yes i) Any other comments by our empanelled valuers on authentic of approved plan : Residential Flat No. 17, Fourth Floor, B - Wing, "Gokul Gram Co - Op. Housing Society", Survey No. 2071 /1 2, Plot No. 75 to 78, Behind Rudra Residency, Banarasi Nagar, Hirawadi Road, Panchavati, Village – Nashik, Taluka & District - Nashik, PIN Code – 422 003, State – Maharashtra, Country – India 8. City / Town : Yes commercial area : No 9. Classification of the area : i) High / Middle / Poor : Middle Class	6.	Loca	tion of property	:	
c) C.T.S. No. / Village ? Village – Nashik d) Ward / Taluka : Taluka – Nashik e) Mandal / District : District – Nashik f) Date of issue and validity of layout of approved map / plan : Dotto fissue and validity of layout of approved map / plan issuing authority : Dotto fissue and validity of layout of approved map / plan issuing authority : Ocommencement Certificate No. C-1 / 817 / 4552 dated 09.01.2014 issued by Executive Engineer Town Planning Nashik Municipal Corporation. h) Whether genuineness or authenticity : Yes Planning Nashik Municipal Corporation. i) Any other comments by our empanelled valuers on authentic of approved plan No No 7. Postal address of the property : Residential Flat No. 17, Fourth Floor, B - Wing, "Gokul Gram Co - Op. Housing Society", Survey No. 207/ 1/ 2, Plot No. 75 to 78, Behind Rudar Residency, Banarasi Nagar, Hirawadi Road, Panchavati, Village – Nashik, Taluka & District - Nashik, PIN Code – 422 003, State – Maharashtra, Country – India 8. City / Town vishik Ves Commercial area : No Industrial area : No 9. Classification of the area : ii) Urban / Semi Ur		a)	Plot No. / Survey No.	:	Survey No. 207/ 1/2, Plot No. 75 to 78
d) Ward / Taluka : Taluka – Nashik e) Mandal / District : District – Nashik f) Date of issue and validity of layout of approved map / plan : Copy of Approved Building Plan Accompanying Commencement Certificate No. C-1 / 817 / 4552 dated 09.01.2014 issued by Executive Engineer Town Planning Nashik Municipal Corporation. h) Whether genuineness or authenticity of approved map / plan is verified : Yes ii) Any other comments by our empanelled valuers on authentic of approved plan : Residential Flat No. 17, Fourth Floor, B - Wing, "Gokul Gram Co - Op. Housing Society", Survey No. 207/ 1/ 2, Plot No. 75 to 78, Behind Rudra Residency, Banarasi Nagar, Hirawadi Road, Panchavati, Village – Nashik, Taluka & District - Nashik, PlN Code – 422 003, State – Maharashtra, Country – India 8. City / Town Yes Madustrial area i) Hindustrial area : No g Commercial area : No ii) Urban / Semi Urban / Rural : No 9. Classification of the area : No 10. Coming under Corporation limit / Village : Widdle Class ii) Urban / Semi Urban / Rural : Urban 10. Coming under C		b)	Door No.	:/	Residential Flat No. 17
e) Mandal / District : District – Nashik f) Date of issue and validity of layout of approved map / plan : Copy of Approved Building Plan Accompanying Commencement Certificate No. C-1 / 817 / 4552 dated g) Approved map / plan issuing authority : 09.01.2014 issued by Executive Engineer Town Planning Nashik Municipal Corporation. h) Whether genuineness or authenticity of approved map / plan is verified : Yes ii) Any other comments by our empanelled valuers on authentic of approved plan No 7. Postal address of the property : Residential Flat No. 17, Fourth Floor, B - Wing, "Cokul Gram Co - Op. Housing Society", Survey No. 2071 /1 2, Plot No. 75 to 78, Behind Rudra Residency, Banarasi Nagar, Hirawadi Road, Panchavati, Village – Nashik, Taluka & District - Nashik, PlN Code – 422 003, State – Maharashtra, Country – India 8. City / Town ves No 9. Classification of the area : No 9. Classification of the area : No 9. Classification of the area : Widdle Class ii) Urban / Semi Urban / Rural : Urban No 10. Coming under Corporation limit / Village : Nildle Class ii) Urban / Semi		C)	C.T.S. No. / Village	/	Village – Nashik
f) Date of issue and validity of layout of approved map / plan : Copy of Approved Building Plan Accompanying Commencement Certificate No. C-1 / 817 / 4552 dated g) Approved map / plan issuing authority : 09.01.2014 issued by Executive Engineer Town Planning Nashik Municipal Corporation. h) Whether genuineness or authenticity of approved map / plan is verified : Yes i) Any other comments by our empanelled valuers on authentic of approved plan No 7. Postal address of the property : Residential Flat No. 17, Fourth Floor, B - Wing, "Cokul Gram Co - Op. Housing Society", Survey No. 2071 /1 2, Plot No. 75 to 78, Behind Rudra Residency, Banarasi Nagar, Hirawadi Road, Panchavati, Village – Nashik, Taluka & District - Nashik, PIN Code – 422 003, State – Maharashtra, Country – India 8. City / Town Ves Commercial area : No industrial area : No 9. Classification of the area : i) High / Middle / Poor : Middle Class ii) Urban / Semi Urban / Rural : Urban 10. Coming under Corporation limit / Village : Ashik Municipal Corporation : Village - Nashik 11. Whether covered under any State / Central Govt. enactme		d)	Ward / Taluka	:	Taluka – Nashik
approved map / plan Commencement Certificate No. C-1 / 817 / 4552 dated g) Approved map / plan issuing authority : h) Whether genuineness or authenticity of approved map / plan is verified : i) Any other comments by our empanelled valuers on authentic of approved plan : 7. Postal address of the property : Residential Flat No. 17, Fourth Floor, B - Wing, "Cokul Gram Co - Op. Housing Society", Survey No. 2071 // 2, Plot No. 75 to 78, Behind Rudra Residency, Banarasi Nagar, Hirawadi Road, Panchavati, Village – Nashik, Tatluka & District - Nashik, PIN Code – 422 003, State – Maharashtra, Country – India 8. City / Town V Našhik Ves Commercial area : No 9. Classification of the area : No 9. Classification of the area : No 10. Coming under Corporation limit / Village Panchayat / Municipality : Village - Nashik Nashik Municipal Corporation 11. Whether covered under any State / Central Govt. enactments (e.g., Urban Land Ceiling Act) or notified under agency area/ scheduled area / cantonment area : No		e)	Mandal / District	:	District – Nashik
g) Approved map / plan issuing authority : 09.01.2014 issued by Executive Engineer Town Planning Nashik Municipal Corporation. h) Whether genuineness or authenticity of approved map/ plan is verified : Yes i) Any other comments by our empanelled valuers on authentic of approved plan No 7. Postal address of the property : Residential Flat No. 17, Fourth Floor, B - Wing, "Gokul Gram Co - Op. Housing Society", Survey No. 207/ 1/2, Plot No. 75 to 78, Behind Rudra Residency, Banarasi Nagar, Hirawadi Road, Panchavati, Village – Nashik, Taluka & District - Nashik, PIN Code – 422 003, State – Maharashtra, Country – India 8. City / Town : Yes Commercial area : No 9. Classification of the area : No 9. Classification of the area : Urban 10. Coming under Corporation limit / Village Panchayat / Municipality : Urban 11. Whether covered under any State / Central Govt. enactments (e.g., Urban Land Ceiling Act) or notified under agency area/ scheduled area / cantonment area : No		f)	Date of issue and validity of layout of	:	
Image: Second Structure Planning Nashik Municipal Corporation. Image: Note Structure Planning Nashik Municipal Corporation. Image: Note Structure Image: Note Structure Image: Note Structure			approved map / plan		Commencement Certificate No. C-1 / 817 / 4552 dated
h) Whether genuineness or authenticity of approved map/ plan is verified : Yes i) Any other comments by our empanelled valuers on authentic of approved plan No 7. Postal address of the property : Residential Flat No. 17, Fourth Floor, B - Wing, "Gokul Gram Co - Op. Housing Society", Survey No. 207/ 1/ 2, Plot No. 75 to 78, Behind Rudra Residency, Banarasi Nagar, Hirawadi Road, Panchavati, Village – Nashik, Taluka & District - Nashik, PIN Code – 422 003, State – Maharashtra, Country – India 8. City / Town V Nashik Center Residential area : Yes Commercial area : No 9. Classification of the area : i) High / Middle / Poor : Middle Class ii) Urban / Semi Urban / Rural : Urban 10. Coring under Corporation limit / Village : Panchayat / Municipality : Village - Nashik 11. Whether covered under any State / Central : Govt. enactments (e.g., Urban Land Ceiling Act) or notified under agency area/ scheduled area / cantonment area :		g)	Approved map / plan issuing authority	:	
i) Any other comments by our empanelled valuers on authentic of approved plan No 7. Postal address of the property : Residential Flat No. 17, Fourth Floor, B - Wing, "Gokul Gram Co - Op. Housing Society", Survey No. 207/ 1/2, Plot No. 75 to 78, Behind Rudra Residency, Banarasi Nagar, Hirawadi Road, Panchavati, Village – Nashik, Taluka & District - Nashik, PIN Code – 422 003, State – Maharashtra, Country – India 8. City / Town V Nashik Creeded Residential area : Yes Commercial area : No i) High / Middle / Poor : Middle Class ii) Urban / Semi Urban / Rural : Urban 10. Coming under Corporation limit / Village : Village - Nashik Panchayat / Municipality : Village - Nashik 11. Whether covered under any State / Central Govt. enactments (e.g., Urban Land Ceiling Act) or notified under agency area/ scheduled area / cantonment area : No					
i) Any other comments by our empanelled valuers on authentic of approved plan No 7. Postal address of the property : Residential Flat No. 17, Fourth Floor, B - Wing, "Gokul Gram Co - Op. Housing Society", Survey No. 207/ 1/2, Plot No. 75 to 78, Behind Rudra Residency, Banarasi Nagar, Hirawadi Road, Panchavati, Village – Nashik, Taluka & District - Nashik, PIN Code – 422 003, State – Maharashtra, Country – India 8. City / Town V Nashik Creedee 8. City / Town V Nashik Creedee 9. Classification of the area : No 10. Coming under Corporation limit / Village : Wildle Class ii) Urban / Semi Urban / Rural : Urban 10. Coming under Corporation limit / Village : No 11. Whether covered under any State / Central Govt. enactments (e.g., Urban Land Ceiling Act) or notified under agency area/ scheduled area / cantonment area : No		h)		:	Yes
 empanelled valuers on authentic of approved plan Postal address of the property Residential Flat No. 17, Fourth Floor, B - Wing, "Gokul Gram Co - Op. Housing Society", Survey No. 207/ 1/ 2, Plot No. 75 to 78, Behind Rudra Residency, Banarasi Nagar, Hirawadi Road, Panchavati, Village – Nashik, Taluka & District - Nashik, PIN Code – 422 003, State – Maharashtra, Country – India City / Town Residential area Yes Commercial area No Industrial area No Classification of the area Widdle Class Urban / Semi Urban / Rural Urban Coming under Corporation limit / Village Panchayat / Municipality Whether covered under any State / Central Govt. enactments (e.g., Urban Land Ceiling Act) or notified under agency area/ scheduled area / cantonment area 					
approved plan Amount of the property Residential Flat No. 17, Fourth Floor, B - Wing, "Gokul Gram Co - Op. Housing Society", Survey No. 207/ 1/ 7. Postal address of the property Residential Flat No. 17, Fourth Floor, B - Wing, "Gokul Gram Co - Op. Housing Society", Survey No. 207/ 1/ 7. Postal address of the property Residential Flat No. 17, Fourth Floor, B - Wing, "Gokul Gram Co - Op. Housing Society", Survey No. 207/ 1/ 7. Postal address of the property Residential Flat No. 75 to 78, Behind Rudra Residency, Banarasi Nagar, Hirawadi Road, Panchavati, Village – Nashik, Taluka & District - Nashik, PIN Code – 422 003, State – Maharashtra, Country – India 8. City / Town V Residential area Yes Commercial area No 9. Classification of the area No 9. Classification of the area Urban 10. Coming under Corporation limit / Village Village - Nashik Panchayat / Municipality Village - Nashik Nashik Municipal Corporation 11. Whether covered under any State / Central Govt. enactments (e.g., Urban Land Ceiling Act) or notified under agency area/ scheduled area / cantonment area No		i)			No
7. Postal address of the property : Residential Flat No. 17, Fourth Floor, B - Wing, "Gokul Gram Co - Op. Housing Society", Survey No. 207/ 1/ 2. Plot No. 75 to 78, Behind Rudra Residency, Banarasi Nagar, Hirawadi Road, Panchavati, Village – Nashik, Taluka & District - Nashik, PIN Code – 422 003, State – Maharashtra, Country – India 8. City / Town V Nashik Residential area : Yes Commercial area : No 9. Classification of the area : i) High / Middle / Poor : Middle Class ii) Urban / Semi Urban / Rural : Urban 10. Coming under Corporation limit / Village Panchayat / Municipality : Village - Nashik Nashik Municipal Corporation 11. Whether covered under any State / Central Govt. enactments (e.g., Urban Land Ceiling Act) or notified under agency area/ scheduled area / cantonment area : No					
Gram Co - Op. Housing Society", Survey No. 207/ 1/ 2, Plot No. 75 to 78, Behind Rudra Residency, Banarasi Nagar, Hirawadi Road, Panchavati, Village – Nashik, Taluka & District - Nashik, PIN Code – 422 003, State – Maharashtra, Country – India 8. City / Town V Residential area : Yes Commercial area : No 9. Classification of the area : i) High / Middle / Poor : Middle Class ii) Urban / Semi Urban / Rural : Urban 10. Coming under Corporation limit / Village Panchayat / Municipality : Village - Nashik Nashik Municipal Corporation 11. Whether covered under any State / Central Govt. enactments (e.g., Urban Land Ceiling Act) or notified under agency area/ scheduled area / cantonment area : No	7				
2, Plot No. 75 to 78, Behind Rudra Residency, Banarasi Nagar, Hirawadi Road, Panchavati, Village – Nashik, Taluka & District - Nashik, PIN Code – 422 003, State – Maharashtra, Country – India 8. City / Town Residential area : Residential area : Commercial area : Industrial area : No : 9. Classification of the area i) High / Middle / Poor : ii) Urban / Semi Urban / Rural : 10. Coming under Corporation limit / Village Panchayat / Municipality : 11. Whether covered under any State / Central Govt. enactments (e.g., Urban Land Ceiling Act) or notified under agency area/ scheduled area / cantonment area :	1.	Posta	al address of the property)	
Nagar, Hirawadi Road, Panchavati, Village – Nashik, Taluka & District - Nashik, PIN Code – 422 003, State – Maharashtra, Country – India 8. City / Town Residential area : Residential area : Commercial area : Industrial area : No Industrial area Industrial area : No No 9. Classification of the area i) High / Middle / Poor : ii) Urban / Semi Urban / Rural : Urban : Ocoming under Corporation limit / Village : Panchayat / Municipality : Village - Nashik Nashik Municipal Corporation 11. Whether covered under any State / Central : Govt. enactments (e.g., Urban Land Ceiling : No Act) or notified under agency area/ scheduled area / cantonment area : No					
Taluka & District - Nashik, PIN Code – 422 003, State – Maharashtra, Country – India 8. City / Town Residential area : Residential area : Commercial area : Industrial area : No Industrial area : No : Industrial area : No : Industrial area : No : Ocassification of the area : ii) High / Middle / Poor : Middle Class : iii) Urban / Semi Urban / Rural : Urban : Ocoming under Corporation limit / Village : Panchayat / Municipality : No : Govt. enactments (e.g., Urban Land Ceiling Act) or notified under agency area/ scheduled area / cantonment area					•
8. City / Town Maharashtra, Country – India 8. City / Town Nashik Residential area : Yes Commercial area : No Industrial area : No 9. Classification of the area : i) High / Middle / Poor : Middle Class ii) Urban / Semi Urban / Rural : Urban 10. Coming under Corporation limit / Village : Village - Nashik Panchayat / Municipality : Village - Nashik 11. Whether covered under any State / Central : No Act) or notified under agency area/ scheduled area / cantonment area : No					
8. City / Town Mashik Crede Residential area : Yes Commercial area : No Industrial area : No 9. Classification of the area : i) High / Middle / Poor : Middle Class ii) Urban / Semi Urban / Rural : Urban 10. Coming under Corporation limit / Village : Village - Nashik Panchayat / Municipality : Village - Nashik 11. Whether covered under any State / Central : No Act) or notified under agency area/ scheduled area / cantonment area : No					
Residential area : Yes Commercial area : No Industrial area : No 9. Classification of the area : Middle Class i) High / Middle / Poor : Middle Class ii) Urban / Semi Urban / Rural : Urban 10. Coming under Corporation limit / Village : Village - Nashik Panchayat / Municipality : No 11. Whether covered under any State / Central : No Act) or notified under agency area/ scheduled area / cantonment area : No	8	City /	Town Think Inno	1.7	
Commercial area : No Industrial area : No 9. Classification of the area : i) High / Middle / Poor : Middle Class ii) Urban / Semi Urban / Rural : Urban 10. Coming under Corporation limit / Village Panchayat / Municipality : Village - Nashik Nashik Municipal Corporation 11. Whether covered under any State / Central Govt. enactments (e.g., Urban Land Ceiling Act) or notified under agency area/ scheduled area / cantonment area : No	0.	,		Y	
Industrial area : No 9. Classification of the area : i) High / Middle / Poor : Middle Class ii) Urban / Semi Urban / Rural : Urban 10. Coming under Corporation limit / Village Panchayat / Municipality : Village - Nashik Nashik Municipal Corporation 11. Whether covered under any State / Central Govt. enactments (e.g., Urban Land Ceiling Act) or notified under agency area/ scheduled area / cantonment area : No					
9. Classification of the area : i) High / Middle / Poor : Middle Class ii) Urban / Semi Urban / Rural : Urban 10. Coming under Corporation limit / Village : Village - Nashik Panchayat / Municipality : Nashik Municipal Corporation 11. Whether covered under any State / Central : No Act) or notified under agency area/ scheduled area / cantonment area : No					
i) High / Middle / Poor : Middle Class ii) Urban / Semi Urban / Rural : Urban 10. Coming under Corporation limit / Village : Village - Nashik Panchayat / Municipality : Nashik Municipal Corporation 11. Whether covered under any State / Central : No Govt. enactments (e.g., Urban Land Ceiling : No Act) or notified under agency area/ scheduled : Ho	9.				
ii) Urban / Semi Urban / Rural : Urban 10. Coming under Corporation limit / Village : Village - Nashik Panchayat / Municipality : Nashik Municipal Corporation 11. Whether covered under any State / Central : No Govt. enactments (e.g., Urban Land Ceiling : No Act) or notified under agency area/ scheduled : interface area / cantonment area : :					Middle Class
10. Coming under Corporation limit / Village : Village - Nashik Panchayat / Municipality : Nashik Municipal Corporation 11. Whether covered under any State / Central : No Govt. enactments (e.g., Urban Land Ceiling : No Act) or notified under agency area/ scheduled : i		, 0			
Panchayat / Municipality Nashik Municipal Corporation 11. Whether covered under any State / Central Govt. enactments (e.g., Urban Land Ceiling Act) or notified under agency area/ scheduled area / cantonment area : No	10.	,			
11. Whether covered under any State / Central : No Govt. enactments (e.g., Urban Land Ceiling : No Act) or notified under agency area/ scheduled : Image: Scheduled area / cantonment area : :					•
Govt. enactments (e.g., Urban Land Ceiling Act) or notified under agency area/ scheduled area / cantonment area	11.			:	
Act) or notified under agency area/ scheduled area / cantonment area			2		
area / cantonment area					
12. Boundaries of the property			• •		
	12.	Boun	daries of the property		





Page4 of 23

Page5 of 23 Building As per Site As per deed North Open Plot Open Space South Road Colony Road East Building Plot No. 74 **Open Plot** Adj. S. No. 208 Lay out West Flat As per Document As per Site Flat No. B-16 North Flat No. B-16 South Marginal Space Marginal Space East Passage/ Staircase / Flat No. B-18 / Lift / Passage Flat No. B-18 West Marginal Space Marginal Space 13 Dimensions of the site N. A. as property under consideration is a Residential Flat in a building. В Δ As per the Deed Actuals North ÷ -South : --East : --West ÷ _ Carpet area in Sq. Ft. = 451.00 14. Extent of the site ÷ Balcony area in Sq. Ft. = 40.00 (Area as per Site Measurement) Carpet area in Sq. Ft. = 475.00 (Area as per Notarized Agreement) Built up area in Sq. Ft. = 640.00 (Area as per Notarized Agreement) Latitude, Longitude & Co-ordinates of Flat 20°01'09.5"N 73°48'43.0"E 14.1 1 Extent of the site considered for Valuation 15. ÷ Built up area in Sq. Ft. = 640.00 (least of 13A& 13B) (Area as per Notarized Agreement) Whether occupied by the owner / tenant? If Seller Occupied 16 1 occupied by tenant since how long? Rent received per month. II **APARTMENT BUILDING** Nature of the Apartment Residential 1. 1 2. Location 1 S. No. : Survey No. 207/ 1/ 2, Plot No. 75 to 78 Block No. : Ward No. : Village / Municipality / Corporation : Village - Nashik Nashik Municipal Corporation Residential Flat No. 17, Fourth Floor, B - Wing, "Gokul Door No., Street or Road (Pin Code) :







Gram Co - Op. Housing Society", Survey No. 207/ 1/ 2, Plot No. 75 to 78, Behind Rudra Residency, Banarasi Nagar, Hirawadi Road, Panchavati, Village - Nashik, Taluka & District - Nashik, PIN Code - 422 003, State -Maharashtra, Country - India Description of the locality Residential / 3. Residential : Industrial / Mixed 4. Year of Construction 2019 (as per Occupancy Certificate) : 5. Number of Floors Ground + Parking + 4 Upper Floors : R.C.C. Framed Structure 6. Type of Structure : Number of Dwelling Flats in the building : 5 Flats on Fourth Floor 7. 8. Quality of Construction : Good 9. Appearance of the Building :/ Good 10. Maintenance of the Building . Good 11. **Facilities Available** : Lift : 1 Lift Protected Water Supply : Municipal Water supply Underground Sewerage -Connected to Municipal Sewerage System Car parking - Open / Covered Stilt Car Parking : Is Compound wall existing? Yes : Is pavement laid around the building : Yes

	FLAT		
1	The floor in which the Flat is situated	:	Fourth Floor
2	Door No. of the Flat	:	Residential Flat No. B -17
3	Specifications of the Flat	./	
	Roof		R.C.C. Slab
	Flooring	:	Vitrified tiles flooring
	Doors	:	Teak Wood door framed with flush doors
	Windows	:	Aluminum Sliding windows
	Fittings		Concealed plumbing with C.P. fittings.
	Think Inno	1	Electrical wiring with concealed
	Finishing	Ŷ	Cement Plastering
4	House Tax	:	
	Assessment No.	:	
	Tax paid in the name of:	:	Details Not Provided
	Tax amount:	:	
5	Electricity Service connection No.:	:	049017744843
	Meter Card is in the name of:	:	Kanhyalal Prakash Patil
6	How is the maintenance of the Flat?	:	Good
7	Sale Deed executed in the name of	:	Name of Proposed Purchaser:
			Shri. Satish Yadunath Shukla &
			Sau. Reeta Shukla.
			Name of Owner:
			Shri. Kanhaiyalal Prakash Patil &
			Sau. Kamini Kanhaiyalal Patil
8	What is the undivided area of land as per	:	NA
L	· · ·		1





Page6 of 23

Page7 of 23

	Sale Deed?		
9	What is the plinth area of the Flat?	:	Built up area in Sq. Ft. = 640.00
			(Area as per Notarized Agreement)
10	What is the floor space index (app.)	:	As per Nashik Municipal Corporation norms
11	What is the Carpet Area of the Flat?	:	Carpet area in Sq. Ft. = 451.00
			Balcony area in Sq. Ft. = 40.00
			(Area as per Site Measurement)
			· · · · · · · · · · · · · · · · · · ·
			Carpet area in Sq. Ft. = 475.00
			(Area as per Notarized Agreement)
12	Is it Posh / I Class / Medium / Ordinary?	:	Medium
13	Is it being used for Residential or Industrial	:	Residential purpose
	purpose?		
14	Is it Owner-occupied or let out?	1	Owner Occupied
15	If rented, what is the monthly rent?	/:	₹5,000.00 Expected rental income per month
IV	MARKETABILITY	:	
1	How is the marketability?	:	Good
2	What are the factors favouring for an extra	Ċ	Located in developed area
3	Potential Value?		No
3	Any negative factors are observed which affect the market value in general?	:	No
V	Rate		
v 1	After analyzing the comparable sale	· :	₹ 3,500.00 to ₹ 4,500.00 per Sq. Ft. on Built Up Area
1	instances, what is the composite rate for a	•	
	similar Flat with same specifications in the		
	adjoining locality? - (Along with details /		
	reference of at - least two latest deals /		
	transactions with respect to adjacent		
	properties in the areas)		
2	Assuming it is a new construction, what is the	:	₹4,000.00 per Sq. Ft. on Built Up Area
	adopted basic composite rate of the Flat		
	under valuation after comparing with the		
	specifications and other factors with the Flat		
3	under comparison (give details).	V	ate.Create
5	I. Building + Services		₹ 2,000.00 per Sq. Ft.
	II. Land + others	:	₹2,000.00 per Sq. 11.
4	Guideline rate obtained from the Registrar's	:	₹ 34,200.00 per Sq. M. i.e.
	Office (evidence thereof to be enclosed)	`	₹ 3,177.00 per Sq. Ft.
4A	Guideline rate obtained from the Registrar's		-
	Office (after Depreciation)		
4B	Registered Value (if available)	1	Document No. 5726 / 2019
			Agreement Value: 17,72,000.00
VI	COMPOSITE RATE ADOPTED AFTER		
	DEPRECIATION		
а	Depreciated building rate	:	N.A. as the age of the property is below 5 years
	Replacement cost of Flat with Services (v(3)i)	:	₹2,000.00 per Sq. Ft.
	Age of the building	:	04 Years
	Life of the building estimated	:	56 years Subject to proper, preventive periodic



Page8 of 23

			maintenance & structural repairs.
	Depreciation percentage assuming the salvage value as 10%	:	N.A. as the age of the property is below 5 years
	Depreciated Ratio of the building	:	
b	Total composite rate arrived for Valuation	:	
	Depreciated building rate VI (a)	:	₹ 2,000.00 per Sq. Ft.
	Rate for Land & other V (3) ii	:	₹ 2,000.00 per Sq. Ft.
	Total Composite Rate	:	₹4,000.00 per Sq. Ft.
	Remark:	•	

Details of Valuation:

Sr. No.	Description	Qty.	Rate per Unit (₹)	Estimated Value (₹)
1	Present total value of the Flat	640.00 Sq. Ft.	4,000.00	25,60,000.00
2	Showcases			
3	Kitchen arrangements			
4	Superfine finish			
5	Interior Decorations			
6	Electricity deposits / electrical fittings, etc.			
7	Extra collapsible gates / grill works etc.			
8	Potential value, if any			
9	Others			
	Total Value of the property			25,60,000.00
	The Realizable value of the property			24,32,590.00
	Distress value of the property	20,48,000.00		
	Insurable value of the property (640.00 So	q. Ft. X ₹ 2,000.00)		12,80,000.00
	Guideline value of the property (640.00 S	20,33,280.00		

Justification for price / rate

The Market Value of the property is based on facts of markets discovered by us during our enquiries, however the government rate value in this case is less than the market value arrived by us. We are of the opinion that the value arrive by us will prove to be correct if an Auction of the subject property is carried out. As far as Market Value in Index II is concerned, it is not possible to comment on same, may be government rates are fixed by sampling during same point of time in part and whereas, Market values change every month.

In most of the cases the actual deal amount or Transaction value is not reflected in Index II because of various Market practices. As Valuer, we always try to give a value which is correct reflection of actual transaction value irrespective of any factors in market

Method of Valuation / Approach

The sales comparison approach uses the market data of sale prices to estimate the value of a real estate property. Property valuation in this method is done by comparing a property to other similar properties that have been recently sold. Comparable properties, also known as comparables, or comps, must share certain features with the property in question.

Vastukala Consultants (I) Pvt. Ltd.

Think.Innovate.Create An ISO 9001:2015 Certified Company



www.vastukala.org

Some of these include physical features such as square footage, number of rooms, condition, and age of the building; however, the most important factor is no doubt the location of the property. Adjustments are usually needed to account for differences as no two properties are exactly the same. To make proper adjustments when comparing properties, real estate appraisers must know the differences between the comparable properties and how to value these differences. The sales comparison approach is commonly used for Residential Flat, where there are typically many comparables available to analyze. As the property is a Residential Flat, we have adopted Sale Comparison Approach Method for the purpose of valuation. The Price for similar type of property in the nearby vicinity is in the range of ₹ 3,500.00 to ₹ 4,500.00 per Sq. Ft. on Built Up Area. Considering the rate with attached report, current market conditions, demand and supply position, Flat size, location, upswing in real estate prices, sustained demand for Residential Flat, all-round development of Industrial application in the locality etc. We estimate ₹ 4,000.00per Sg. Ft. on Built Up Area for valuation

Impending threat of acquisition by government for road widening / publics service purposes, sub merging & applicability of CRZ provisions (Distance from sea-cost / tidal level must be incorporated) and their effect on	
i) Saleability	Good
ii) Likely rental values in future in	₹ 5,000.00 Expected rental income per month
iii) Any likely income it may generate	Rental Income

Think.Innovate.Create






Page10 of 23

Actual Site Photographs















Think.Innovate.Create

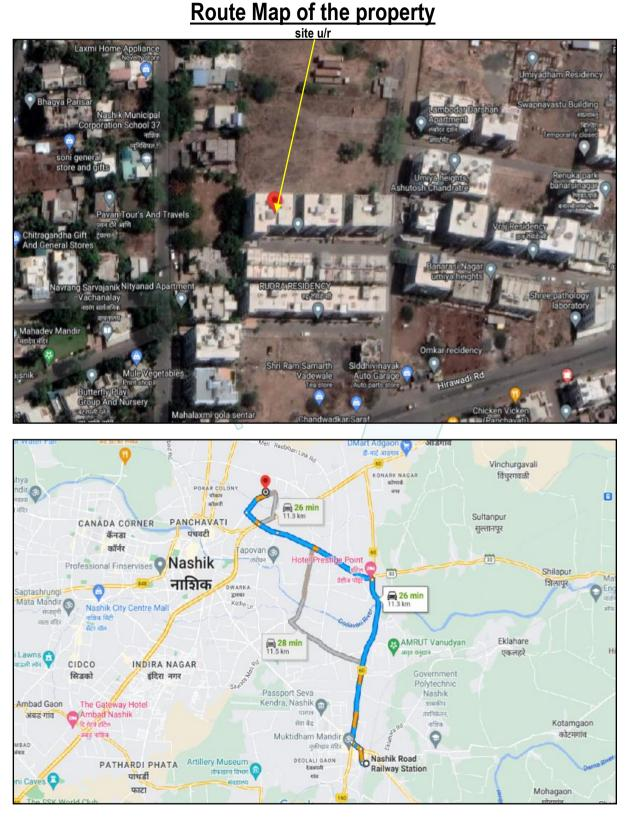




Vastukala Consultants (I) Pvt. Ltd. An ISO 9001:2015 Certified Company www.vastukala.org



Page11 of 23



Longitude Latitude: 20°01'09.5"N 73°48'43.0"E Note: The Blue line shows the route to site from nearest railway Station (Nashik Road– 11.3Km.)





Page12 of 23

Ready Reckoner Rate

	Department of Registration & Stamps Government Of Maharashtra			नोंदणी व मुद्रांक विभाग महाराष्ट्र शासन				F		
Valuation Home R	ule Guidilne									LOGOUT
5		Valuatio	on Fo	or Url	oan A	Area		10		>
Location Deta	ails									
Select Type	evelopment Agreement OT	enant Occupied	Other	Div	ision Na	ame	Nashil	è e	- Help o	n Division
District Name	নাহিক 🗸	Taluka Name		नाशिक	۲	Village	Zone Name	मौजे नाशिव	ः - गावठाण ,न	~
Attribute	सव्हे नंबर 🗸 🗸	207				SubZor	ne Name	1.3.43 - न	ावीन मुंबई आग्र	~
Mahapalika Area	Nashik Muncipal Corr 🗸									
	Open Land	Residence	Office	Shop	Indus	stry	Unit			
	11800	34200	39330	42750	0		Square Me	ter		



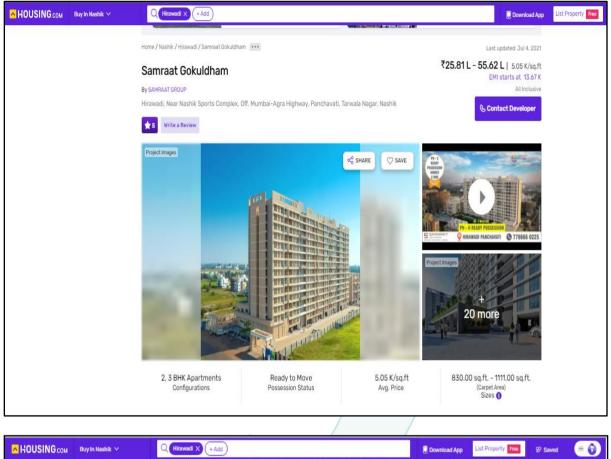
Think.Innovate.Create

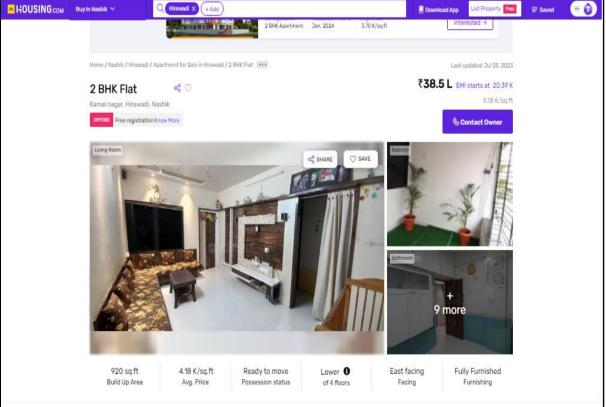




Page13 of 23

Price Indicators



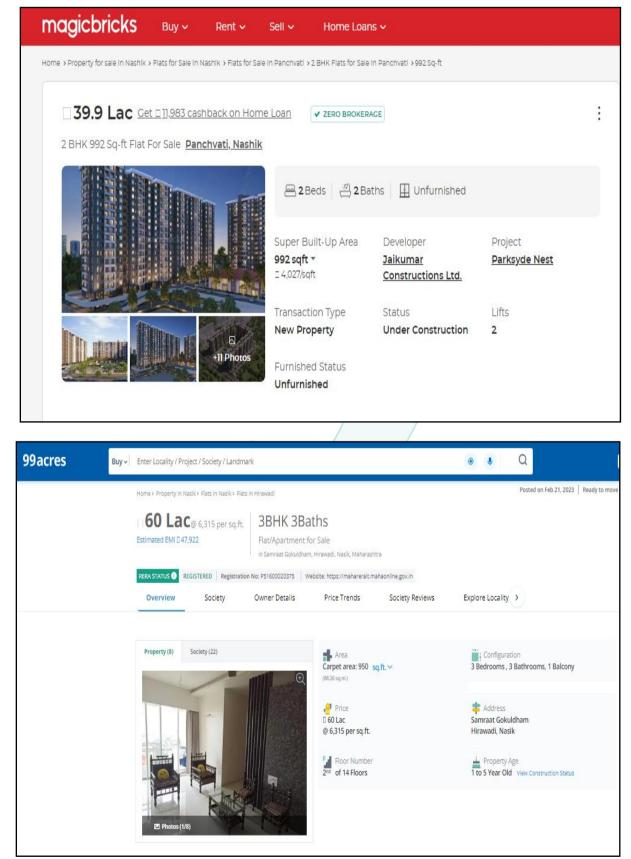


Think.Innovate.Create Vastukala Consultants (I) Pvt. Ltd. An ISO 9001:2015 Certified Company www.vastukala.org



Page14 of 23

Price Indicators







Page15 of 23

As a result of my appraisal and analysis, it is my considered opinion that the present fair market value of the above property in the prevailing condition with aforesaid specifications is at ₹25,60,000.00 (Rupees Twenty Five Lakh Sixty Thousand Only). The Realizable Value of the above property is₹24,32,000.00(Rupees Twenty Four Lakh Thirty Two Thousand Only). and the Distress Valueis₹20,48,000.00 (Rupees Twenty Lakh Forty Eight Thousand Only).

Place: Nashik

Date:12.08.2023

For VASTUKALA CONSULTANTS (I) PVT. LTD.

Auth. Sign

C.M.D.

Sharadkumar B. Chalikwar Govt. Reg. Valuer Chartered Engineer (India) Reg. No. (N) CCIT/1-14/52/2008-09

Certificate

This is to certify that Approved Building Plan Accompanying Occupancy Certificate No. C-1/ 817/ 4552 dated 09.01.2014 of Building "Gokul Gram Co - Op. Housing Society" is approved by Executive Engineer Town Planning Nashik Municipal Corporation, Nashik is genuine & construction is as per copy of Approved Building Plan furnished.

The undersigned has inspected the property detailed in the Valuation Report dated ____

on _____. We are satisfied that the fair and reasonable market value of the property is₹______ (Rupees

Date Signature

(Name of the Branch Manager with Office Seal)

Enc	losures	
	Declaration From Valuers (Annexure –I)	Attached
	Model code of conduct for valuer (Annexure – II)	Attached





Annexure – I

DECLARATION FROM VALUERS

I, hereby declare that:

- a. The information furnished in my valuation report dated 09.08.2023 is true and correct to the best of my knowledge and belief and I have made an impartial and true valuation of the property.
- b. I have no direct or indirect interest in the property valued;
- c. I/ my authorized representative have personally inspected the property on 12.08.2023. The work is not sub - contracted to any other valuer and carried out by myself.
- d. I have not been convicted of any offence and sentenced to a term of Imprisonment;
- e. I have not been found guilty of misconduct in my professional capacity.
- f. I have read the Handbook on Policy, Standards and procedure for Real Estate Valuation, 2011 of the IBA and this report is in conformity to the "Standards" enshrined for valuation in the Part B of the above handbook to the best of my ability.
- g. I have read the International Valuation Standards (IVS) and the report submitted to the Bank for the respective asset class is in conformity to the "Standards" as enshrined for valuation in the IVS in "General Standards" and "Asset Standards" as applicable. The valuation report is submitted in the prescribed format of the bank.
- h. I abide by the Model Code of Conduct for empanelment of valuer in the Bank. (Annexure III A signed copy of same to be taken and kept along with this declaration)
- i. I am Director of the company, who is competent to sign this valuation report.
- j. Further, I hereby provide the following information.





Valuation Report Prepared For: UBI / Gangapur Road Branch / Shri. Satish Yadunath Shukla & Other (3100 / 2302033)

Sr. No.	Particulars	Valuer comment
1.	Background information of the asset being	The property under consideration is being
	valued;	purchased by Shri. Satish Yadunath Shukla &
		Sau. Reeta Shukla From Shri. Kanhaiyalal
		Prakash Patil & Sau. Kamini Kanhaiyalal Patil
		as per Notarized Agreement Dated. 07.08.2023
2.	Purpose of valuation and appointing	As per the request from Union Bank of India,
	authority	Gangapur Road Branch, to assess fair market
	,	value of the property for Banking purpose
3.	Identity of the valuer and any other experts	Sharadkumar B. Chalikwar- Regd. Valuer
	involved in the valuation;	Sanjay Phadol - Regional Technical Manager
		Sachin Raundal– Site Engineer
		Shobha Kuperkar– Technical Manager
4.	Disclosure of valuer interest or conflict, if	Rishidatt Yadav-Technical Officer. We have no interest, either direct or indirect, in the
4.	any;	property valued. Further to state that we do not
	uny,	have relation or any connection with property
		owner / applicant directly or indirectly. Further to
		state that we are an independent Valuer and in no
		way related to property owner / applicant
5.	Date of appointment, valuation date and date	Date of Appointment –09.08.2023
	ofreport;	Valuation Date - 12.08.2023
<u> </u>		Date of Report – 12.08/2023
6.	Inspections and/or investigations undertaken;	Physical Inspection done - 09.08.2023
7.	Nature and sources of the information used	Market Survey at the time of site visit
1.	or relied upon;	 Ready Reckoner rates / Circle rates
		 Online search for Registered Transactions
		 Online Price Indicators on real estate portals
	A	 Enquiries with Real estate consultants
		• Existing data of Valuation assignments carried
		out by us
8.	Procedures adopted in carrying out the	Sales Comparison Method
	valuation and valuation standards followed;	
9.	Restrictions on use of the report, if any;	This valuation is for the use of the party to whom it
		is addressed and for no other purpose. No
	Think.Innov	responsibility is accepted to any third party who may use or rely on the whole or any part of this
		valuation. The valuer has no pecuniary interest
		that would conflict with the proper valuation of the
		property.
10.	major factors that were taken into account	current market conditions, demand and supply
	during the valuation;	position, Residential Flat size, location, upswing in
		real estate prices, sustained demand for
		Residential Flat, allround development of
		Industrial and residential application in the locality etc.
44	Opunata limitationa and disclaiments (s. 0.)	
11.	Caveats, limitations and disclaimers to the extent they explain or elucidate the	Attached
	limitations faced by valuer, which shall not be	
	for the purpose of limiting his responsibility	
	for the valuation report.	





Page17 of 23

Assumptions, Disclaimers, Limitations & Qualifications

Value Subject to Change

The subject appraisal exercise is based on prevailing market dynamics as on **12th August 2023** and does not take into account any unforeseeable developments which could impact the same in the future.

Our Investigations

We are not engaged to carry out all possible investigations in relation to the subject property. Where in our report we identify certain limitations to our investigations, this is to enable the reliant party to instruct further investigations where considered appropriate or where we recommend as necessary prior to reliance. Vastukala Consultants India Pvt. Ltd. (VCIPL) is not liable for any loss occasioned by a decision not to conduct further investigations

Assumptions

Assumptions are a necessary part of undertaking valuations. VCIPL adopts assumptions for the purpose of providing valuation advise because some matters are not capable of accurate calculations or fall outside the scope of our expertise, or out instructions. The reliant party accepts that the valuation contains certain specific assumptions and acknowledge and accept the risk of that if any of the assumptions adopted in the valuation are incorrect, then this may have an effect on the valuation.

Information Supplied by Others

The appraisal is based on the information provided by the client. The same has been assumed to be correct and has been used for appraisal exercise. Where it is stated in the report that another party has supplied information to VCIPL, this information is believed to be reliable but VCIPL can accept no responsibility if this should prove not to be so.

Future Matters

To the extent that the valuation includes any statement as to a future matter, that statement is provided as an estimate and/or opinion based on the information known to VCIPL at the date of this document. VCIPL does not warrant that such statements are accurate or correct.

Map and Plans

Any sketch, plan or map in this report is included to assist the reader while visualising the property and assume no responsibility in connection with such matters.

Site Details

Based on inputs received from Client's representative and site visit conducted, we understand that the subject property is Residential Flat, admeasuring Total Built Up Area in = 640.00 Sq. Ft. is being Purchaser by Name of Proposed Purchaser: Shri. Satish Yadunath Shukla & Sau. Reeta Shukla. Name of Owner Shri. Kanhaiyalal Shri. Kanhaiyalal Prakash Patil & Sau. Kamini Kanhaiyalal Patil. Further, VCIPL has assumed that the subject property is free from any encroachment and is available as on the date of the appraisal.

Think.Innovate.Create An ISO 9001:2015 Certified Company

Vastukala Consultants (I) Pvt. Ltd.

www.vastukala.org



Property Title

Based on our discussion with the Client, we understand that the subject property is being Purchased by Shri Name of Proposed Purchaser: Shri. Satish Yadunath Shukla & Sau. Reeta Shukla. Name of Owner: Shri. Kanhaiyalal Prakash Patil & Sau. Kamini Kanhaiyalal Patil. For the purpose of this appraisal exercise, we have assumed that the subject property has a clear title and is free from any encumbrances, disputes and claims. VCIPL has made no further enquiries with the relevant local authorities in this regard and does not certify the property as having a clear and marketable title. Further, no legal advice regarding the title and ownership of the subject property has been obtained for the purpose of this appraisal exercise. It has been assumed that the title deeds are clear and marketable.

Environmental Conditions

We have assumed that the subject property is not contaminated and is not adversely affected by any existing or proposed environmental law and any processes which are carried out on the property are regulated by environmental legislation and are properly licensed by the appropriate authorities.

Area

Based on the information provided by the Client's representative, we understand that the Residential Flat, admeasuring **Total Built Up Area in = 640.00 Sq. Ft.**

Condition & Repair

In the absence of any information to the contrary, we have assumed that there are no abnormal ground conditions, nor archaeological remains present which might adversely affect the current or future occupation, development or value of the property. The property is free from rat, infestation, structural or latent defect. No currently known deleterious or hazardous materials or suspect techniques will be used in the construction of or subsequent alteration or additions to the property and comments made in the property details do not purport to express an opinion about, or advise upon, the condition of uninspected parts and should not be taken as making an implied representation or statement about such parts

Valuation Methodology

For the purpose of this valuation exercise, the valuation methodology used is Direct Comparison Approach Method and proposed Current use / Existing use premise is considered for this assignment.

The Direct Comparison Approach involves a comparison of the property being valued to similar properties that have actually been sold in arms - length transactions or are offered for sale. This approach demonstrates what buyers have historically been willing to pay (and sellers willing to accept) for similar properties in an open and competitive market and is particularly useful in estimating the value of the shop and properties that are typically traded on a Flat basis.





Page20 of 23

In case of inadequate recent transaction activity in the subject micro-market, the appraiser would collate details of older transactions. Subsequently, the appraiser would analyze rental / capital value trends in the subject micro-market in order to calculate the percentage increase / decrease in values since the date of the identified transactions. This percentage would then be adopted to project the current value of the same.

Where reliance has been placed upon external sources of information in applying the valuation methodologies, unless otherwise specifically instructed by Client and/or stated in the valuation, VCIPL has not independently verified that information and VCIPL does not advise nor accept it as reliable. The person or entity to whom the report is addressed acknowledges and accepts the risk that if any of the unverified information in the valuation is incorrect, then this may have an effect on the valuation.

Not a Structural Survey

We state that this is a valuation report and not a structural survey

Other All measurements, areas and ages quoted in our report are approximate

Legal

We have not made any allowances with respect to any existing or proposed local legislation relating to taxation on realization of the sale value of the subject property. VCIPL is not required to give testimony or to appear in court by reason of this appraisal report, with reference to the property in question, unless arrangement has been made thereof. Further, no legal advice on any aspects has been obtained for the purpose of this appraisal exercise

Property specific assumptions

Based on inputs received from the client and site visit conducted, we understand that the subject property is Residential Flat, admeasuring **Total Built Up Area in = 640.00 Sq. Ft.**

ASSUMPTIONS, CAVEATS, LIMITATION AND DISCLAIMERS

- 1. We assume no responsibility for matters of legal nature affecting the property appraised or the title thereto, nor do we render our opinion as to the title, which is assumed to be good and marketable.
- 2. The property is valued as though under responsible ownership.
- 3. It is assumed that the property is free of liens and encumbrances.
- 4. It is assumed that there are no hidden or unapparent conditions of the subsoil or structure that would render it more or less valuable. No responsibility is assumed for such conditions or for engineering that might be required to discover such factors.
- 5. There is no direct/ indirect interest in the property valued.
- 6. The rates for valuation of the property are in accordance with the Govt. approved rates and prevailing market rates.





Page21 of 23

Annexure – II

MODEL CODE OF CONDUCT FOR VALUERS

{Adopted in line with Companies (Registered Valuers and Valuation Rules, 2017)}

All valuers empanelled with bank shall strictly adhere to the following code of conduct:

Integrity and Fairness

- 1. A valuer shall, in the conduct of his/its business, follow high standards of integrity and fairness in all his/its dealings with his/its clients and other valuers.
- 2. A valuer shall maintain integrity by being honest, straightforward, and forthright in all professional relationships.
- 3. A valuer shall endeavour to ensure that he/it provides true and adequate information and shall not misrepresent any facts or situations.
- 4. A valuer shall refrain from being involved in any action that would bring disrepute to the profession.
- 5. A valuer shall keep public interest foremost while delivering his services.

Professional Competence and Due Care

- 6. A valuer shall render at all times high standards of service, exercise due diligence, ensure proper care and exercise independent professional judgment.
- 7. A valuer shall carry out professional services in accordance with the relevant technical and professional standards that may be specified from time to time.
- 8. A valuer shall continuously maintain professional knowledge and skill to provide competent professional service based on up-to-date developments in practice, prevailing regulations / guidelines and techniques.
- 9. In the preparation of a valuation report, the valuer shall not disclaim liability for his/its expertise or deny his/its duty of care, except to the extent that the assumptions are based on statements of fact provided by the company or its auditors or consultants or information available in public domain and not generated by the valuer.
- 10. A valuer shall not carry out any instruction of the client insofar as they are incompatible with the requirements of integrity, objectivity and independence.
- 11. A valuer shall clearly state to his client the services that he would be competent to provide and the services for which he would be relying on other valuers or professionals or for which the client can have a separate arrangement with other valuers.

Independence and Disclosure of Interest

- 12. A valuer shall act with objectivity in his/its professional dealings by ensuring that his/its decisions are made without the presence of any bias, conflict of interest, coercion, or undue influence of any party, whether directly connected to the valuation assignment or not.
- 13. A valuer shall not take up an assignment if he/it or any of his/its relatives or associates is not independent in terms of association to the company.



Page22 of 23

- 14. A valuer shall maintain complete independence in his/its professional relationships and shall conduct the valuation independent of external influences.
- 15. A valuer shall wherever necessarily disclose to the clients, possible sources of conflicts of duties and interests, while providing unbiased services.
- 16. A valuer shall not deal in securities of any subject company after any time when he/it first becomes aware of the possibility of his / its association with the valuation, and in accordance with the Securities and Exchange Board of India (Prohibition of Insider Trading) Regulations,2015 or till the time the valuation report becomes public, whichever is earlier.
- 17. A valuer shall not indulge in "mandate snatching" or offering "convenience valuations" in order to cater to a company or client's needs.
- 18. As an independent valuer, the valuer shall not charge success fee. (Success fees may be defined as a compensation / incentive paid to any third party for successful closure of transaction. In this case, approval of credit proposals).
- 19. In any fairness opinion or independent expert opinion submitted by a valuer, if there has been a prior engagement in an unconnected transaction, the valuer shall declare the association with the company during the last five years.

Confidentiality

20. A valuer shall not use or divulge to other clients or any other party any confidential information about the subject company, which has come to his / its knowledge without proper and specific authority or unless there is a legal or professional right or duty to disclose.

Information Management

- 21. A valuer shall ensure that he/ it maintains written contemporaneous records for any decision taken, the reasons for taking the decision, and the information and evidence in support of such decision. This shall be maintained so as to sufficiently enable a reasonable person to take a view on the appropriateness of his /its decisions and actions.
- 22. A valuer shall appear, co-operate and be available for inspections and investigations carried out by the authority, any person authorised by the authority, the registered valuers organisation with which he/it is registered or any other statutory regulatory body.
- 23. A valuer shall provide all information and records as may be required by the authority, the Tribunal, Appellate Tribunal, the registered valuers organisation with which he/it is registered, or any other statutory regulatory body.
- 24. A valuer while respecting the confidentiality of information acquired during the course of performing professional services, shall maintain proper working papers for a period of three years or such longer period as required in its contract for a specific valuation, for production before a regulatory authority or for a peer review. In the event of a pending case before the Tribunal or Appellate Tribunal, the record shall be maintained till the disposal of the case.

Gifts and hospitality:

25. A valuer or his / its relative shall not accept gifts or hospitality which undermines or affects his independence as a valuer.



Explanation: For the purposes of this code the term 'relative' shall have the same meaning as defined in clause (77) of Section 2 of the Companies Act, 2013 (18 of 2013).

26. A valuer shall not offer gifts or hospitality or a financial or any other advantage to a public servant or any other person with a view to obtain or retain work for himself / itself, or to obtain or retain an advantage in the conduct of profession for himself / itself.

Remuneration and Costs.

- 27. A valuer shall provide services for remuneration which is charged in a transparent manner, is a reasonable reflection of the work necessarily and properly undertaken, and is not inconsistent with the applicable rules.
- 28. A valuer shall not accept any fees or charges other than those which are disclosed in a written contract with the person to whom he would be rendering service.

Occupation, employability and restrictions.

- 29. A valuer shall refrain from accepting too many assignments, if he/it is unlikely to be able to devote adequate time to each of his/ its assignments.
- 30. A valuer shall not conduct business which in the opinion of the authority or the registered valuer organisation discredits the profession.

For VASTUKALA CONSULTANTS (I) PVT. LTD.

C.M.D. Auth. Sign

Sharadkumar B. Chalikwar Govt. Reg. Valuer Chartered Engineer (India) Reg. No. (N) CCIT/1-14/52/2008-09



