



# Valuation Report of the Immovable Property



### Details of the property under consideration:

Name of Owner: Ankit S/o. Girdharilal Tayal

Residential Plot at Settlement No. 209, Plot No. 32, "Vasutirth Colony", Ward No. 17, Balwadi - Sendhwa Road, Kasba & Tehsil Sendhwa, District Barwani, PIN - 451 666, State - Madhya Pradesh, Country - India

Longitude Latitude - 21°40'46.4"N 75°06'15.7"E

# Thin Valuation prepared for: reate

# **Punjab National Bank**

**MID Corporate Centre** 

2<sup>nd</sup> Floor, C 21, Business Park, Opp. Raddison Hotel, Indore, PIN - 452 001, State - Madhya Pradesh, Country - India



Indore: 106, 1st Floor, Gold Star Tower, 576, M. G. Road, Opp. TI Mall, Indore - 452 001, (M.P.), INDIA E-mail: indore@vastukala.org, Tel.: +91 7313510884 +91 9926411111

#### Our Pan India Presence at:

- **♀** Mumbai
  - Nanded Delhi NCR 💡 Nashik
- Aurangabad Pune
- Rajkot 🖓 **♀** Raipur Ahmedabad P Jaipur

Regd. Office: B1-001, U/B Floor, Boomerang, Chandivali Farm Road, Andheri (East), Mumbai - 400 072, (M.S.), INDIA

TeleFax: +91 22 28371325/24 

CIN: U74120MH2010PTC207869 MSME Reg. No.: UDYAM-MH-18-0083617 An ISO 9001:2015 Certified Company





Valuation Report Prepared For PNB/MID Corporate Centre/ Ankit S/o. Girdharilal Tayal (002148/2301324)

Page 2 of 22

Vastu/PNB/Indore/06/2023/002148/2301324

28/12-425-JAA Date: 28.06.2023

# VALUATION OPINION REPORT

This is to certify that the property Residential Plot at Settlement No. 209, Plot No. 32, "Vasutirth Colony", Ward No. 17, Balwadi - Sendhwa Road, Kasba & Tehsil Sendhwa, District Barwani, PIN - 451 666, State - Madhya Pradesh, Country – India belongs to Ankit S/o. Girdharilal Tayal.

Boundaries of the property.

Particulars	As per Site Inspection
North	Plot No. 18
South	Colony Road
East	Plot No. 33
West	Plot No. 31

Considering various parameters recorded, existing economic scenario, and the information that is available with reference to the development of neighborhood and method selected for valuation, we are of the opinion that, the property premises can be assessed and valued for this particular purpose at

Particulars	Fair Market Value In (₹)	Realizable Value In (₹)	Distress Sale Value In (₹)
Residential Plot	90,00,000/-	81,00,000/-	72,00,000/-

The valuation of the property is based on the documents produced by the concern. Legal aspects have not been taken into considerations while preparing this valuation report.

Think.Innovate.Create

Hence certified

For VASTUKALA CONSULTANTS (I) PVT. LTD.

**Director** 

Auth. Sign.

Manoj B. Chalikwar Registered Valuer

Chartered Engineer (India)

Reg. No. IBBI / RV / 07/2018/10366

Reg. No. CAT-I-F-1763

Encl: Valuation reporter: 106, 1st Floor, Gold Star Tower, 576, M. G. Road, Opp. TI Mall, Indore - 452 001, (M.P.), INDIA E-mail: indore@vastukala.org, Tel.: +91 7313510884 +91 9926411111

Our Pan India Presence at:

♥ Mumbai Thane

Auranaabad Pune Indore Rajkot 💡 **♀** Raipur Read. Office: B1-001, U/B Floor, Boomerang, Chandivali Farm Road, Andheri (East), Mumbai - 400 072, (M.S.), INDIA

TeleFax: +91 22 28371325/24 

www.vastukala.org

**♀** Nanded Delhi NCR ? Nashik

Ahmedabad 💡 Jaipur

## **Valuation Report of Immovable Property**

Sr.	Particulars	Content	
No.			
1.	Introduction		
1.	Name of Valuer	Manoj B. Chalikwar	
		Vastukala Consultants (I) Pvt. Ltd.	
		106, 1st Floor, Gold Star Tower, Opp. Treasure	
		Island Mall, M.G. Road, Indore – 452 001.	
2.	Date of Inspection	20.06.2023	
	Sale Deed Number and Date	Sale Deed, E-Registration No. MP028882017A1208605 dated 24.04.2017	
	Date of Valuation	28.06.2023	
3.	Purpose of Valuation	As per request from the client for Punjab National	
J.	Fulpose of Valuation	Bank, MID Corporate Centre to assess Fair Market	
		value of the property for Banking Loan Purpose.	
4.	Name of Property Owner/s	Ankit S/o. Girdharilal Tayal	
	(Details of share of each owner in case of joint		
_	& Co-ownership)		
5.	Name of Bank/FI as applicable	Punjab National Bank	
6.	Name of Developer of the Property	N.A. as the property is a residential open plot only.	
7.	(in case of developer built properties)  Whether occupied by the owner / tenant? If	Vacant plot under owner's possession	
1.	occupied by tenant, since how long?	vacant plot under owner's possession	
II.	Physical Characteristics of the Property		
1.	Location of the Property		
	Plot No. / Survey No.	Plot No. 32	
	Door No.	-	
	T. S. No. / Village	Kasba - Sendhwa	
	Ward / Taluka	Ward No. 17 (Chharapati Shivji), Tehsil - Sendhwa	
	Mandal / District	District - Barwani	
	Brief description of the property:	rate Create	
		esidential plot of land owned by Ankit S/o. Girdharilal	
		s an open plot only. The property is located in a	
	developing area having basic infrastructure, well connected by road and train. It is located at 2.3 KM. travelling distance from Sendwa New Bus Stand.		
	200 3 44		
	Nearby Landmark: Bypass Bridge		
	Land:		
		7 Sq. M. i.e. 1,250.00 Sq. Ft, which is considered for	
	valuation. The Plot is demarcated by small ceme	ent poles.	
2.	Municipal Ward No.	Ward No. 17 (Chharapati Shivji Ward)	
3.	City / Town	Sendhwa, Barwani	
	Residential Area / Commercial Area /	Residential Area	
4	Industrial Area		
4.	Classification of the area:		





	High / Middle / Poor	Middle	
	Metro / Urban / Semi Urban / Rural	Urban	
5.	Coming under Corporation limit/ Village Panchayat/ Municipality	Nagar Palika Sendhwa	
6.	Postal Address of the Property	Residential Plot at Settleme "Vasutirth Colony", Wa Sendhwa Road, Kasba & Barwani, PIN - 451 666, S Country – India.	ard No. 17, Balwadi - Tehsil Sendhwa, District
7.	Latitude, Longitude and Coordinates of the site	21°40'46.4"N 75°06'15.7"E	
8.	Area of the plot/land (Supported by a plan)	Plot of land area = 1,250.0 (Area as per Sale Deed)	00 Sq. Ft.
9.	Layout plan of the area in which the property is located	Copy of layout plan verification.	not provided for our
10.	Development of surrounding areas	Developing	
11.	Details of Roads abutting the property	Balwadi - Sendhwa Road	
12.	Whether covered under any State / Central Govt. enactments (e.g., Urban Land Ceiling Act) or notified under agency area / scheduled area /cantonment area	N.A.	
13.	In case it is an agricultural land, any conversion to house site plots is contemplated	N.A.	
14.	Boundaries of the property	As per actual at site	As per Sale deed
	North	Plot No. 18	Plot No. 18
	South	Colony Road	Colony Road
	East	Plot No. 33	Plot No. 33
	West	Plot No. 31	Plot No. 31
15.	Extent of the site considered for valuation (least of 14 A & 14 B)	nate.Create	<b>;</b>
16.	Description of Adjoining properties		
	North	Plot No. 18	
	South	Colony Road	
	East	Plot No. 33	
	West	Plot No. 31	
17.	Survey no. if any	Details not available	
18.	Type of Building (Residential/ Commercial/ Industrial)	N.A. as the property is a re	
19.	Details of the building / buildings and other improvements in terms of area, height, no. of floors, plinth area floor wise, year of construction, year of making alterations / additional constructions with	N.A. as the property is a re	sidential open plot only





	details, full details of specifications to be	
	appended along with building plans and	
	elevations	
20.	Plinth area, Carpet area and Saleable	N.A. as the property is a residential open plot only
	area to be mentioned separately and	
	clarified	
21.	Any other aspect.	No
III.	Town Planning parameters	
1.	Master Plan provisions related to property in	Residential
	terms of land use	
2.	Date of issue and validity of layout of approved	N.A. as the property is a residential open plot only
•	map / plan	
3.	Approved map / plan issuing authority	N.A. as the property is a residential open plot only
4.	Whether genuineness or authenticity of	N.A. as the property is a residential open plot only
	approved map / plan is verified	
5.	Any other comments by our empanelled	No
	valuers on authenticity of approved plan	
6.	Planning area/zone	Nagar Palika Sendhwa, Barwani
7.	Development controls	As per Nagar Palika Sendhwa, Barwani
8.	Zoning regulations	As per Nagar Palika Sendhwa, Barwani
9.	FAR/FSI permitted and consumed	N.A. as the property is a residential open plot only
10.	Ground coverage	N.A. as the property is a residential open plot only
11.	Transferability of developmental rights if any,	As per Nagar Palika Sendhwa, Barwani
	Building by-laws provision as applicable to the	
	property viz. setbacks, height restriction etc.	
12.	Comment on the surrounding land uses and	Residential
40	adjoining properties in terms of uses	
13.	Comment on unauthorized constructions if any	N.A. as the property is a residential open plot only
14.	Comment on demolition proceedings if any	N.A. as the property is a residential open plot only
15.	Comment on compounding / regularization	N.A. as the property is a residential open plot only
10	proceedings IIIIII IIIII	N.A. as the preparty is a residential array alst only
16.	4	N.A. as the property is a residential open plot only
17.	not Apy other Appeat	No
IV.	Any other Aspect  Legal Aspects	NO
1.	Copy of Ownership Documents	
1.		L 028882017A1208605 dated 24.04.2017. between
		e Seller) AND Ankit S/o. Girdharilal Tayal (the
	Purchaser)	s Gener) AND Andre 6/0. Girdhaniai Tayai (the
	II. Colony Sale Plan	
2.	Names of Owner/s	Ankit S/o. Girdharilal Tayal
	(In case of Joint or Co-ownership, whether	
	the shares are undivided or not?)	
3.	Comment on dispute / issues of landlord	Information not available
<u> </u>	The second of th	





	with tenant / statutory body / any other	
	agencies, if any in regard to immovable	
	property.	
4.	Comment on whether the IP is independently accessible?	Yes
5.	Title verification,	N.A., being TIR copy not provided for our verification.
6.	Details of leases if any	N.A.
7.	Ordinary status of freehold or leasehold including restriction on transfer,	Freehold
8.	Agreements of easements if any,	Not apparent from the documents provided
9.	Notification for acquisition if any,	Not apparent from the documents provided
10.	Notification for road widening if any,	Not apparent from the documents provided
11.	Possibility of frequent flooding / sub- merging	No
12.	Special remarks, if any, like threat of	N.A.
	acquisition of land for public service	
	purposes, road widening or Applicability of	
	CRZ provisions etc. (Distance from sea-	
	coast / tidal level must be incorporated)	
13.	Heritage restrictions if any,	No /
	All legal documents, receipts related to	All the provided documents are enclosed with the
	electricity, water tax, property tax and any	valuation report.
	other building taxes to be verified and copies	
	as applicable to be enclosed with the report.	
14.	Comment on transferability of the property ownership	Easily transferable as per norms
15.	Comment on existing mortgages/ charges / encumbrances on the property if any	Details not available. The bank is requested to independently verify the same.
16.	Comment on whether the owners of the property have issued any guarantee (personal/corporate) as the case may be	Details not available. The bank is requested to independently verify the same.
17.	Building plan sanction, illegal constructions if any done without plan sanction / violations.	N.A. as the property is a residential open plot only.
18.	Any other aspect	No
V.	Economic Aspects	
1.	Details of ground rent payable,	Information not available
2.	Details of monthly rents being received if any,	N.A. as the property is a residential open plot only.
3.	Taxes and other outgoings,	Information not available
4.	Property insurance,	N.A. as the property is a residential open plot only.
5.	Monthly maintenance charges,	N.A. as the property is a residential open plot only.
6.	Security charges, etc.	N.A. as the property is a residential open plot only.
7.	Any other aspect	No
VI.	Socio-cultural Aspects	
1.	Descriptive account of the location of the	Not applicable





	property in terms of social structure of the	
	area, population, social stratification, regional	
	origin, economic level, location of slums,	
	squatter settlements nearby, etc.	
VII.	Functional and Utilitarian Aspects	
	Description of the functionality and utility of the	
	property in terms of:	
	Space allocation	N.A. as the property is a residential open plot only.
	Storage Spaces	N.A. as the property is a residential open plot only.
	Utility spaces provided within the building	N.A. as the property is a residential open plot only.
	Any other aspect	No
VIII.	Infrastructure Availability	
	a) Description of aqua infrastructure	
	availability in terms of	
	1. Water supply	N.A. as the property is a residential open plot only.
	Sewerage/sanitation System	N.A. as the property is a residential open plot only.
	Storm water drainage	N.A. as the property is a residential open plot only.
	b) Description of other physical infrastructure	
	facilities viz.	
	Solid waste management	N.A. as the property is a residential open plot only.
	2. Electricity	N.A. as the property is a residential open plot only.
	Road and public transport connectivity	All well connected with public transport like bus,
		taxi and private vehicles.
	4. Availability of other public utilities nearby	All available nearby
	c) Social infrastructure in terms of	All available nearby
	1. School	
	Medical facilities	
	3. Recreational facility in terms of parks and	
	open space	
IX.	Marketability of the Property	
	Analysis of the market for the property in terms	rate.Create
	of	
	Locational attributes	Located in developed area
	2. Scarcity	Good
	3. Demand and supply of the kind of subject	Good
	property	
	4. Comparable sale prices in the locality	Price Indicators from online property portals
V	English and Task and Task and Assault	attached.
Χ.	Engineering and Technology Aspects	NIA and has a second to be a second to be a second to be
1.	Type of construction	N.A. as the property is a residential open plot only.
2.	Material & technology used	N.A. as the property is a residential open plot only.
3.	Specifications,	N.A. as the property is a residential open plot only.
4.	Maintenance issues	N.A. as the property is a residential open plot only.
5.	Age of the building	N.A. as the property is a residential open plot only.





6.	Total life of the building	N.A. as the property is a residential open plot only.
7.	Extent of deterioration	N.A. as the property is a residential open plot only.
8.	Structural safety	N.A. as the property is a residential open plot only.
9.	Protection against natural disaster viz.	N.A. as the property is a residential open plot only.
0.	earthquakes,	This is do the property to a rectachtan open plot only.
10.	Visible damage in the building	N.A. as the property is a residential open plot only.
11.	Common facilities viz. lift, water pump, lights,	N.A. as the property is a residential open plot only.
	security systems, etc.,	This is do the property to a residential open plot only.
12.	System of air-conditioning	N.A. as the property is a residential open plot only.
13.	Provision of firefighting	N.A. as the property is a residential open plot only.
	Copies of the plan and elevation of the	N.A. as the property is a residential open plot only.
	building to be included	/ was no proposity to a reasonness open processing.
XI.	Environmental Factors	N.A. as the property is a residential open plot only.
1.	Use of environment friendly building materials,	N.A. as the property is a residential open plot only.
	Green Building techniques if any	1 1 2 1 1 1 1 1 1 1 1 1 1 1 1 1 1 1 1 1
2.	Provision of rain water harvesting	N.A. as the property is a residential open plot only.
3.	Use of solar heating and lightening systems,	N.A. as the property is a residential open plot only.
	etc.,	
	Presence of environmental pollution in the	No
	vicinity of the property in terms of industry,	
	heavy traffic etc.	
XII.	Architectural and aesthetic quality	
1.	Descriptive account on whether the building is	N.A. as the property is a residential open plot only.
	modern, old fashioned, plain looking or	
	decorative, heritage value, presence of	
	landscape elements etc.	
XIII.	In case of valuation of industrial property	
	Proximity to residential areas	N.A.
	Availability of public transport facilities	Private Vehicles, Bus, Auto etc.
XIV.	Valuation	
1.	Methodology of valuation - Procedures	Land cost can be estimated using the Sales
	adopted for arriving at the valuation. Valuers	Comparison Approach by studying recent sales of
	may consider various approaches and state	land close to the subject property, and these sales
	explicitly the reason for adopting particular	should be comparable in size and location with
	approach and assumptions made, basis	subject property
	adopted with supporting data, comparable	
	sales, and reconciliation of various factors on	
	which final value judgment is arrived at.	
	Prevailing Market Rate/Price trend of the	₹ 7,000.00 to ₹ 8,000.00 per Sq. Ft. on plot area
	Property in the locality/city from property	Considering the rate with attached report, current
	search sites viz magickbricks.com,	market conditions, demand and supply position,
	99acres.com, makaan.com etc. if available	Residential Plot size, location, upswing in real
		estate prices, sustained demand for such land, all
		round development of Residential application in the
		locality etc. We estimate ₹ 7,200.00 per Sq. Ft. on





			plot area.	
	_		₹ 3,500/- per Sq. M. i.e. ₹	325/- per Sq. Ft.
	Office (evidence thereof to	be enclosed)		
3	Summary of Valuation			
	i. Government Value			
	Particulars	Area in Sq. Ft.	Rate in ₹	Value in ₹
	Plot	1,250.00	325/-	4,06,250/-
	Fair Market Value			
	Plot	Area in	Rate in ₹	Fair Market Value in ₹
		Sq. Ft.		
		1,250.00	7,200/-	90,00,000/-

# Justification for price /rate

The Market Value of the property is based on facts of markets discovered by us during our enquiries, however the government rate value in this case is less than the market value arrived by us. We are of the opinion that the value arrive by us will prove to be correct if an Auction of the subject property is carried out. As far as Market Value in Index II is concerned, it is not possible to comment on same, may be government rates are fixed by sampling during same point of time in part and whereas, Market values change every month.

In most of the cases the actual deal amount or Transaction value is not reflected in Index II because of various Market practices. As Valuer, we always try to give a value which is correct reflection of actual transaction value irrespective of any factors in market.

### Total abstract of the entire property

Part – A	Plot	:	90,00,000/-
Part – B	Structure	• •	- /
Part – C	Compound wall	• •	- /
Part - D	Amenities	)	_
Part – E	Pavement Think Is In to		rate Craate
Part – F	Services IIIIIIIIIIIIIIIIIIIIIIIIIIIIIIIIIIII	) V	are.Credie
	Market Value	:	90,00,000/-
Remarks	Our civil engineer Mr. Somesh Nahar visited the property along with Mr. Nikunj Tayal (Brother of		
	owner, Mobile No. 9425088717).		

As a result of my appraisal and analysis, it is my considered opinion that the present market value of the above property in prevailing condition with aforesaid specifications is ₹90,00,000/- (Rupees Ninety Lakh Only).

i. Date of purchase of immovable property	: Sale deed, E Registration No.
	MP028882017A1208605 dated 24.04.2017.
ii. Purchase Price of Immovable Property	₹ 4,74,000/-
iii. Book value of immovable property	₹ 5,18,082/-
iv. Realizable Value of immovable property	: ₹ 81,00,000/-
v. Distress Sale Value of immovable property	: ₹ 72,00,000/-
vi. Guideline Value (value as per Circle Rates), if	: ₹ 4,06,250/-
applicable, in the area where Immovable	





property is situated	

Enclosures							
Declaration from the valuer - appendix iv	Attached						
Model code of conduct for valuer - appendix v	Attached						
Photograph of owner with the property in the	Site Photographs Attached						
background							
Screenshot (in hard copy) of Global Positioning	Provided						
System (GPS)/Various Applications	R						
(Apps)/Internet sites (e.g., Google earth)/etc.							
Layout plan of the area in which the property is	Latitude and longitude provided along with						
located	satellite image of the land						
Building plan	N.A. as the property is a residential open plot						
	only.						
Floor plan	N.A. as the property is a residential open plot						
	only.						
Any other relevant documents/extracts	No						





# **Actual Site Photographs**













# **Route Map of the property**

Site, u/r





Longitude Latitude - 21°40'46.4"N 75°06'15.7"E

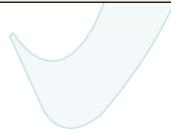
Note: The Blue line shows the route to site from nearest Bus Stand New (Sendhwa – 2.3 K.M.)





# **Ready Reckoner Rate**

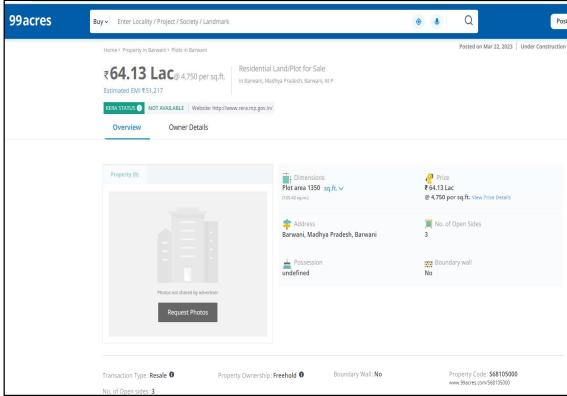
	Mohalla/Colony/ Society/Road/Village	PLOT (SQM)			BUILDING RESIDENTIAL (SQM)				BUILDING COMMERCIAL (SQM)			BUILDING MULTI(SQM)		AGRICULTURAL LAND(HECTARE)		AGRICULTURAL PLOT(SQM)	
S.No		Residential	Commercial	Industrial	RCC	RBC	Tin shade	Kaccha kabelu	Shop	Office	Godown	Residential	Commercial	Irrigated	Un irrigated	Sub Clause wise	Sub Clause wise
(1)	(2)	(3)	(4)	(5)	(6)	(7)	(8)	(9)	(10)	(11)	(12)	(13)	(14)	(15)	(16)	(17)	(18)
1913	LOHAR PATTI KA PICHLA BHAAD	7200	14400	7200	17200	12800	11200	10000	25100	24700	24700	0	0	5040000	5040000	7200	14400
1914	MALHAR BAG ANAND NAGAR, BHOI MOHALLA	3200	6400	3200	13200	8800	7200	6000	17100	16700	16700	0	0	5040000	5040000	3200	6400
1915	POLICE THANE KA PICHLA BHAAG	4800	9600	4800	14800	10400	8800	7600	20300	19900	19900	0	0	5040000	5040000	4800	9600
1916	RAM KATORA MOHALLA MUKHYA MARG	6800	13600	6800	16800	12400	10800	9600	24300	23900	23900	0	0	5040000	5040000	6800	13600
		•															
1917	SENGWI VA JULWANIYA MARG	3400	6700	3400	13400	9000	7400	6200	17400	17000	17000	0	0	5040000	5040000	3400	6700
1918	VASUTIRTH COLONY	3500	7000	3500	13500	9100	7500	6300	17700	17300	17300	0	0	5040000	5040000	3500	7000
Financ	cial Year: 2023-2024 Name of District	ct: BARWANI	Guideline ID :	20232024210	)3										Pag	ge 435 of564	1

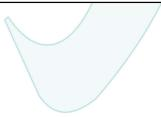


Think.Innovate.Create



# **Price Indicator**





Think.Innovate.Create



#### **APPENDIX IV**

#### **DECLARATION FROM VALUERS**

- I, Manoj Chalikwar son of Shri. Baburao Chalikwar do hereby solemnly affirm and state that:
- a. The information furnished in my valuation report dated 28.06.2023 is true and correct to he best of my knowledge and belief and I have made an impartial and true valuation of the property.
- b. I have no direct or indirect interest in the property valued;
- c. I/ my authorized representative has personally inspected the property on 20.06.2023 the work is not sub contracted to any other valuer and carried out by myself.
- d. I have not been convicted of any offence and sentenced to a term of imprisonment.
- e. I have not been found guilty of misconduct in my professional capacity.
- f. I have read the Handbook on Policy, Standards and procedure for Real Estate Valuation, 2011 of the IBA and this report is in conformity to the "Standards" enshrined for valuation in the Part B of the above handbook to the best of my ability.
- g. I have read the International Valuation Standards (IVS) and the report submitted to the Bank for the respective asset class is in conformity to the "Standards" as enshrined for valuation in the IVS in "General Standards" and "Asset Standards" as applicable.
- h. I abide by the Model Code of Conduct for empanelment of valuer in the Bank. (Annexure III A signed copy of same to be taken and kept along with this declaration).
- My PAN Card number as applicable is AERPC9086P
- j. I am valuer registered with Insolvency & Bankruptcy Board of India (IBBI).
- k. I am the Director of the company, who is competent to sign this valuation report.
- I. Further, I hereby provide the following information.
- m. Valuer/authorized representative have visited & valued the right property.



Sr No.	Particulars	Valuer comment
1.	background information of the asset being valued;	The freehold Residential Land owned by Ankit S/o. Girdharilal Tayal, as per Sale Deed, Registration No. MP028882017A1208605 dated 24.04.2017
2.	purpose of valuation and appointing authority	As per the request from Punjab National Bank, MID Corporate Centre to assess Fair Market Value of the property for banking purpose.
3.	identity of the valuer and any other experts involved in the valuation;	Manoj B. Chalikwar – Regd. Valuer Dinesh Kanere – Regional Technical Manager Somesh Nahar – Valuation Engineer Akhilesh Yadav – Technical Manager Jayaraja Acharya – Technical Officer
4.	disclosure of valuer interest or conflict, if any;	We have no interest, either direct or indirect, in the property valued. Further to state that we do not have relation or any connection with property owner / applicant directly or indirectly. Further to state that we are an independent Valuer and in no way related to property owner / applicant
5.	date of appointment, valuation date and date of report;	Valuation Date – 28.06.2023 Date of Report – 28.06.2023
6.	inspections and/or investigations undertaken;	
7.	nature and sources of the information used or relied upon;	<ul> <li>Market Survey at the time of site visit</li> <li>Online Price Indicators on real estate portals</li> <li>Enquiries with Real estate consultants</li> </ul>
8.	procedures adopted in carrying out the valuation and valuation standards followed;	Comparative Sales Method / Market Approach (For Land component)
9.	restrictions on use of the report, if any;	This valuation is for the use of the party to whom it is addressed and for no other purpose. No responsibility is accepted to any third party who may use or rely on the whole or any part of this valuation. The valuer has no pecuniary interest that would conflict with the proper valuation of the property.
10.	Major factors that were taken into account during the valuation;	current market conditions, demand and supply position, Land size, location, upswing in real estate prices, sustained demand for Residential Land, all-round development of residential application in the locality etc.
11.	Major factors that were not taken into account during the valuation;	Nil
12.	Caveats, limitations and disclaimers to the extent they explain or elucidate the limitations faced by valuer, which shall not be for the purpose of limiting his responsibility for the valuation report.	Attached



## Assumptions, Disclaimers, Limitations & Qualifications

### Value Subject to Change

The subject appraisal exercise is based on prevailing market dynamics as on **28**<sup>th</sup> **June 2023** and does not take into account any unforeseeable developments which could impact the same in the future.

#### **Our Investigations**

We are not engaged to carry out all possible investigations in relation to the subject property. Where in our report we identify certain limitations to our investigations, this is to enable the reliant party to instruct further investigations where considered appropriate or where we recommend as necessary prior to reliance. Vastukala Consultants India Pvt. Ltd. (VCIPL) is not liable for any loss occasioned by a decision not to conduct further investigations

#### **Assumptions**

Assumptions are a necessary part of undertaking valuations. VCIPL adopts assumptions for the purpose of providing valuation advise because some matters are not capable of accurate calculations or fall outside the scope of our expertise, or out instructions. The reliant party accepts that the valuation contains certain specific assumptions and acknowledge and accept the risk of that if any of the assumptions adopted in the valuation are incorrect, then this may have an effect on the valuation.

#### Information Supplied by Others

The appraisal is based on the information provided by the client. The same has been assumed to be correct and has been used for appraisal exercise. Where it is stated in the report that another party has supplied information to VCIPL, this information is believed to be reliable but VCIPL can accept no responsibility if this should prove not to be so.

#### **Future Matters**

To the extent that the valuation includes any statement as to a future matter, that statement is provided as an estimate and/or opinion based on the information known to VCIPL at the date of this document. VCIPL does not warrant that such statements are accurate or correct.

#### Map and Plans

Any sketch, plan or map in this report is included to assist the reader while visualising the property and assume no responsibility in connection with such matters.

#### Site Details

Based on inputs received from Client's representative and site visit conducted, we understand that the subject property is currently a contiguous land parcel admeasuring **1,250.00 Sq. Ft.** and is a freehold plot of land in the name of **Ankit S/o. Girdharilal Tayal.** Further, VCIPL has assumed that the subject property is free from any encroachment and is available as on the date of the appraisal.



#### **Property Title**

Based on our discussion with the Client, we understand that the subject property is a Freehold plot of land in the name of **Ankit S/o. Girdharilal Tayal.** For the purpose of this appraisal exercise, we have assumed that the subject property has a clear title and is free from any encumbrances, disputes and claims. VCIPL has made no further enquiries with the relevant local authorities in this regard and does not certify the property as having a clear and marketable title. Further, no legal advice regarding the title and ownership of the subject property has been obtained for the purpose of this appraisal exercise. It has been assumed that the title deeds are clear and marketable.

#### **Environmental Conditions**

We have assumed that the subject property is not contaminated and is not adversely affected by any existing or proposed environmental law and any processes which are carried out on the property are regulated by environmental legislation and are properly licensed by the appropriate authorities.

#### **Town Planning**

The permissible land use, zoning, achievable FSI, area statement adopted for purpose of this valuation is based on the information provided by the Client's representative and the same has been adopted for this valuation purpose. VCIPL has assumed the same to be correct and permissible. VCIPL has not validated the same from any authority.

#### Area

Based on the information provided by the Client, we understand that the subject property is a contiguous land parcel admeasuring 1,250.00 Sq. Ft.

#### **Condition & Repair**

In the absence of any information to the contrary, we have assumed that there are no abnormal ground conditions, nor archaeological remains present which might adversely affect the current or future occupation, development or value of the property. The property is free from rat, infestation, structural or latent defect. No currently known deleterious or hazardous materials or suspect techniques will be used in the construction of or subsequent alteration or additions to the property and comments made in the property details do not purport to express an opinion about, or advise upon, the condition of uninspected parts and should not be taken as making an implied representation or statement about such parts

#### Valuation Methodology

For the purpose of this valuation exercise, the valuation methodology used is Direct Comparison Approach Method and proposed Highest and Best Use model is used for analysing development potential.

The Direct Comparison Approach involves a comparison of the property being valued to similar properties that have actually been sold in arms - length transactions or are offered for sale. This approach demonstrates what buyers have historically been willing to pay (and sellers willing to accept) for similar properties in an open and competitive market and is particularly useful in estimating the value of the land and properties that are typically traded on a unit basis.





In case of inadequate recent transaction activity in the subject micro-market, the appraiser would collate details of older transactions. Subsequently, the appraiser would analyse rental / capital value trends in the subject micro-market in order to calculate the percentage increase / decrease in values since the date of the identified transactions. This percentage would then be adopted to project the current value of the same.

Where reliance has been placed upon external sources of information in applying the valuation methodologies, unless otherwise specifically instructed by Client and/or stated in the valuation, VCIPL has not independently verified that information and VCIPL does not advise nor accept it as reliable. The person or entity to whom the report is addressed acknowledges and accepts the risk that if any of the unverified information in the valuation is incorrect, then this may have an effect on the valuation.

#### Not a Structural Survey

We state that this is a valuation report and not a structural survey

#### Other

All measurements, areas and ages quoted in our report are approximate

#### Legal

We have not made any allowances with respect to any existing or proposed local legislation relating to taxation on realization of the sale value of the subject property. VCIPL is not required to give testimony or to appear in court by reason of this appraisal report, with reference to the property in question, unless arrangement has been made thereof. Further, no legal advice on any aspects has been obtained for the purpose of this appraisal exercise

# Property specific assumptions

Based on inputs received from the client and site visit conducted, we understand that the subject property is currently contiguous land parcel admeasuring 1,250.00 Sq. Ft.

#### **ASSUMPTIONS, CAVEATS, LIMITATION AND DISCLAIMERS**

- 1. We assume no responsibility for matters of legal nature affecting the property appraised or the title thereto, nor do we render our opinion as to the title, which is assumed to be good and marketable.
- 2. The property is valued as though under responsible ownership.
- 3. It is assumed that the property is free of liens and encumbrances.
- 4. It is assumed that there are no hidden or unapparent conditions of the subsoil or structure that would render it more or less valuable. No responsibility is assumed for such conditions or for engineering that might be required to discover such factors.
- 5. There is no direct/ indirect interest in the property valued.
- 6. The rates for valuation of the property are in accordance with the Govt. approved rates and prevailing market rates.



#### **APPENDIX V**

#### MODEL CODE OF CONDUCT FOR VALUERS

# {Adopted in line with Companies (Registered Valuers and Valuation Rules, 2017)}

All valuers empanelled with bank shall strictly adhere to the following code of conduct:

### Integrity and Fairness

- 1. A valuer shall, in the conduct of his/its business, follow high standards of integrity and fairness in all his/its dealings with his/its clients and other valuers.
- 2. A valuer shall maintain integrity by being honest, straightforward, and forthright in all professional relationships.
- 3. A valuer shall endeavour to ensure that he/it provides true and adequate information and shall not misrepresent any facts or situations.
- 4. A valuer shall refrain from being involved in any action that would bring disrepute to the profession.
- 5. A valuer shall keep public interest foremost while delivering his services.

### **Professional Competence and Due Care**

- 6. A valuer shall render at all times high standards of service, exercise due diligence, ensure proper care and exercise independent professional judgment.
- 7. A valuer shall carry out professional services in accordance with the relevant technical and professional standards that may be specified from time to time.
- 8. A valuer shall continuously maintain professional knowledge and skill to provide competent professional service based on up-to-date developments in practice, prevailing regulations / guidelines and techniques.
- 9. In the preparation of a valuation report, the valuer shall not disclaim liability for his/its expertise or deny his/its duty of care, except to the extent that the assumptions are based on statements of fact provided by the company or its auditors or consultants or information available in public domain and not generated by the valuer.
- 10. A valuer shall not carry out any instruction of the client insofar as they are in compatible with the requirements of integrity, objectivity and independence.
- 11. A valuer shall clearly state to his client the services that he would be competent to provide and the services for which he would be relying on other valuers or professionals or for which the client can have a separate arrangement with other valuers.





#### **Independence and Disclosure of Interest**

- 12. A valuer shall act with objectivity in his/its professional dealings by ensuring that his/its decisions are made without the presence of any bias, conflict of interest, coercion, or undue influence of any party, whether directly connected to the valuation assignment or not.
- 13. A valuer shall not take up an assignment if he/it or any of his/its relatives or associates is not independent in terms of association to the company.
- 14. A valuer shall maintain complete independence in his/its professional relationships and shall conduct the valuation independent of external influences.
- 15. A valuer shall wherever necessary disclose to the clients, possible sources of conflicts of duties and interests, while providing unbiased services.
- 16. A valuer shall not deal in securities of any subject company after any time when he/it first becomes aware of the possibility of his / its association with the valuation, and in accordance with the Securities and Exchange Board of India (Prohibition of Insider Trading)Regulations,2015 or till the time the valuation report becomes public, whichever is earlier.
- 17. A valuer shall not indulge in "mandate snatching" or offering "convenience valuations" in order to cater to a company or client's needs.
- 18. As an independent valuer, the valuer shall not charge success fee (Success fees may be defined as a compensation / incentive paid to any third party for successful closure of transaction. In this case, approval of credit proposals).
- 19. In any fairness opinion or independent expert opinion submitted by a valuer, if there has been a prior engagement in an unconnected transaction, the valuer shall declare the association with the company during the last five years.

### Confidentiality

20. A valuer shall not use or divulge to other clients or any other party any confidential information about the subject company, which has come to his / its knowledge without proper and specific authority or unless there is a legal or professional right or duty to disclose.

#### **Information Management**

- 21. A valuer shall ensure that he/ it maintains written contemporaneous records for any decision taken, the reasons for taking the decision, and the information and evidence in support of such decision. This shall be maintained so as to sufficiently enable a reasonable person to take a view on the appropriateness of his /its decisions and actions.
- 22. A valuer shall appear, co-operate and be available for inspections and investigations carried out by the authority, any person authorised by the authority, the registered valuers organisation with which he/it is registered or any other statutory regulatory body.
- 23. A valuer shall provide all information and records as may be required by the authority, the





Tribunal, Appellate Tribunal, the registered valuers organisation with which he/it is registered, or any other statutory regulatory body.

24. A valuer while respecting the confidentiality of information acquired during the course of performing professional services, shall maintain proper working papers for a period of three years or such longer period as required in its contract for a specific valuation, for production before a regulatory authority or for a peer review. In the event of a pending case before the Tribunal or Appellate Tribunal, the record shall be maintained till the disposal of the case.

## Gifts and hospitality:

- 25. A valuer or his / its relative shall not accept gifts or hospitality which undermines or affects his independence as a valuer.
  - Explanation, For the purposes of this code the term 'relative' shall have the same meaning as defined in clause (77) of Section 2 of the Companies Act, 2013 (18 of 2013).
- 26. A valuer shall not offer gifts or hospitality or a financial or any other advantage to a public servant or any other person with a view to obtain or retain work for himself / itself, or to obtain or retain an advantage in the conduct of profession for himself / itself.

#### Remuneration and Costs.

- 27. A valuer shall provide services for remuneration which is charged in a transparent manner, is a reasonable reflection of the work necessarily and properly undertaken, and is not inconsistent with the applicable rules.
- 28. A valuer shall not accept any fees or charges other than those which are disclosed in a written contract with the person to whom he would be rendering service.

### Occupation, employability and restrictions.

- 29. A valuer shall refrain from accepting too many assignments, if he/it is unlikely to be able to devote adequate time to each of his/ its assignments.
- 30. A valuer shall not conduct business which in the opinion of the authority or the registered valuer organisation discredits the profession.

For VASTUKALA CONSULTANTS (I) PVT. LTD.

Director

Auth. Sign.

Manoj B. Chalikwar Registered Valuer Chartered Engineer (India) Reg. No. IBBI / RV / 07/2018/10366 Reg. No. CAT-I-F-1763



