



Valuation Report of the Immovable Property



Details of the property under consideration:

Name of Owner: Shri. Ramesh Maruti Raut & Sau. Yogita Ramesh Raut

Residential Land and Proposed Building on Plot No. 13, Ground + 2nd Upper Floor, Survey No. 614 / 1 / 1, Near Juganu Dhaba, Sagar Village, Adgaon Mhasrul Road, Village - Adgaon, Taluka & District - Nashik, PIN Code - 422 003, State - Maharashtra, Country - India

Latitude Longitude: 20°02'02.0"N 73°50'29.4"E

Valuation Done for:

Union Bank of India Gangapur Road Branch

Shree Ganesh Avenue, Gangapur Road, Nashik - 422 013, State - Maharashtra, Country - India.

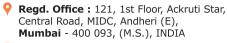


Nashik: 4, 1st Floor, Madhusha Elite, Vrundavan Nagar, Jatra-Nandur Naka Link Road, Adgaon, Nashik - 422 003, (M.S.) E-mail: nashik@vastukala.org, Tel.: +91 253 4068262 / 9890380564

Our Pan India Presence at:

Aurangabad Mumbai **♀** Nanded Thane Delhi NCR ? Nashik

🦞 Rajkot **♀** Raipur Ahmedabad
 ♀ Jaipur



TeleFax: +91 22 28371325/24

CIN: U74120MH2010PTC207869 MSME Reg. No.: UDYAM-MH-18-0083617 An ISO 9001:2015 Certified Company





Valuation Report Prepared For: UBI / Gangapur Road Branch / Shri. Ramesh Maruti Raut & Other (31476/2300645) Page 2 of 22

Vastu/Nashik/05/2023/31475/2300645 17/19-259-RPV

Date: 17.05.2023

VALUATION OPINION REPORT

This is to certify that the property bearing Residential Land and Proposed Building on Plot No. 13, Ground + 2nd Upper Floors, Survey No. 614 / 1 / 1, Near Juganu Dhaba, Sagar Village, Adgaon Mhasrul Road, Village – Adgaon, Taluka & District - Nashik, PIN Code – 422 003, State – Maharashtra, Country – India belongs to **Shri.** Ramesh Maruti Raut & Sau. Yogita Ramesh Raut.

Boundaries of the property.

North : Open Plot
South : Open Plot
East : Road
West : Open Plot

Considering various parameters recorded, existing economic scenario, and the information that is available with reference to the development of neighborhood and method selected for valuation, we are of the opinion that, the property premises can be assessed and valued for Fair Market Value purpose at

Particulars	Fair Market Value In (₹)	Realizable Value In (₹)	Distress Sale Value In (₹)	Insurable Value In (₹)
Land and Building (Full Value after completion)	₹ 1,01,64,210/-	₹ 96,56,000/-	₹ 81,31,368/-	46,83,126/-
Land and Building (Proportionate Value at present)	₹ 52,05,606/-	₹ 49,45,326/-	₹ 41,64,485/-	₹ 4,68,313/-

As per Site Inspection 10% Construction Work is Completed.

The valuation of the property is based on the documents produced by the concern. Legal aspects have not been taken into considerations while preparing this valuation report.

Hence certified

For VASTUKALA CONSULTANTS (I) PVT. LTD.



Director Auth. Sign.

Sharadkumar B. Chalikwar

Govt. Reg. Valuer

Chartered Engineer (India)

Reg. No. (N) CCIT/1-14/52/2008-09

Nashik: 4, 1st Floor, Madhusha Elite, Vrundavan Nagar, Jatra-Nandur Naka Link Road, Adgaon, Nashik - 422 003, (M.S.) E-mail: nashik@vastukala.org, Tel.: +91 253 4068262 / 9890380564



 ♥ Mumbai
 ♥ Aurangabad
 ♥ Pune
 ♥ Rajkot

 ♥ Thane
 ♥ Nanded
 ♥ Indore
 ♥ Raipur

 ♥ Delhi NCR
 ♥ Nashik
 ♥ Ahmedabad
 ♥ Jaipur

Regd. Office: 121, 1st Floor, Ackruti Star, Central Road, MIDC, Andheri (E), Mumbai - 400 093, (M.S.), INDIA

TeleFax: +91 22 28371325/24

mumbai@vastukala.org



Vastukala Consultants (I) Pvt. Ltd.

121, 1st Floor, Ackruti Star, Central Road, MIDC, Andheri (E), Mumbai - 400 093

To, The Branch Manager Union Bank of India Gangapur Road Branch

Shree Ganesh Avenue, Gangapur Road, Nashik - 422 013, State – Maharashtra, Country – India.

VALUATION REPORT (IN RESPECT OF RESIDENTIAL LAND AND BUILDING)

	VALUATION REPORT (IN RES	PECI	FOF RESIDENTIAL LAND AND BUILDING)
I	General		R
1.	Purpose for which the valuation is made	: ,	As per the request from Union Bank of India, Gangapur
			Road Branch to assess Market value of the property for
			loan purpose.
2.	a) Date of inspection	/:	04.05.2023
	b) Date on which the valuation is made	:	17.05.2023
3	List of documents produced for perusal:		
	1) Copy of Vide Agreement Dated	10.06.2	2022 between Shri. Ramesh Maruti Raut & Sau. Yogita
	Ramesh Raut (Owner) AND Shri. S	antosh	n Ashok Hawaldar (Seller).
	2) Copy of Approved Building Plan	Accom	panying Commencement Certificate No. C2 / 400 / 2023
	dated 17.01.2023 issued by Sectio	nal Eng	gineer Town Planning, Nashik Municipal Corporation.
		•	ent Certificate No. LND / BP / C2 / 400 / 2023 dated
	17.01.2023 issued by Nashik Muni		
4.	Name of the owner(s) and his / their	•	Shri. Ramesh Maruti Raut &
'-	address (es) with Phone no. (details or		Sau. Yogita Ramesh Raut.
	share of each owner in case of join		Odd. Togita Ramesii Radt.
	ownership)		
			Address: Residential Land and Proposed Building on
			Plot No. 13, Ground + 2 nd Floor, Survey No. 614 / 1 / 1,
			Near Juganu Dhaba, Sagar Village, Adgaon Mhasrul
	,		Road, Village – Adgaon, Taluka & District - Nashik, PIN
	Think.lnn	OV	Code – 422 003, State – Maharashtra, Country – India.
			Contact Person:
			Mr. Pralhad Sir (Bank Staff)
			Contact No.:+ 91 8830182676
5.	Brief description of the property (Including	:	
	Leasehold / freehold etc.)		



The property under consideration is Freehold residential land and Building standing thereof. It is well connected with road and train. The property is at 10.5 Km. travelling distance from nearest railway station Nashik Road.

Plot:

The plot under valuation is Freehold residential plot. As per Sale deed and Approved Plan Plot area 221.65 Sq. M., which is considered for valuation.

As per Approved Plan Built up area is 262.36 Sq. M. which is considered for valuation.

Structure:

As per Approved Plan, the composition of Building is as under:

. to poi / to provod : jain, and confiperation of 2 and ing to do an area.	
Composition (As per Approved Plan)	Built Up (in Sq.mtr)
Ground Floor (Parking)	-
Proposed First Floor & Second (Flat No. 1 & 2) - Living, Kitchen, 3	131.18.00
Bedrooms, Pooja Room, 3 Toilets, Balcony + Passage	124 40 00
	131.18.00
Total Built Up Area	262.36.00

At the time of inspection, the property was under Construction. Extent of completion are as under:

	RCC Footing / Foundation Completed		RCC Plinth	Completed
	Total		10%	work completed
6.	Location of property	:		
	a) Plot No. / Survey No.	:	Survey No. 614 / 1 / 1	1, Plot No. 13
	b) Door No.	:	Residential Land and	Proposed Building on Plot No.13
	c) T.S. No. / Village	:	Village – Adgaon	
	d) Ward / Taluka	/	Taluka – Nashik	
	e) Mandal / District	:	District – Nashik	
7.	Postal address of the property	:	Residential Land and	Proposed Building on Plot No. 13,
			Ground + 2 nd Floor, S	urvey No. 614 / 1 / 1, Near Juganu
			Dhaba, Sagar Village	e, Adgaon Mhasrul Road, Village -
	-1 - 1		Adgaon, Taluka & Dis	strict - Nashik, PIN Code - 422 003,
	Think.Inno	VC	State – Maharashtra,	
8.	City / Town	:	Village – Adgaon	
	Residential area	:	Yes	
	Commercial area	:	No	
	Industrial area	:	No	
9.	Classification of the area	:		
	i) High / Middle / Poor	:	Middle Class	
	ii) Urban / Semi Urban / Rural	:	Urban	
10.	Coming under Corporation limit / Village	:	Village – Adgaon	
	Panchayat / Municipality		Nashik Municipal Corp	poration.
11.	Whether covered under any State / Central	:	No	
	Govt. enactments (e.g., Urban Land Ceiling			
	Act) or notified under agency area/			
	scheduled area / cantonment area			
12.	In Case it is Agricultural land, any	:	N.A.	



conversion to house site plots is contemplated 13. Boundaries of the property (Plot) North South East West Deen Plot Road West Doen Plot 14.1 Dimensions of the site Boundaries of the property (Row House) 14.2 Latitude, Longitude & Co-ordinates of : 20°02'02.0"N 73°50'29	te As per Actual Deed Plot No. 12 Plot No. 14 9 M. Colony Road Open Space of Gat
13. Boundaries of the property (Plot) North South East West Deen Plot Road West Open Plot The property (Row House) 14.1 Dimensions of the site Boundaries of the property (Row House) 14.2 Latitude, Longitude & Co-ordinates of : 20°02'02.0"N 73°50'29	Plot No. 12 Plot No. 14 9 M. Colony Road
North :	Plot No. 12 Plot No. 14 9 M. Colony Road
South : Open Plot	Plot No. 14 9 M. Colony Road
East : Road West : Open Plot 14.1 Dimensions of the site Boundaries of the property (Row House) 14.2 Latitude, Longitude & Co-ordinates of : 20°02'02.0"N 73°50'29	9 M. Colony Road
West : Open Plot 14.1 Dimensions of the site Boundaries of the property (Row House) 14.2 Latitude, Longitude & Co-ordinates of : 20°02'02.0"N 73°50'29	,
14.1 Dimensions of the site Boundaries of the property (Row House) As per the Docum 14.2 Latitude, Longitude & Co-ordinates of : 20°02'02.0"N 73°50'29	Onen Space of Gat
Boundaries of the property (Row House) As per the Docum 14.2 Latitude, Longitude & Co-ordinates of : 20°02'02.0"N 73°50'29	No. 615
14.2 Latitude, Longitude & Co-ordinates of : 20°02'02.0"N 73°50'29	<u> </u>
14.2 Latitude, Longitude & Co-ordinates of : 20°02'02.0"N 73°50'29	ents As per Actual Site
Property	
15. Extent of the site : Plot Area = 221.65 So (Area as per As p	Approved Plan) 86 Sq. M.
16. Extent of the site considered for Valuation : Plot Area = 221.65 Sc (Area as per As per As per As per As per As Built Up Area = 262.3 (Area as per Approve)	Approved Plan) 86 Sq. M.
17. Whether occupied by the owner / tenant? If cocupied by tenant since how long? Rent Building is under const	
received per month.	
II CHARACTERSTICS OF THE SITE	
Classification of locality : Middle Class	
Development of surrounding areas : Developing	
Possibility of frequent flooding/ sub-merging : No	
4. Feasibility to the Civic amenities like : Available	
School, Hospital, Bus Stop, Market etc.	
5. Level of land with topographical conditions : Square	
6. Shape of land : Regular	
7. Type of use to which it can be put : For Residential purpos	S C
o. Any usage restriction . Residential	
9. Is plot in town planning approved layout? : Yes	
10. Corner plot or intermittent plot? : Corner	
11. Road facilities : Yes	
12. Type of road available at present : B.T. Road	
13. Width of road – is it below 20 ft. or more : Above 20 ft than 20 ft.	
14. Is it a Land – Locked land? : No	
15. Water potentiality : Proposed Municipal W	/ater supply
	to Municipal Sewerage System
17. Is Power supply is available in the site : Proposed MSEDCL	,
18. Advantages of the site : Located in developing	area





40	On relations and the time of the time		NI.
19.	Special remarks, if any like threat of	:	No
	acquisition of land for publics service		
	purposes, road widening or applicability		
	of CRZ provisions etc. (Distance from		
	sea-cost / tidal level must be		
	incorporated)		
Part -	- A (Valuation of land)		
1	Size of plot	:	Plot Area = 221.65 Sq. M.
			(Area as per As per Approved Plan)
	North & South	:	
	East & West	:	
2	Total extent of the plot	:	
3	Prevailing market rate (Along with details /	:	₹ 20,000.00 to ₹ 25,000.00 per Sq. M.
	reference of at least two latest deals /		
	transactions with respect to adjacent		
	properties in the areas)		
4	Ready Reckoner rate obtained from the		₹ 7,900.00 per Sq. M.
	Register's for land		,
5	Assessed / adopted rate of valuation	1:	₹ 21,000.00 per Sq. M.
6	Estimated value of land	<u> </u>	₹ 46,54,650.00
	- B (Valuation of Building)		
1	Technical details of the building		
	a) Type of Building (Residential /	:	Proposed Residential Use
	Commercial / Industrial)		1 Toposed Residential Ose
	b) Type of construction (Load bearing /	:	RCC framed structure
	RCC / Steel Framed)	•	Troo named structure
	c) Year of construction		Building is under construction
	d) Number of floors and height of each		Proposed Ground Floor + Second Floor
	floor including basement, if any		Troposed Ground Floor - Geoond Floor
	e) Plinth area floor-wise	./	Structure Area:
	c) I min area noor-wise		Built Up Area = 262.36 Sq. M.
			(Area as per Approved Plan)
	Condition of the building		Building is under construction
	i) Exterior – Excellent, Good, Normal,	÷	Building is under construction
	Poor		
	ii) Interior – Excellent, Good, Normal, Poor	D:V	Building is under construction
	f) Date of issue and validity of layout of	:	Copy of Approved Building Plan Accompanying
	approved map		Commencement Certificate No. C2 / 400 / 2023 dated
	g) Approved map / plan issuing authority	:	17.01.2023 issued by Sectional Engineer Town Planning,
	5, 11 1 1 1 3 1 3 3 1 1 1 1 1 1 1 1 1 1 1		Nashik Municipal Corporation.
	h) Whether genuineness or authenticity of	:	Yes
	approved map / plan is verified		
	i) Any other comments by our	:	No.
	empanelled valuers on authentic of		
	•		
	approved plan		

Specifications of construction (floor-wise) in respect of

_	. No.	Description		
1		Foundation	:	Proposed R.C.C Footing
2)	Basement		-





3.	Superstructure	:	R.C.C. Framed Structure
4.	Joinery / Doors & Windows (Please furnish details about size of frames, shutters, glazing, fitting etc. and specify the species of timber	:	Proposed Teak wood door framed with flush doors, Proposed Powder coated aluminum sliding windows
5.	RCC Works	٠.	Proposed R.C.C. Framed Structure
6.	Plastering	٠.	Proposed Cement plastering.
7.	Flooring, Skirting, dado	٠.	Proposed Vitrified tiles flooring
8.	Special finish as marble, granite, wooden paneling, grills etc.	•••	Proposed Granite
9.	Roofing including weather proof course		Proposed RCC slab roofing
10.	Drainage	:	Proposed Underground Sewerage connected to Municipal drain lines

2.	Compound Wall	1	Proposed -Yes
	Height	/ :	Proposed 5' BBM
	Length	:	
	Type of construction	:	
3.	Electrical installation	:	Provided as per requirement
	Type of wiring		Provided as per requirement
	Class of fittings (superior / ordinary / poor)	:	Provided as per requirement
	Number of light points	:	Provided as per requirement
	Fan points	:	Provided as per requirement
	Spare plug points	:	Provided as per requirement
	Any other item	:	-
4.	Plumbing installation		Provided as per requirement
	a) No. of water closets and their type	:	Provided as per requirement
	b) No. of wash basins	:	Provided as per requirement
	c) No. of urinals	:,	Provided as per requirement
	d) No. of bath tubs	1	Provided as per requirement
	e) Water meters, taps etc.	:	Provided as per requirement
	f) Any other fixtures	:	Provided as per requirement

Part -	- C (Extra Items)	-	Amount in ₹
1.	Portico Think Inno	\ /	Included in the Cost of Construction
2.	Ornamental front door	>	Included in the Cost of Construction
3.	Sit out / Verandah with steel grills	:	Included in the Cost of Construction
4.	Overhead water tank		Included in the Cost of Construction
5.	Extra steel / collapsible gates	• •	Included in the Cost of Construction
	Total		

Part -	- D (Amenities)	:	Amount in ₹
1.	Wardrobes		Included in the Cost of Construction
2.	Glazed tiles		Included in the Cost of Construction
3.	Extra sinks and bath tub	:	Included in the Cost of Construction
4.	Marble / ceramic tiles flooring	:	Included in the Cost of Construction
5.	Interior decorations		Included in the Cost of Construction
6.	Architectural elevation works		Included in the Cost of Construction





Valuation Report Prepared For: UBI / Gangapur Road Branch / Shri. Ramesh Maruti Raut & Other (31476/2300645) Page 8 of 22

7.	Paneling works	Included in the Cost of Construction
8.	Aluminum works	Included in the Cost of Construction
9.	Aluminum hand rails	Included in the Cost of Construction
10.	False ceiling	Included in the Cost of Construction
	Total	

Part -	- E (Miscellaneous)	:	Amount in ₹
1.	Separate toilet room	•	Included in the Cost of Construction
2.	Separate lumber room	:	Included in the Cost of Construction
3.	Separate water tank / sump	:	Included in the Cost of Construction
4.	Trees, gardening	:	Included in the Cost of Construction
	Total		

Part -	F (Services)	:/	Amount in ₹
1.	Water supply arrangements	/-	Included in the Cost of Construction
2.	Drainage arrangements	/ :	Included in the Cost of Construction
3.	Compound wall	1:	Included in the Cost of Construction
4.	C.B. deposits, fittings etc.	:	Included in the Cost of Construction
5.	Pavement		Included in the Cost of Construction
	Total		

Government Value

Particulars	Area in Sq. M.	Rate in ₹	Value in ₹
Land	221.65	7,900.00	17,51,035.00
Structure	As per valu	ation table	55,09,560.00
	Total		72,60,595.00

A) Land:

Particulars	Area in Sq. M.	Rate in ₹	Value in ₹
Land	221.65	21000.00	₹ 46,54,650/-
		Fair Market Value In (₹)	₹ 46,54,650/-

B) Structure:

D/ Otractare.						
Particulars	Built Up Area	Year Of Const.	Estimated Replacement Rate	Age Of Building	Rate to be Consider	Value to be Consider
	(Sq. M.)		(₹)	In Years	(₹)	(₹)
First +	262.36.00	-	21,000.00	0	21,000.00	55,09,560.00
Second						
Floor						
					Total	55,09,560.00
	Work Completed 10%					10%
	Proportionate Value 5,50,956.00					

Abstract of the entire property

Part – A	Land	:	₹ 46,54,650.00
Part – B	Building	:	₹ 55,09,560.00
Part – C	Compound wall	:	N.A.
Part - D	Amenities	:	N.A.
Part – E	Pavement	:	N.A.





Valuation Report Prepared For: UBI / Gangapur Road Branch / Shri. Ramesh Maruti Raut & Other (31476/2300645) Page 9 of 22

Part – F	Services	:	N.A.	
	Summary of Valuation		Full Value after completion	Proportionate Value at present
	Total Value of the Property (A + B)	::	₹ 1,01,64,210.00	₹ 52,05,606.00
	Realizable Value	:	₹ 96,56,000.00	₹ 49,45,326.00
	Distress Sale Value	:	₹ 81,31,368.00	₹ 41,64,485.00
	Total Insurable value (Full Replacement Cost - Subsoil Structure Cost (15%)	:	₹ 46,83,126.00	₹ 4,68,313.00
Remarks	For the purpose of valuation, w Approved Plan.	/e ł	nave considered the Plot	area & Built Up Area as per

The cost approach is a Real Property Valuation method which considers the value of a property as the cost of the land plus the replacement cost of the building (construction costs) minus the physical and functional depreciation.

This approach is most commonly used for real estate properties that are not easily sold like schools, hospitals, government buildings and above type of property. Land cost can be estimated using the Sales Comparison Approach by studying recent sales of land close to the subject property, and these sales should be comparable in size and location with subject property. There are different ways to estimate replacement costs, the most common being finding out the cost to build a square foot of comparable properties multiplied by the total square footage of the building. The cost approach is commonly used for Residential Bungalow, Residential Building and properties mentioned above. As the property is an residential land and building thereof, we have adopted Cost approach / Land and Building Method for the purpose of valuation. The Price for similar type of property in the nearby vicinity is in the range of ₹ 20,000.00 to ₹ 25,000.00 per Sq. M. for land Considering the rate with attached report, current market conditions, demand and supply position, Land size, location, sustained demand for residential building / Plot, all round development of commercial and residential application in the locality etc.

We estimate ₹ 21,000.00 per Sq. M. for Land with appropriate cost of construction for valuation.

The salability of the property is: Normal Likely rental values in future in: N.A. Any likely income it may generate: Nil

Think.Innovate.Create



Actual Site Photographs





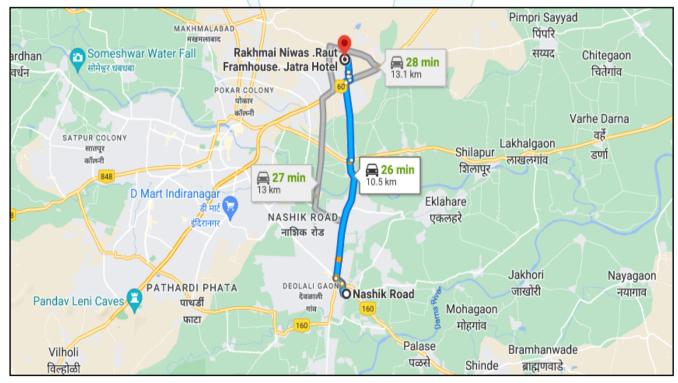






Route Map of the property





Latitude Longitude: 20°02'02.0"N 73°50'29.4"E

Note: The Blue line shows the route to site from nearest Railway Station(Nashik– 10.5 Km.)





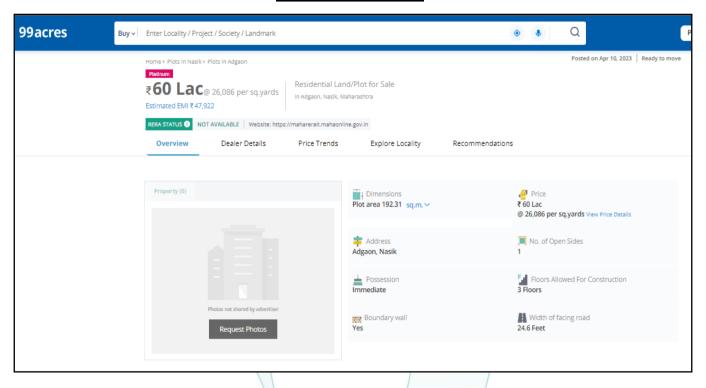
Ready Reckoner Rate

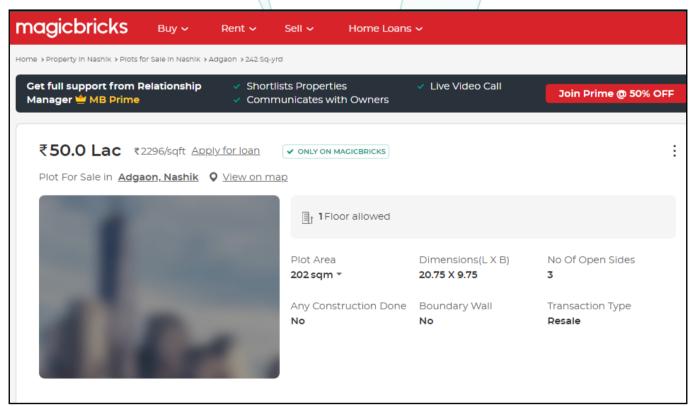


Think.Innovate.Create



Price Indicators







Valuation Report Prepared For: UBI / Gangapur Road Branch / Shri. Ramesh Maruti Raut & Other (31476/2300645) Page 14 of 22

As a result of my appraisal and analysis, it is my considered opinion that the present Market value of the above property in the prevailing condition with aforesaid specifications is

Particulars	Fair Market Value In (₹)	Realizable Value In (₹)	Distress Sale Value In (₹)	Insurable Value In (₹)
Land and Building (Full Value after completion)	₹ 1,01,64,210/-	₹ 96,56,000/-	₹ 81,31,368/-	46,83,126/-
Land and Building (Proportionate Value at present)	₹ 52,05,606/-	₹ 49,45,326/-	₹ 41,64,485/-	₹ 4,68,313/-

Place: Nashik Date: 17.05.2023

For VASTUKALA CONSULTANTS (I) PVT. LTD.

Director

Auth. Sign.

Sharadkumar B. Chalikwar

Govt. Reg. Valuer Chartered Engineer (India)

Reg. No. (N) ČCIT/1-14/52/2008-09

Certificate

This is to certify Copy of Approved Building Plan Accompanying Commencement Certificate No. C2 / 400 / 2023 dated 17.01.2023 issued by Nashik Municipal Corporation, is genuine & construction is as per copy of Approved Building Plan furnished

The undersigne	d has inspected the property detailed in the Valuation Report dated
on	. We are satisfied that the fair and reasonable market value of the property is
₹	Rupees k.Innovate.Create
	only).
Date	

Signature (Name of the Branch Manager with Official seal)

Ε	Enclosures				
	Declaration From Valuers (Annexure- I)	Attached			
	Model code of conduct for valuer - (Annexure II)	Attached			





Annexure-II

DECLARATION FROM VALUERS

- I, hereby declare that:
- a. The information furnished in my valuation report dated 17.05.2023 is true and correct to the best of my knowledge and belief and I have made an impartial and true valuation of the property.
- b. I have no direct or indirect interest in the property valued;
- c. I/ my authorized representative have personally inspected the property on 04.05.2023 The work is not sub - contracted to any other valuer and carried out by myself.
- d. I have not been convicted of any offence and sentenced to a term of Imprisonment;
- e. I have not been found guilty of misconduct in my professional capacity.
- f. I have read the Handbook on Policy, Standards and procedure for Real Estate Valuation, 2011 of the IBA and this report is in conformity to the "Standards" enshrined for valuation in the Part B of the above handbook to the best of my ability.
- g. I have read the International Valuation Standards (IVS) and the report submitted to the Bank for the respective asset class is in conformity to the "Standards" as enshrined for valuation in the IVS in "General Standards" and "Asset Standards" as applicable. The valuation report is submitted in the prescribed format of the bank.
- h. I abide by the Model Code of Conduct for empanelment of valuer in the Bank. (Annexure III A signed copy of same to be taken and kept along with this declaration)
- i. I am registered under Section 34 AB of the Wealth Tax Act, 1957.
- j. I am Director of the company, who is competent to sign this valuation report.
- k. Further, I hereby provide the following information.



Sr.	Particulars	Valuer comment
No.		
1.	Background information of the asset being valued;	The property under consideration was purchased by Shri. Ramesh Maruti Raut & Sau. Yogita Ramesh Raut from Shri. Santosh Ashok Hawaldar vide Agreement Dated.14.07.2016
2.	Purpose of valuation and appointing authority	As per the request from Union Bank of India Gangapur Road Branch, Nashik to assess Market value of the property for loan purpose.
3.	Identity of the valuer and any other experts involved in the valuation;	Sharadkumar B. Chalikwar- Regd. Valuer Manoj B. Chalikwar – Regd. Valuer Sanjay Phadol- Regional Technical Manager Swapnil Wagh –Valuation Engineer Vinita Surve – Technical Officer Rushikesh Pingle – Technical Manager
4.	Disclosure of valuer interest or conflict, if any;	We have no interest, either direct or indirect, in the property valued. Further to state that we do not have relation or any connection with property owner / applicant directly or indirectly. Further to state that we are an independent Valuer and in no way related to property owner / applicant
5.	Date of appointment, valuation date and date of report;	Date of Appointment – 04.05.2023 Valuation Date – 17.05.2023 Date of Report – 17.05.2023
6.	Inspections and/or investigations undertaken;	Physical Inspection done on 04.05.2023
7.	Nature and sources of the information used or relied upon;	 Market Survey at the time of site visit Ready Reckoner rates / Circle rates Online search for Registered Transactions Online Price Indicators on real estate portals Enquiries with Real estate consultants Existing data of Valuation assignments carried out by us
8.	Procedures adopted in carrying out the valuation and valuation standards followed;	Land and Building Method
9.	Restrictions on use of the report, if any;	This valuation is for the use of the party to whom it is addressed and for no other purpose. No responsibility is accepted to any third party who may use or rely on the whole or any part of this valuation. The valuer has no pecuniary interest that would conflict with the proper valuation of the property.
10.	Major factors that were taken into account during the valuation;	position, Commercial shop size, location, upswing in real estate prices, sustained demand for Residential Plot, all round development of commercial and residential application in the locality etc.
11.	Caveats, limitations and disclaimers to the extent they explain or elucidate the limitations faced by valuer, which shall not be for the purpose of limiting his responsibility for the valuation report.	Attached





Valuation Report Prepared For: UBI / Gangapur Road Branch / Shri. Ramesh Maruti Raut & Other (31476/2300645) Page 17 of 22

Assumptions, Disclaimers, Limitations & Qualifications

Value Subject to Change

The subject appraisal exercise is based on prevailing market dynamics as on 17th May 2023 and does not take into account any unforeseeable developments which could impact the same in the future.

Our Investigations

We are not engaged to carry out all possible investigations in relation to the subject property. Where in our report we identify certain limitations to our investigations, this is to enable the reliant party to instruct further investigations where considered appropriate or where we recommend as necessary prior to reliance. Vastukala Consultants India Pvt. Ltd. (VCIPL) is not liable for any loss occasioned by a decision not to conduct further investigations

Assumptions

Assumptions are a necessary part of undertaking valuations. VCIPL adopts assumptions for the purpose of providing valuation advise because some matters are not capable of accurate calculations or fall outside the scope of our expertise, or out instructions. The reliant party accepts that the valuation contains certain specific assumptions and acknowledge and accept the risk of that if any of the assumptions adopted in the valuation are incorrect, then this may have an effect on the valuation.

Information Supplied by Others

The appraisal is based on the information provided by the client. The same has been assumed to be correct and has been used for appraisal exercise. Where it is stated in the report that another party has supplied information to VCIPL, this information is believed to be reliable but VCIPL can accept no responsibility if this should prove not to be so.

Future Matters

To the extent that the valuation includes any statement as to a future matter, that statement is provided as an estimate and/or opinion based on the information known to VCIPL at the date of this document. VCIPL does not warrant that such statements are accurate or correct.

Map and Plans

Any sketch, plan or map in this report is included to assist the reader while visualising the property and assume no responsibility in connection with such matters.

Site Details

Based on inputs received from Client's representative and site visit conducted, we understand that the subject property is currently a contiguous land parcel admeasuring Plot Area = 221.65 Sq. M. and Built up Area in Sq. M. = 262.36 Owned by Shri. Ramesh Maruti Raut & Sau. Yogita Ramesh Raut. Further, VCIPL has assumed that the subject property is free from any encroachment and is available as on the date of the appraisal.





Valuation Report Prepared For: UBI / Gangapur Road Branch / Shri. Ramesh Maruti Raut & Other (31476/2300645) Page 18 of 22

Property Title

Based on our discussion with the Client, we understand that the subject property is being purchased by Owned by Shri. Ramesh Maruti Raut & Sau. Yogita Ramesh Raut. For the purpose of this appraisal exercise, we have assumed that the subject property has a clear title and is free from any encumbrances, disputes and claims. VCIPL has made no further enquiries with the relevant local authorities in this regard and does not certify the property as having a clear and marketable title. Further, no legal advice regarding the title and ownership of the subject property has been obtained for the purpose of this appraisal exercise. It has been assumed that the title deeds are clear and marketable.

Environmental Conditions

We have assumed that the subject property is not contaminated and is not adversely affected by any existing or proposed environmental law and any processes which are carried out on the property are regulated by environmental legislation and are properly licensed by the appropriate authorities.

Town Planning

The permissible land use, zoning, achievable FSI, area statement adopted for purpose of this valuation is based on the information provided by the Client's representative and the same has been adopted for this valuation purpose. VCIPL has assumed the same to be correct and permissible. VCIPL has not validated the same from any authority.

Area

Based on the information provided by the Client's representative, we understand that the subject property is a owner occupied, contiguous land parcel admeasuring Plot Area = 221.65 Sq. M. and Built up Area in Sq. M. = 262.36

Condition & Repair

In the absence of any information to the contrary, we have assumed that there are no abnormal ground conditions, nor archaeological remains present which might adversely affect the current or future occupation, development or value of the property. The property is free from rat, infestation, structural or latent defect. No currently known deleterious or hazardous materials or suspect techniques will be used in the construction of or subsequent alteration or additions to the property and comments made in the property details do not purport to express an opinion about, or advise upon, the condition of uninspected parts and should not be taken as making an implied representation or statement about such parts

Valuation Methodology

For the purpose of this valuation exercise, the valuation methodology used is Direct Comparison Approach Method and proposed Current Use / Existing Use premise is considered for this assignment.

The Direct Comparison Approach involves a comparison of the property being valued to similar properties that have actually been sold in arms - length transactions or are offered for sale. This approach demonstrates what buyers have historically been willing to pay (and sellers willing to accept) for similar properties in an open and competitive market and is particularly useful in estimating the value of the land and properties that are typically traded on a unit basis.





Valuation Report Prepared For: UBI / Gangapur Road Branch / Shri. Ramesh Maruti Raut & Other (31476/2300645) Page 19 of 22

In case of inadequate recent transaction activity in the subject micro-market, the appraiser would collate details of older transactions. Subsequently, the appraiser would analyse rental / capital value trends in the subject micro-market in order to calculate the percentage increase / decrease in values since the date of the identified transactions. This percentage would then be adopted to project the current value of the same.

Where reliance has been placed upon external sources of information in applying the valuation methodologies, unless otherwise specifically instructed by Client and/or stated in the valuation, VCIPL has not independently verified that information and VCIPL does not advise nor accept it as reliable. The person or entity to whom the report is addressed acknowledges and accepts the risk that if any of the unverified information in the valuation is incorrect, then this may have an effect on the valuation.

Not a Structural Survey

We state that this is a valuation report and not a structural survey

Other

All measurements, areas and ages quoted in our report are approximate

Legal

We have not made any allowances with respect to any existing or proposed local legislation relating to taxation on realization of the sale value of the subject property. VCIPL is not required to give testimony or to appear in court by reason of this appraisal report, with reference to the property in question, unless arrangement has been made thereof. Further, no legal advice on any aspects has been obtained for the purpose of this appraisal exercise

Property specific assumptions

Based on inputs received from the client and site visit conducted, we understand that the subject property is currently in owner possession, contiguous land parcel admeasuring Plot Area = 221.65 Sq. M. and Built up Area in Sq. M. = 262.36

ASSUMPTIONS, CAVEATS, LIMITATION AND DISCLAIMERS

- 1. We assume no responsibility for matters of legal nature affecting the property appraised or the title thereto, nor do we render our opinion as to the title, which is assumed to be good and marketable.
- 2. The property is valued as though under responsible ownership.
- 3. It is assumed that the property is free of liens and encumbrances.
- 4. It is assumed that there are no hidden or unapparent conditions of the subsoil or structure that would render it more or less valuable. No responsibility is assumed for such conditions or for engineering that might be required to discover such factors.
- 5. There is no direct/ indirect interest in the property valued.
- 6. The rates for valuation of the property are in accordance with the Govt. approved rates and prevailing market rates





Annexure - II

MODEL CODE OF CONDUCT FOR VALUERS

(Adopted in line with Companies (Registered Valuers and Valuation Rules, 2017))

All valuers empanelled with bank shall strictly adhere to the following code of conduct:

Integrity and Fairness

- 1. A valuer shall, in the conduct of his/its business, follow high standards of integrity and fairness in all his/its dealings with his/its clients and other valuers.
- 2. A valuer shall maintain integrity by being honest, straightforward, and forthright in all professional relationships.
- 3. A valuer shall endeavour to ensure that he/it provides true and adequate information and shall not misrepresent any facts or situations.
- 4. A valuer shall refrain from being involved in any action that would bring disrepute to the profession.
- 5. A valuer shall keep public interest foremost while delivering his services.

Professional Competence and Due Care

- 6. A valuer shall render at all times high standards of service, exercise due diligence, ensure proper care and exercise independent professional judgment.
- 7. A valuer shall carry out professional services in accordance with the relevant technical and professional standards that may be specified from time to time.
- 8. A valuer shall continuously maintain professional knowledge and skill to provide competent professional service based on up-to-date developments in practice, prevailing regulations / guidelines and techniques.
- 9. In the preparation of a valuation report, the valuer shall not disclaim liability for his/its expertise or deny his/its duty of care, except to the extent that the assumptions are based on statements of fact provided by the company or its auditors or consultants or information available in public domain and not generated by the valuer.
- 10. A valuer shall not carry out any instruction of the client insofar as they are incompatible with the requirements of integrity, objectivity and independence.
- 11. A valuer shall clearly state to his client the services that he would be competent to provide and the services for which he would be relying on other valuers or professionals or for which the client can have a separate arrangement with other valuers.

Independence and Disclosure of Interest

12. A valuer shall act with objectivity in his/its professional dealings by ensuring that his/its decisions





Valuation Report Prepared For: UBI / Gangapur Road Branch / Shri. Ramesh Maruti Raut & Other (31476/2300645) Page 21 of 22

- are made without the presence of any bias, conflict of interest, coercion, or undue influence of any party, whether directly connected to the valuation assignment or not.
- 13. A valuer shall not take up an assignment if he/it or any of his/its relatives or associates is not independent in terms of association to the company.
- 14. A valuer shall maintain complete independence in his/its professional relationships and shall conduct the valuation independent of external influences.
- 15. A valuer shall wherever necessary disclose to the clients, possible sources of conflicts of duties and interests, while providing unbiased services.
- 16. A valuer shall not deal in securities of any subject company after any time when he/it first becomes aware of the possibility of his / its association with the valuation, and in accordance with the Securities and Exchange Board of India (Prohibition of Insider Trading)Regulations,2015 or till the time the valuation report becomes public, whichever is earlier.
- 17. A valuer shall not indulge in "mandate snatching" or offering "convenience valuations" in order to cater to a company or client's needs.
- 18. As an independent valuer, the valuer shall not charge success fee. (Success fees may be defined as a compensation / incentive paid to any third party for successful closure of transaction. In this case, approval of credit proposals).
- 19. In any fairness opinion or independent expert opinion submitted by a valuer, if there has been a prior engagement in an unconnected transaction, the valuer shall declare the association with the company during the last five years.

Confidentiality

20. A valuer shall not use or divulge to other clients or any other party any confidential information about the subject company, which has come to his / its knowledge without proper and specific authority or unless there is a legal or professional right or duty to disclose.

Information Management Think.Innovate.Create

- 21. A valuer shall ensure that he/ it maintains written contemporaneous records for any decision taken, the reasons for taking the decision, and the information and evidence in support of such decision. This shall be maintained so as to sufficiently enable a reasonable person to take a view on the appropriateness of his /its decisions and actions.
- 22. A valuer shall appear, co-operate and be available for inspections and investigations carried out by the authority, any person authorised by the authority, the registered valuers organisation with which he/it is registered or any other statutory regulatory body.
- 23. A valuer shall provide all information and records as may be required by the authority, the Tribunal, Appellate Tribunal, the registered valuers organisation with which he/it is registered, or any other statutory regulatory body.





Valuation Report Prepared For: UBI / Gangapur Road Branch / Shri. Ramesh Maruti Raut & Other (31476/2300645) Page 22 of 22

24. A valuer while respecting the confidentiality of information acquired during the course of performing professional services, shall maintain proper working papers for a period of three years or such longer period as required in its contract for a specific valuation, for production before a regulatory authority or for a peer review. In the event of a pending case before the Tribunal or Appellate Tribunal, the record shall be maintained till the disposal of the case.

Gifts and hospitality:

- 25. A valuer or his / its relative shall not accept gifts or hospitality which undermines or affects his independence as a valuer.
 - Explanation: For the purposes of this code the term 'relative' shall have the same meaning as defined in clause (77) of Section 2 of the Companies Act, 2013 (18 of 2013).
- 26. A valuer shall not offer gifts or hospitality or a financial or any other advantage to a public servant or any other person with a view to obtain or retain work for himself / itself, or to obtain or retain an advantage in the conduct of profession for himself / itself.

Remuneration and Costs.

- 27. A valuer shall provide services for remuneration which is charged in a transparent manner, is a reasonable reflection of the work necessarily and properly undertaken, and is not inconsistent with the applicable rules.
- 28. A valuer shall not accept any fees or charges other than those which are disclosed in a written contract with the person to whom he would be rendering service.

Occupation, employability and restrictions.

- 29. A valuer shall refrain from accepting too many assignments, if he/it is unlikely to be able to devote adequate time to each of his/ its assignments.
- 30. A valuer shall not conduct business which in the opinion of the authority or the registered valuer organisation discredits the profession.

For VASTUKALA CONSULTANTS (I) PVT. LTD.

Director

Auth. Sign.

Sharadkumar B. Chalikwar Govt. Reg. Valuer Chartered Engineer (India) Reg. No. (N) CCIT/1-14/52/2008-09



