



Valuation Report of the Immovable Property



Details of the property under consideration:

Name of Owner: Mrs. Pramila Supada Wadhe

Residential Flat No. 603, 6th Floor "Avesa", Gandhi Nagar, Pokhran Road No. 2, Thane (West), Village - Panchpakhadi, Taluka & District - Thane - 400 601, State - Maharashtra, Country - India.

Latitude Longitude: 19°13'03.8"N 72°58'13.7"E

Ihink.Innovate.Create

Valuation Done for:

State Bank of India **Naupada Branch Thane**

425, Gokhale Road, Naupada, Thane, State - Maharashtra, District - India.



Thane: 101, 1st Floor, B Wing, Beth Shalom, Near Civil Hospital, Thane (W) - 400 601, (M.S.), INDIA E-mail: thane@vastukala.org, Tel.: 80978 82976 / 90216 25621

Our Pan India Presence at:

Aurangabad Pune Mumbai **♀** Nanded Thane

🕈 Delhi NCR 💡 Nashik

- 🦞 Rajkot **?** Raipur Ahmedabad
 ♀ Jaipur



TeleFax: +91 22 28371325/24

CIN: U74120MH2010PTC207869 MSME Reg. No.: UDYAM-MH-18-0083617 An ISO 9001:2015 Certified Company





Valuation Report Prepared For: SBI/ Naupada Branch Thane/ Pramila Supada Wadhe (31007/2300293)

Page 2 of 23

Vastu/Thane/04/2023/31007/2300293 26/08-286-PSVS

Date: 26.04.2023

VALUATION OPINION REPORT

This is to certify that the under-construction property bearing Residential Flat No. 603, 6th Floor "Avesa", Gandhi Nagar, Pokhran Road No. 2, Thane (West), Village – Panchpakhadi, Taluka & District – Thane – 400 601, State - Maharashtra, Country - India belongs to Mrs. Pramila Supada Wadhe Boundaries of the property.

North Pokhran Road No. 2 South Rehab Building East Pokhran Road No. 2

Oberoi Hotel West

Considering various parameters recorded, existing economic scenario, and the information that is available with reference to the development of neighborhood and method selected for valuation, we are of the opinion that, the property premises can be assessed for this particular purpose at ₹ 80,64,000.00 (Rupees Eighty Lakh Sixty Four Thousand Only). As per Site Inspection 16% Construction Work is Completed.

The valuation of the property is based on the documents produced by the concern. Legal aspects have not been taken into considerations while preparing this valuation report.

Hence certified

For VASTUKALA CONSULTANTS (I) PVT. LTD.

Think.Innovate.

Director

Auth. Sign.

Sharadkumar B. Chalikwar

Govt. Reg. Valuer Chartered Engineer (India)

Reg. No. (N) CCIT/1-14/52/2008-09

SBI Empanelment No.: SME/TCC/2021-22/85/13

Encl: Valuation report.



Thane: 101, 1st Floor, B Wing, Beth Shalom, Near Civil Hospital, Thane (W) - 400 601, (M.S.), INDIA E-mail: thane@vastukala.org, Tel.: 80978 82976 / 90216 25621

Our Pan India Presence at:

Mumbai Auranaabad 💡 Nanded Thane Delhi NCR 💡 Nashik

Pune Indore

🦞 Rajkot **♀** Raipur 🕈 Ahmedabad 💡 Jaipur

Regd. Office: 121, 1st Floor, Ackruti Star, Central Road, MIDC, Andheri (E), Mumbai - 400 093, (M.S.), INDIA

TeleFax: +91 22 28371325/24

Vastukala Consultants (I) Pvt. Ltd.

121, 1st Floor, Ackruti Star, Central Road, MIDC, Andheri (E), Mumbai – 400 093.

To, The Assistant General Manager, State Bank of India **Naupada Branch Thane** 425, Gokhale Road, Naupada, Thane, State - Maharashtra, District - India.

VALUATION REPORT (IN RESPECT OF FLAT)

I	General		R
1.	Purpose for which the valuation is made	e :	To assess fair market value of the property for Banking Purpose.
2.	a) Date of inspection	/	
	b) Date on which the valuation is m		: 26.04.2023
4.	 Copy of RERA Registration Certif RERA site). Copy of Commencement Certification 26.08.2021 issued by SRA. Copy of Layout Approved Plan No. 	or perusal: Sale dated 21.04.2023 (6 Pages from Documents). Ation Certificate No. P51700030171 dated 05.08.2021 (As downloaded not Certificate vide No. SRA / ENG / 033 / SEC – 4 / STGOVT / AP documents in the control of the control	
	Think.In	nno	400 601, State – Maharashtra, Country – India. Contact Person: Ms. Vineeta - Sales Manager Contact No. – 99203 84577 Sole Ownership
5.	Brief description of the property (Inclu Leasehold / freehold etc.)	iding :	The property is a residential Flat No. 603 in under construction building. The flat is located on 6th Floor in the said under construction building. The composition of flat as per site information will be 1 Bedroom + Living Room + Kitchen + Bath + WC + Balcony + Passage (i.e., 1BHK with Bath + WC). The property is at 6.4 Km. travelling distance from nearest railway station Thane.
			At the time of inspection, the property was under construction. Extent of completion are as under:



Ground Floor Completed Podium Completed Amenity Floor Completed RCC Floors 2 ^{rd Floor Completed 2^{rd Floor Completed}}</sup></sup></sup></sup></sup></sup></sup></sup></sup></sup></sup></sup></sup></sup></sup></sup></sup></sup></sup></sup></sup></sup></sup></sup></sup></sup></sup></sup></sup></sup></sup></sup></sup></sup></sup></sup></sup></sup></sup></sup></sup></sup></sup></sup></sup></sup></sup></sup></sup></sup></sup></sup></sup></sup></sup></sup></sup></sup></sup></sup></sup></sup></sup></sup></sup></sup></sup></sup></sup></sup></sup></sup></sup></sup></sup></sup></sup></sup></sup></sup></sup></sup></sup>		Fo	oundation	Completed		RCC Plinth	Completed	
Total		G	round Floor	Completed		Podium	Completed	
6. Location of property a) Plot No. / Survey No. b) Door No. c) C.T.S. No. / Village d) Ward / Taluka e) Mandal / District f) Date of issue and validity of layout of approved map / plan issuing authority h) Whether genuineness or authenticity of approved map/ plan is verified i) Any other comments by our empanelled valuers on authentic of approved map / plan is verified i) Any other comments by our empanelled valuers on authentic of approved plan 7. Postal address of the property 7. Postal address of the property 8. City / Town Residential area Commercial area Industrial area Commercial area Industrial area 9. Classification of the area i) High / Middle / Poor ii) Urban / Semi Urban / Rural 10. Coming under Corporation limit / Village - Panchpakhadi, Taluka & District - Thane - 400 601, State - Maharashtra, Country - India. 11. Whether covered under any State / Central Govt. enactments (e.g., Urban Land Ceiling Act) or notified under agency arear scheduled area / cantonment area 12. Boundaries of the property North East i) West 13. Dimensions of the site Survey No. 506 (Part) of Village - Panchpakhadi Tilalka - Thane Residential Flat No. 603 (Part) and No. MMR, SRA / ENG / 033 / Sec - 4 / STGOVT / AP dated 18.06.2021 issued by SRA (As downloaded from RERA site). No Residential Flat No. 603, 6 th Floor "Avesa", Gandhi Nagar, Pokhran Road No. 2, Thane (West), Village - Panchpakhadi, Taluka & District - Thane - 400 601, State - Maharashtra, Country - India. No Site - Maharashtra		Aı	menity Floor			RCC Floors	2 nd Floor Completed	
a) Plot No. / Survey No. b) Door No. c) C.T.S. No. / Village d) Ward / Tatuka e) Mandal / District f) Date of issue and validity of layout of approved map / plan issuing authority f) Whether genuineness or authenticity of approved map / plan is verified i) Any other comments by our empanelled valuers on authentic of approved plan 7. Postal address of the property 8. City / Town Residential area Commercial area i) High / Middle / Poor ii) Urban / Semi Urban / Rural covi, enactments (e.g., Urban Land Ceiling Act) or notified under agency area/ scheduled area / cantonment area 12. Boundaries of the site 13 Dimensions of the site 19 Non / Whether comment area 10 Dimensions of the site 10 Door No. 2 Residential Flat No. 603, 6th Floor "Avesa", Gandhi Nagar, Pokhran Road No. 2 Existing Chawl Tank South Sale Panchpakhadi, Taluka & District – Thane – 400 601, State – Maharashtra, Country – India. 3 Survey No. 506 (Part) of Village – Panchpakhadi, Taluka & District – Thane – 400 601, State – Maharashtra, Country – India. 4 Survey No. 506 (Part) of Village – Panchpakhadi area 3 Survey No. 506 (Part) of Village – Panchpakhadi area 4 Survey No. 506 (Part) of Village – Panchpakhadi area 5 No. 6 Survey No. 506 (Part) of Village – Panchpakhadi area 6 Survey No. 506 (Part) of Village – Panchpakhadi area 6 Survey No. 506 (Part) of Village – Panchpakhadi area 7 Survey No. 506 (Part) of Village – Panchpakhadi area of Vi		L To	otal	16% work completed	k			
a) Plot No. / Survey No. b) Door No. c) C.T.S. No. / Village d) Ward / Tatuka e) Mandal / District f) Date of issue and validity of layout of approved map / plan issuing authority f) Whether genuineness or authenticity of approved map / plan is verified i) Any other comments by our empanelled valuers on authentic of approved plan 7. Postal address of the property 8. City / Town Residential area Commercial area i) High / Middle / Poor ii) Urban / Semi Urban / Rural covi, enactments (e.g., Urban Land Ceiling Act) or notified under agency area/ scheduled area / cantonment area 12. Boundaries of the site 13 Dimensions of the site 19 Non / Whether comment area 10 Dimensions of the site 10 Door No. 2 Residential Flat No. 603, 6th Floor "Avesa", Gandhi Nagar, Pokhran Road No. 2 Existing Chawl Tank South Sale Panchpakhadi, Taluka & District – Thane – 400 601, State – Maharashtra, Country – India. 3 Survey No. 506 (Part) of Village – Panchpakhadi, Taluka & District – Thane – 400 601, State – Maharashtra, Country – India. 4 Survey No. 506 (Part) of Village – Panchpakhadi area 3 Survey No. 506 (Part) of Village – Panchpakhadi area 4 Survey No. 506 (Part) of Village – Panchpakhadi area 5 No. 6 Survey No. 506 (Part) of Village – Panchpakhadi area 6 Survey No. 506 (Part) of Village – Panchpakhadi area 6 Survey No. 506 (Part) of Village – Panchpakhadi area 7 Survey No. 506 (Part) of Village – Panchpakhadi area of Vi					1	T		
b) Door No. c) C.T.S. No. / Village d) Ward / Taluka e) Mandal / District f) Date of issue and validity of layout of approved map / plan issuing authority h) Whether genuineness or authenticity of approved map/ plan issuing authority of approved map/ plan issuing authority of approved map/ plan issuing authentic of approved map/ plan issuing authentic of approved map/ plan is verified i) Any other comments by our empanelled valuers on authentic of approved plan 7. Postal address of the property Postal address of the property Residential Flat No. 603 State - 4 / STGOVT / AP dated 18.06.2021 issued by SRA (As downloaded from RERA site). No No Residential Flat No. 603, 6th Floor "Avesa", Gandhi Nagar, Pokhran Road No. 2, Thane (West), Village - Panchpakhadi, Taluka & District - Thane - 400 601, State - Maharashtra, Country - India. Residential area State - Maharashtra, Country - India. Residential area Yes Commercial area No Classification of the area i) High / Middle / Poor ii) Urban / Semi Urban / Rural Coming under Corporation limit / Village / Panchayat / Municipality Whether covered under any State / Central Govt. enactments (e.g., Urban Land Ceiling Act) or notified under agency area/ scheduled area / cantonment area Contended under agency area/ scheduled area / cantonment area Residential Flat No. 603 Repractual Site As per Document North Residential Flat No. 603 No. 2 No Plates Talka No. 603 No. 2 No Plates Talka No. 603 No. 2 No Plates Talka No. 603	6.	_	<u> </u>		:			
c) C.T.S. No. / Village d) Ward / Taluka e) Mandal / District f) Date of issue and validity of layout of approved map / plan issuing authority f) Date of issue and validity of layout of approved map / plan issuing authority g) Approved map / plan issuing authority h) Whether genuineness or authenticity of approved plan is verified i) Any other comments by our empanelled valuers on authentic of approved plan 7. Postal address of the property 7. Postal address of the property 8. City / Town Residential area Commercial area Industrial ar				No.	:	, ,	/illage – Panchpakhadi	
d) Ward / Taluka : Taluka — Thane e) Mandal / District : District — Thane R f) Date of issue and validity of layout of approved map / plan issuing authority f n) Whether genuineness or authenticity of approved map / plan is verified i) Any other comments by our empanelled valuers on authentic of approved plan 7. Postal address of the property : Residential Flat No. 603, 6th Floor "Avesa", Gandhi Nagar, Pokhran Road No. 2, Thane (West), Village — Panchpakhadi, Taluka & District — Thane — 400 601, State — Maharashtra, Country — India. 8. City / Town : Thane Residential area : Yes Commercial area : No 9. Classification of the area : No 1) High / Middle / Poor : Middle Class West Comment area 10. Coming under Corporation limit / Ivillage — Panchpakhadi Thane Municipal Corporation. 11. Whether covered under any State / Central Govt. enactments (e.g., Urban Land Ceiling Act) or notified under agency area/ scheduled area / cantonment area 12. Boundaries of the property As per actual Site As per Document 13. Dimensions of the site D. P.Road 14. West Dimensions of the site D. P.Road 15. Dimensions of the site D. P.Road 16. Dimensions of the site D. P.Road 17. Road D. P.Road D. P.Road 18. City / Town District — Thane Runicipal consideration is a flat in an apartment building.		,			:			
e) Mandal / District f) Date of issue and validity of layout of approved map / plan g) Approved map / plan issuing authority / District - Thane g) Approved map / plan issuing authority / District - Thane plan is plan issuing authority / District - Thane plan is plan				ge	:			
f) Date of issue and validity of layout of approved map / plan issuing authority in the property of approved map / plan issuing authority in the property of approved map / plan is verified in the property of approved map / plan is verified in the property of approved map / plan is verified in the property of approved map / plan is verified in the property of approved map / plan is verified in the property of approved map / plan is verified in the property of approved map / plan is verified in the property of approved map / plan is verified in the property of approved map / plan is verified in the property of approved map / plan is verified in the property of approved map / plan is verified by SRA (As downloaded from RERA site). 7. Postal address of the property of approved map / plan is verified in the property of approved map / plan is verified by SRA (As downloaded from RERA site). 8. City / Town or approved map / plan is verified by SRA (As downloaded from RERA site). 8. City / Town or approved map / plan is verified by SRA (As downloaded from RERA site). 8. City / Town or approved map / plan is verified by SRA (As downloaded from RERA site). 9. Postal address of the property or approved map / plan is verified by SRA (As downloaded from RERA site). 9. City / Town or approved map / plan is verified by SRA (As downloaded from RERA site). 9. City / Town or approved map / plan is verified by SRA (As downloaded from RERA site). 9. City / Town or approved map / plan is verified by SRA (As downloaded from RERA site). 9. City / Town or approved map / plan is verified by SRA (As downloaded from RERA site). 10. No or approved map / plan is verified by SRA (As downloaded from RERA site). 11. Whether open day / plan is verified or approved map / plan is verified by SRA (As downloaded from RERA site). 12. No or approved map / plan is verified by SRA (As downloaded from RERA site). 13. Whether open day / plan is verified by SRA (As downloaded from RERA site). 14. No or approved map / plan is verified by SRA					_			
approved map / plan g) Approved map / plan issuing authority / by SRA (As downloaded from RERA site). h) Whether genuineness or authenticity of approved map / plan is verified i) Any other comments by our empanelled valuers on authentic of approved plan 7. Postal address of the property : Residential Flat No. 603, 6th Floor "Avesa", Gandhi Nagar, Pokhran Road No. 2, Thane (West), Village – Panchpakhadi, Taluka & District – Thane – 400 601, State – Maharashtra, Country – India. 8. City / Town : Thane Residential area : Yes Commercial area : No Industrial area : No 9. Classification of the area : No ii) Urban / Semi Urban / Rural : Urban 10. Coming under Corporation limit / Village : Urban 11. Whether covered under any State / Central Govt. enactments (e.g., Urban Land Ceiling Act) or notified under agency area/ scheduled area / cantonment area 12. Boundaries of the property : As per actual Site As per Document North : Pokhran Road No. 2 Existing Chawl South : Rehab Building Open Land of TMC Water Tank East : Pokhran Road No. 2 Boundary Line of Building No. 2 West : Oberoi Hotel D. P. Road N. A. as property under consideration is a flat in an apartment building.								
g) Approved map / plan issuing authority / by SRA (As downloaded from RERA site). h) Whether genuineness or authenticity of approved map/ plan is verified i) Any other comments by our empanelled valuers on authentic of approved plan 7. Postal address of the property : Residential Flat No. 603, 6th Floor "Avesa", Gandhi Nagar, Pokhran Road No. 2, Thane (West), Village – Panchpakhadi, Taluka & District – Thane – 400 601, State – Maharashtra, Country – India. 8. City / Town : Thane Residential area : Yes Commercial area : No Industrial area : No 9. Classification of the area : No 9. Classification of the area : Urban / Semi Urban / Rural : Urban Urban / Semi Urban / Rural : Urban Urban / Semi Urban /		f)	(:	/		
h) Whether genuineness or authenticity of approved map/ plan is verified i) Any other comments by our empanelled valuers on authentic of approved plan 7. Postal address of the property : Residential Flat No. 603, 6th Floor "Avesa", Gandhi Nagar, Pokhran Road No. 2, Thane (West), Village – Panchpakhadi, Taluka & District – Thane – 400 601, State – Maharashtra, Country – India. 8. City / Town : Thane Residential area : Yes Commercial area : No Industrial area : No Industrial area : No Industrial area : No Classification of the area : Whidle Class ii) Urban / Semi Urban / Rural : Urban / Semi Urban / Rural : Urban Govt. enactments (e.g., Urban Land Ceiling Act) or notified under agency area/ scheduled area / cantonment area 12. Boundaries of the property : Pokhran Road No. 2 Existing Chawl South : Pokhran Road No. 2 Existing Chawl South : Pokhran Road No. 2 Existing Chawl South : Pokhran Road No. 2 Existing Chawl No. 2 West : Oberoi Hotel D. P. Road No. 2 D. P. Ro					/	\		
of approved map/ plan is verified i) Any other comments by our empanelled valuers on authentic of approved plan 7. Postal address of the property : Residential Flat No. 603, 6th Floor "Avesa", Gandhi Nagar, Pokhran Road No. 2, Thane (West), Village – Panchpakhadi, Taluka & District – Thane – 400 601, State – Maharashtra, Country – India. 8. City / Town : Thane Residential area : Yés					1	by SRA (As downloaded fi	rom RERA site).	
i) Any other comments by our empanelled valuers on authentic of approved plan 7. Postal address of the property : Residential Flat No. 603, 6th Floor "Avesa", Gandhi Nagar, Pokhran Road No. 2, Thane (West), Village – Panchpakhadi, Taluka & District – Thane – 400 601, State – Maharashtra, Country – India. 8. City / Town : Thane Residential area : Yes Commercial area : No Industrial area : Industrial area : No Industrial area : Industria		h)			:	\		
empanelled valuers on authentic of approved plan 7. Postal address of the property : Residential Flat No. 603, 6th Floor "Avesa", Gandhi Nagar, Pokhran Road No. 2, Thane (West), Village – Panchpakhadi, Taluka & District – Thane – 400 601, State – Maharashtra, Country – India. 8. City / Town : Thane Residential area : Yes Commercial area : No Industrial area : No 9. Classification of the area : Wildle Class : Urban Willage – Panchpakhadi Thane Willage – Panchpakhadi Thane Willage – Panchpakhadi Thane Willage – Panchpakhadi Thane Municipality Thane Municipality Thane Municipality Thane Municipal Corporation. 10. Coming under Corporation limit / Village Yes Village – Panchpakhadi Thane Municipal Corporation. No 11. Whether covered under any State / Central Govt. enactments (e.g., Urban Land Ceiling Act) or notified under agency area/ scheduled area / cantonment area South Pokhran Road No. 2 Existing Chawl South Pokhran Road No. 2 Existing Chawl South Pokhran Road No. 2 Boundary Line of Building No. 2 West Dimensions of the site No. A. as property under consideration is a flat in an apartment building.								
approved plan 7. Postal address of the property 2. Residential Flat No. 603, 6th Floor "Avesa", Gandhi Nagar, Pokhran Road No. 2, Thane (West), Village – Panchpakhadi, Taluka & District – Thane – 400 601, State – Maharashtra, Country – India. 8. City / Town 8. City / Town 9. Residential area 10. Industrial area 11. Whether covered under any State / Central Govt. enactments (e.g., Urban Land Ceiling Act) or notified under agency area/scheduled area / Cantonment area 12. Boundaries of the property North South Panchpakhadi Thane Municipal Corporation. No As per actual Site As per Document Pokhran Road No. 2 Existing Chawl South Pokhran Road No. 2 Existing Chawl Pokhran Road No. 2 Boundary Line of Building No. 2 West Dimensions of the site N. A. as property under consideration is a flat in an apartment building.		i)	1			No		
7. Postal address of the property 2. Residential Flat No. 603, 6th Floor "Avesa", Gandhi Nagar, Pokhran Road No. 2, Thane (West), Village – Panchpakhadi, Taluka & District – Thane – 400 601, State – Maharashtra, Country – India. 8. City / Town 2. Thane Residential area 3. Yes Commercial area 4. No Industrial area 5. No Industrial area 6. No 9. Classification of the area 6. i) High / Middle / Poor 6. ii) Urban / Semi Urban / Rural 7. No 10. Coming under Corporation limit / Village Panchayat / Municipality 11. Whether covered under any State / Central Govt. enactments (e.g., Urban Land Ceiling Act) or notified under agency area/scheduled area / cantonment area 12. Boundaries of the property 13. North 14. South 15. Rehab Building 16. Pokhran Road No. 2 Existing Chawl 17. South 18. City / Town 19. Village – Panchpakhadi 19. Thane Municipal Corporation. 19. No 20. Coming under Corporation limit / Village Panchayat / Municipal Corporation. 21. No 22. Boundaries of the property 23. Rehab Building 24. South 25. Pokhran Road No. 2 Existing Chawl 26. Rehab Building 27. Pokhran Road No. 2 Existing Chawl 28. Pokhran Road No. 2 Existing Chawl 29. Pokhran Road No. 2 Existing Chawl 29. Commercial area 29. No 20. Pokhran Road No. 2 Existing Chawl 20. Pokhran Road No. 2 Existing C				uers on authentic of				
Nagar, Pokhran Road No. 2, Thane (West), Village – Panchpakhadi, Taluka & District – Thane – 400 601, State – Maharashtra, Country – India. 8. City / Town 1. Thane Residential area 2. Yes Commercial area 3. No Industrial area 4. No 9. Classification of the area 10. High / Middle / Poor 11. Whether covered under any State / Central Govt. enactments (e.g., Urban Land Ceiling Act) or notified under agency area/scheduled area / cantonment area 12. Boundaries of the property North South East Pokhran Road No. 2, Thane (West), Village – Panchpakhadi, Taluka & District – Thane – 400 601, State – Maharashtra, Country – India. No No No No No No No No As per actual Site As per Document Pokhran Road No. 2 Existing Chawl South Pokhran Road No. 2 Existing Chawl South Pokhran Road No. 2 Boundary Line of Building No. 2 West No A. as property under consideration is a flat in an apartment building.								
Panchpakhadi, Taluka & District - Thane - 400 601, State - Maharashtra, Country - India.	7.	Pos	Postal address of the property		:			
State - Maharashtra, Country - India. 8. City / Town Residential area Power indication of the area Power ii) High / Middle / Poor Power ii) Urban / Semi Urban / Rural Power ii) Urban / Semi Urban / Rural Power iii) Urban / Simi Urban / Power iii) Urban Power iii) Urban / Village - Panchpakhadi Thane Municipal Corporation. No No As per actual Site As per Document Power iii) As per Document Power iii) As per Document Power iii)								
8. City / Town Residential area Pessidential area Residential area Residen						/ -		
Residential area Commercial area Industrial area Classification of the area i) High / Middle / Poor ii) Urban / Semi Urban / Rural Coming under Corporation limit / Village Panchayat / Municipality Whether covered under any State / Central Govt. enactments (e.g., Urban Land Ceiling Act) or notified under agency area/scheduled area / cantonment area 12. Boundaries of the property North South South Pokhran Road No. 2 East Pokhran Road No. 2 East Pokhran Road No. 2 Boundary Line of Building No. 2 West Dimensions of the site N. A. as property under consideration is a flat in an apartment building.							ntry – India.	
Commercial area : No	8.	•			:			
9. Classification of the area i) High / Middle / Poor ii) Urban / Semi Urban / Rural 10. Coming under Corporation limit / Village Panchayat / Municipality 11. Whether covered under any State / Central Govt. enactments (e.g., Urban Land Ceiling Act) or notified under agency area/ scheduled area / cantonment area 12. Boundaries of the property North North South South East Pokhran Road No. 2 Existing Chawl East Pokhran Road No. 2 Boundary Line of Building No. 2 West N. A. as property under consideration is a flat in an apartment building.					:			
9. Classification of the area i) High / Middle / Poor ii) Urban / Semi Urban / Rural 10. Coming under Corporation limit / Village Panchayat / Municipality 11. Whether covered under any State / Central Govt. enactments (e.g., Urban Land Ceiling Act) or notified under agency area/scheduled area / cantonment area 12. Boundaries of the property North South East East Description: No As per actual Site As per Document As per Document Pokhran Road No. 2 Existing Chawl Rehab Building Open Land of TMC Water Tank East Pokhran Road No. 2 Boundary Line of Building No. 2 West No A. as property under consideration is a flat in an apartment building.					/			
ii) High / Middle / Poor ii) Urban / Semi Urban / Rural 10. Coming under Corporation limit / Village Panchayat / Municipality 11. Whether covered under any State / Central Govt. enactments (e.g., Urban Land Ceiling Act) or notified under agency area/scheduled area / cantonment area 12. Boundaries of the property North Pokhran Road No. 2 Existing Chawl South South East Pokhran Road No. 2 Boundary Line of Building No. 2 West Dimensions of the site N. A. as property under consideration is a flat in an apartment building.					:	No		
ii) Urban / Semi Urban / Rural 10. Coming under Corporation limit / Village Panchayat / Municipality 11. Whether covered under any State / Central Govt. enactments (e.g., Urban Land Ceiling Act) or notified under agency area/scheduled area / cantonment area 12. Boundaries of the property North South South East East Dimensions of the site ii) Urban Village – Panchpakhadi Thane Municipal Corporation. No As per actual Site As per Document Pokhran Road No. 2 Existing Chawl Copen Land of TMC Water Tank East Dimensions of the site N. A. as property under consideration is a flat in an apartment building.	9.				:			
10. Coming under Corporation limit / Village Panchayat / Municipality 11. Whether covered under any State / Central Govt. enactments (e.g., Urban Land Ceiling Act) or notified under agency area/scheduled area / cantonment area 12. Boundaries of the property North North Pokhran Road No. 2 Rehab Building Panchayat / Municipality No No No As per actual Site As per Document Pokhran Road No. 2 Existing Chawl Rehab Building Open Land of TMC Water Tank East Pokhran Road No. 2 Boundary Line of Building No. 2 West Oberoi Hotel D. P.Road N. A. as property under consideration is a flat in an apartment building.		,			:			
Panchayat / Municipality Thane Municipal Corporation. Whether covered under any State / Central Govt. enactments (e.g., Urban Land Ceiling Act) or notified under agency area/scheduled area / cantonment area 12. Boundaries of the property North South East East Dimensions of the site Panchayat / Municipality Thane Municipal Corporation. No No As per actual Site As per Document Pokhran Road No. 2 Existing Chawl Open Land of TMC Water Tank Pokhran Road No. 2 Boundary Line of Building No. 2 No No No No No No No No Pokhran Road No. 2 No No No No No No No No No N	4.0	,			:			
11. Whether covered under any State / Central Govt. enactments (e.g., Urban Land Ceiling Act) or notified under agency area/scheduled area / cantonment area 12. Boundaries of the property North South South East East Dimensions of the site No As per actual Site As per Document Pokhran Road No. 2 Existing Chawl Rehab Building Open Land of TMC Water Tank Pokhran Road No. 2 Boundary Line of Building No. 2 No Deroi Hotel D. P.Road N. A. as property under consideration is a flat in an apartment building.	10.) \			
Govt. enactments (e.g., Urban Land Ceiling Act) or notified under agency area/scheduled area / cantonment area 12. Boundaries of the property North South East Pokhran Road No. 2 West Pokhran Road No. 2 Dimensions of the site North Copen Land of TMC Water Tank Pokhran Road No. 2 Boundary Line of Building No. 2 West Noberoi Hotel Nobero	11						1011.	
Act) or notified under agency area/scheduled area / cantonment area 12. Boundaries of the property North South East Pokhran Road No. 2 Pokhran Road No. 2 Pokhran Road No. 2 Boundary Line of Building No. 2 West Oberoi Hotel D. P.Road N. A. as property under consideration is a flat in an apartment building.	11.			,		INO		
scheduled area / cantonment area 12. Boundaries of the property As per actual Site As per Document North : Pokhran Road No. 2 Existing Chawl : Rehab Building Open Land of TMC Water Tank East : Pokhran Road No. 2 Boundary Line of Building No. 2 West : Oberoi Hotel D. P.Road N. A. as property under consideration is a flat in an apartment building.								
North : Pokhran Road No. 2 Existing Chawl South : Rehab Building Open Land of TMC Water Tank East : Pokhran Road No. 2 Boundary Line of Building No. 2 West : Oberoi Hotel D. P.Road N. A. as property under consideration is a flat in an apartment building.								
South Rehab Building Open Land of TMC Water Tank East Pokhran Road No. 2 Boundary Line of Building No. 2 West Oberoi Hotel D. P.Road N. A. as property under consideration is a flat in an apartment building.	12.	Воц	undaries of the pro	perty		•	As per Document	
East : Pokhran Road No. 2 Boundary Line of Building No. 2 West : Oberoi Hotel D. P.Road 13 Dimensions of the site N. A. as property under consideration is a flat in an apartment building.		Noi	th		:	Pokhran Road No. 2	Existing Chawl	
West : Oberoi Hotel D. P.Road 13 Dimensions of the site No. 2 A partment building.		Sou	uth		:	Rehab Building		
Dimensions of the site N. A. as property under consideration is a flat in an apartment building.		Eas	st		:		No. 2	
apartment building.		We	st		:	Oberoi Hotel	D. P.Road	
	13	Din	nensions of the site)		N. A. as property under	consideration is a flat in an	
A B						apartment building.		
						Α	В	





			As per the Deed	Actual
	North	• •	-	-
	South		-	-
	East	:	-	-
	West	:	-	-
14.	Extent of the site	:	RERA Carpet Area in S	Sq. Ft. = 448.00
			(Area as per Agreemer	nt for Sale)
			Built Up Area in Sq. Ft. =	= 493.00
			(Area as per Index II)	
14.	Latitude, Longitude & Co-ordinates of flat	:	19°13'03.8"N 72°58'13.	7"E
15.	Extent of the site considered for Valuation	:	RERA Carpet Area in S	Sa. Ft. = 448.00
	(least of 13A& 13B)	/	(Area as per Agreemer	•
16	Whether occupied by the owner / tenant? If		Building is under constru	
	occupied by tenant since how long? Rent		\	
	received per month.			
II	APARTMENT BUILDING			
1.	Nature of the Apartment		Residential	
2.	Location	:		
	C.T.S. No.	:	Survey No. 506 (Part) of	f Village – Panchpakhadi
	Block No.	:	- /	<u> </u>
	Ward No.	:	- /	
	Village / Municipality / Corporation	:	Village – Panchpakhadi	
			Thane Municipal Corpor	ation.
	Door No., Street or Road (Pin Code)	:	Residential Flat No. 60	03, 6th Floor "Avesa", Gandhi
		/		No. 2, Thane (West), Village -
			. /	& District - Thane - 400 601,
			State – Maharashtra, Co	ountry – India.
3.	Description of the locality Residential	٠.,	Residential	
	Commercial / Mixed			
4.	Year of Construction Think Inno) \	Building is under constru	
5.	Number of Floors	:	•	commercial Floors + 1 Podium +
			1 Amenity Floor + 5 th to	
6.	Type of Structure	:	R.C.C. Framed Structure	
7.	Number of Dwelling units in the building	:	Proposed 4 Flats on 6th	
8.	Quality of Construction	:	Building is under constru	
9.	Appearance of the Building	:	Building is under constru	
10.	Maintenance of the Building	:	Building is under constru	uction
11.	Facilities Available	:		
	Lift	:	Proposed 3 Lifts	
	Protected Water Supply	:	Proposed Municipal Wat	
	Underground Sewerage	:	·	Municipal Sewerage System
	Car parking - Open / Covered	:	Proposed Along with one	e covered parking
	Is Compound wall existing?	:	Proposed	





	Is pavement laid around the building	:	Proposed
III	FLAT		,
1	The floor in which the flat is situated	:	6 th Floor
2	Door No. of the flat	:	Residential Flat No. 603
3	Specifications of the flat	:	
	Roof	:	R.C.C. Slab
	Flooring	:	Proposed Vitrified tiles flooring
	Doors	:	Proposed Teak wood door framed with flush doors
	Windows	:	Proposed Powder coated aluminum sliding windows
	Fittings	:	Proposed Concealed plumbing with C.P. fittings. Concealed wiring
	Finishing	:	Proposed Cement Plastering
4	House Tax	:/	
	Assessment No.	/	Details not available
	Tax paid in the name of:	<u> </u> :	Details not available
	Tax amount:	:	Details not available
5	Electricity Service connection No.:	\ <u>.</u>	Details not available
	Meter Card is in the name of:	:	Details not available
6	How is the maintenance of the flat?	:	Building is under construction
7	Sale Deed executed in the name of	:	Mrs. Pramila Supada Wadhe
8	What is the undivided area of land as per Sale Deed?	:	Details not available
9	What is the plinth area of the flat?	:	Built Up Area in Sq. Ft. = 493.00 (Area as per Index II)
10	What is the floor space index (app.)	:	As per local norms
11	What is the Carpet Area of the flat?		RERA Carpet Area in Sq. Ft. = 448.00
			(Area as per Agreement for Sale)
12	Is it Posh / I Class / Medium / Ordinary?	:	Medium
13	Is it being used for Residential or Commercial purpose?	$\cdot \cdot)$	Proposed for residential purpose
14	Is it Owner-occupied or let out?		Building is under construction
15	If rented, what is the monthly rent?	<i>)</i> .∀	₹ 20,000.00 Expected rental income per month after
			building completion
IV	MARKETABILITY	:	
1	How is the marketability?	:	Good
2	What are the factors favouring for an extra Potential Value?	:	Located in developed area
3	Any negative factors are observed which affect the market value in general?	:	No
٧	Rate	:	
1	After analyzing the comparable sale instances, what is the composite rate for a similar flat with same specifications in the adjoining locality? - (Along with details / reference of at - least two latest deals /	:	₹ 17,000.00 to ₹ 20,000.00 per Sq. Ft. on Capet Area





	transactions with respect to adjacent properties in the areas)		
2	Assuming it is a new construction, what is the adopted basic composite rate of the flat under valuation after comparing with the specifications and other factors with the flat under comparison (give details).	:	₹ 18,000.00 per Sq. Ft. on Capet Area
3	Break – up for the rate	:	
	I. Building + Services	• •	₹ 2,500.00 per Sq. Ft.
	II. Land + others	:	₹ 15,500.00 per Sq. Ft.
4	Guideline rate obtained from the Registrar's	:	₹ 1,30,305.00 per Sq. M.
	office (an evidence thereof to be enclosed)		i.e. ₹ 12,106.00 per Sq. Ft.
5	In case of variation of 20% or more in the	/	It is a foregone conclusion that market value is always
	valuation proposed by the Valuer and the		more than the RR price. As the RR Rates area Fixed by
	Guideline value provided in the State Govt.		respective State Government for computing Stamp Duty
	notification or Income Tax Gazette		/ Rgstn. Fees. Thus the differs from place to place and
	justification on variation has to be given		Location, Amenities per se as evident from the fact than
			even RR Rates Decided by Government Differs.
VI	COMPOSITE RATE ADOPTED AFTER DEPRECIATION		
а	Depreciated building rate	:	
	Replacement cost of flat with Services (v(3)i)	:	₹ 2,500.00 per Sq. Ft.
	Age of the building	:	Building is under construction
	Life of the building estimated	:	60 years on completion Subject to proper, preventive
			periodic maintenance & structural repairs.
	Depreciation percentage assuming the salvage value as 10%	:	N.A. as building is under construction
	Depreciated Ratio of the building	:	- /
b	Total composite rate arrived for Valuation)	
	Depreciated building rate VI (a)		₹ 2,500.00 per Sq. Ft.
	Rate for Land & other V (3) ii) V	₹15,500.00 per Sq. Ft.
	Total Composite Rate	:	₹ 18,000.00 per Sq. Ft.
	Remarks: We were not allowed to inspect the property Ms. Vineeta (Sales Manager – 99203 84577)		ternally. The details of construction status collected from

Details of Valuation:

Sr. No.	Description	Qty.	Rate per unit (₹)	Estimated Value (₹)
1	Present value of the flat (incl. car parking)	448.00 Sq. Ft.	18,000.00	80,64,000.00
2	Wardrobes			
3	Showcases			
4	Kitchen arrangements			
5	Superfine finish			
6	Interior Decorations			
7	Electricity deposits / electrical fittings, etc.			





_	_	_	
Page	8	Ωf	23

8	Extra collapsible gates / grill works etc.		
9	Potential value, if any		
10	Others		
	Total / Realizable value of the property		80,64,000.00
	Incurable value of the preparty (449 00 V 2 500 00)		11,20,000.00
	Insurable value of the property (448.00 X 2,500.00)		11,20,000.00

Justification for price / rate

The Market Value of the property is based on facts of markets discovered by us during our enquiries, however the government rate value in this case is less than the market value arrived by us. We are of the opinion that the value arrive by us will prove to be correct if an Auction of the subject property is carried out. As far as Market Value in Index II is concerned, it is not possible to comment on same, may be government rates are fixed by sampling during same point of time in part and whereas, Market values change every month. In most of the cases the actual deal amount or Transaction value is not reflected in Index II because of various Market practices. As Valuer, we always try to give a value which is correct reflection of actual transaction value irrespective of any factors in market.

Method of Valuation / Approach

The sales comparison approach uses the market data of sale prices to estimate the value of a real estate property. Property valuation in this method is done by comparing a property to other similar properties that have been recently sold. Comparable properties, also known as comparables, or comps, must share certain features with the property in question. Some of these include physical features such as square footage, number of rooms, condition, and age of the building; however, the most important factor is no doubt the location of the property. Adjustments are usually needed to account for differences as no two properties are exactly the same. To make proper adjustments when comparing properties, real estate appraisers must know the differences between the comparable properties and how to value these differences. The sales comparison approach is commonly used for Residential Flat, where there are typically many comparables available to analyze. As the property is a residential flat, we have adopted Sale Comparison Approach Method for the purpose of valuation. The Price for similar type of property in the nearby vicinity is in the range of ₹ 17,000.00 to ₹ 20,000.00 per Sq. Ft. on Carpet Area. Considering the rate with attached report, current market conditions, demand and supply position, Flat size, location, upswing in real estate prices, sustained demand for Residential Flat, all round development of commercial and residential application in the locality etc. We estimate ₹ 18,000.00 per Sq. Ft. on Capet Area for valuation.


Impending threat of acquisition by government for road widening / publics service purposes, sub merging & applicability of CRZ provisions (Distance from sea-cost / tidal level must be incorporated) and their effect on	-
i) Saleability	Good
ii) Likely rental values in future in	₹ 20,000.00 Expected rental income per month after
	building completion.
iii) Any likely income it may generate	Rental Income





Actual site photographs



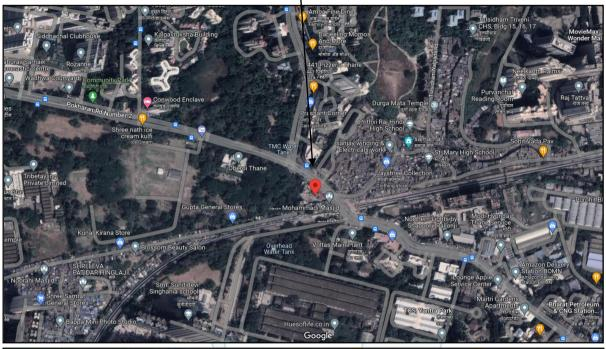


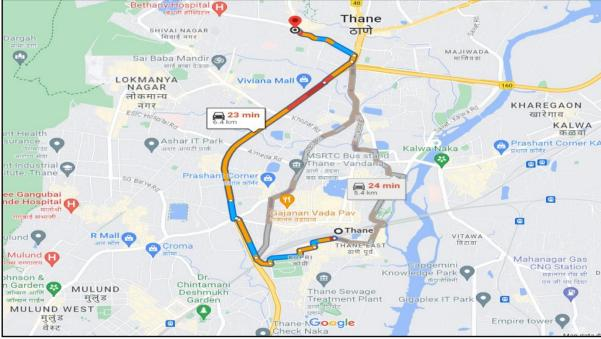




Route Map of the property

Site u/r





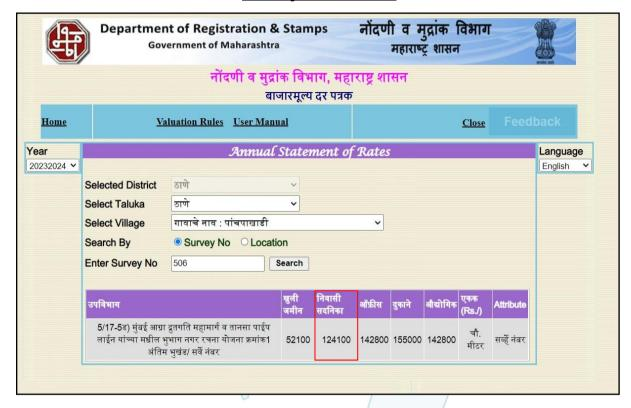
Latitude Longitude: 19°13'03.8"N 72°58'13.7"E

Note: The Blue line shows the route to site from nearest railway station (Thane -6.4 Km.)





Ready Reckoner



Stamp Duty Ready Reckoner Market Value Rate for Flat (A)	1,24,100.00			
Increase by 5% on Flat Located on 6th Floor	6,205.00			
Stamp Duty Ready Reckoner Market Value Rate (After Increase)	1,30,305.00	Sq. Mt.	12,106.00	Sq. Ft.

Multi-Storied building with Lift

For residential premises / commercial unit / office on above floor in multistoried building, the rate mentioned in the ready reckoner will be increased as under:

	Location of Flat / Commercial Unit in	Rate
	the building Think	Innovate.Create
a)	On Ground to 4 Floors	No increase for all floors from ground to 4 floors
b)	5 Floors to 10 Floors	Increase by 5% on units located between 5 to 10 floors
c)	11 Floors to 20 Floors	Increase by 10% on units located between 11 to 20 floors
d)	21 Floors to 30 Floors	Increase by 15% on units located between 21 to 30 floors
e)	31 Floors and above	Increase by 20% on units located on 31 and above floors

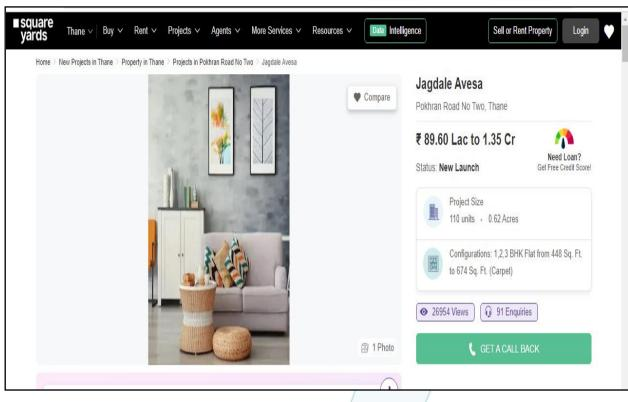


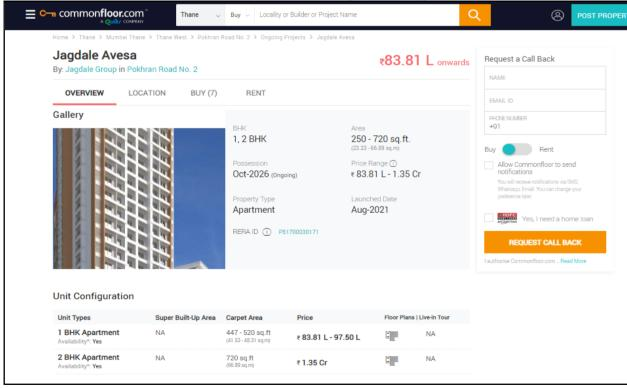
Sale Instance

1071335	सूची क्र.2	दुय्यम निबंधक : सह दु.नि.ठाणे 5
21-04-2023	×	दस्त कमांक : 1071/2023
Note:-Generated Through eSearch		नोदंणी :
Module,For original report please conta concern SRO office.	ict	Regn:63m
	गावाचे नाव: पांचपाखाः	 डी
(1)विलेखाचा प्रकार	करारनामा	
(2)मोबदला	14300000	
(3) बाजारभाव(भाडेपटटयाच्या बाबतितपटटाकार आकारणी देतो की पटटेदार ते नमुद करावे)	13687857.7	
(4) भू-मापन,पोटहिस्सा व घरक्रमांक(असल्यास)		वर्णन :, इतर माहिती: सदनिका क्रमांक 2803,2: वेसा बिल्डींग,पांचपाखाडी,ठाणे.मौजे पांचपाखार्ड vey Number : - ;))
(5) क्षेत्रफळ	94.02 चौ.मीटर	
(6)आकारणी किंवा जुडी देण्यात असेल तेव्हा.		
(७) दस्तऐवज करुन देणा-या/तिहून ठेवणा- या पक्षकाराचे नाव किंवा दिवाणी न्यायातयाचा हुकुमनामा किंवा आदेश असल्यास,प्रतिवादिचे नाव व पत्ता.	कु.मु.म्हणुन आकाश दिवे वय:-28 पत्ता:-प	ो. तर्फे अधिकृत सही करणार राहुल जगदाळे तर्फे लॉट नं: -, माळा नं: -, इमारतीचे नाव: तमन्ना सोसायटी , हाराष्ट्र, ठाणे. पिन कोड:-400606 पॅन नं:-AACCJ0653K
(8)दस्तऐवज करुन घेणा-या पक्षकाराचे व किंवा दिवाणी न्यायालयाचा हुकुमनामा किंवा आदेश असल्यास,प्रतिवादिचे नाव व पत्ता	धाम सोसायटी , ब्लॉक नं: -, रोड नं: कळवा, ATOPP9508K 2): नाव:-गायत्री सुशांत पवार वय:-36; प	त्ताः-प्लॉट नं: -, माळा नं: -, इमारतीचे नाव: जी2/602,गोविंद ठाणे., महाराष्ट्र, ठाणे. िपन कोड:-400605 पॅन नं:- ग्ताः-प्लॉट नं: -, माळा नं: -, इमारतीचे नाव: जी2/602,गोविंव ठाणे., महाराष्ट्र, ठाणे. िपन कोड:-400605 पॅन नं:-
(9) दस्तऐवज करुन दिल्याचा दिनांक	24/01/2023	
(10)दस्त नोंदणी केल्याचा दिनांक	24/01/2023	



Price Indicators







As a result of my appraisal and analysis, it is my considered opinion that of the above property in the prevailing condition with aforesaid specifications ₹ 80,64,000.00 (Rupees Eighty Lakh Sixty Four Thousand Only). As per Site Inspection 16% Construction Work is Completed.

Place: Thane Date: 26.04.2023

For VASTUKALA CONSULTANTS (I) PVT. LTD

Director Auth. Sign.

Sharadkumar B. Chalikwar

Govt. Reg. Valuer

Chartered Engineer (India)

Reg. No. (N) CCIT/1-14/52/2008-09

SBI Empanelment No.: SME/TCC/2021-22/85/13

The undersigned h	has inspected the property detailed in the Valuation Report dated
····o aa.o.o.goa	
on	We are satisfied that the fair and reasonable market value of the property is
₹	(Rupees
	only).

Date

Think.Innovate.Creat@ignature

(Name & Designation of the Inspecting Official/s)

Countersigned (BRANCH MANAGER)

	Enclosures		
Ī	Declaration-cum-undertaking from the valuer (Annexure – I)	Attached	
Ī	Model code of conduct for valuer (Annexure – II)	Attached	





(Annexure – I)

DECLARATION-CUM-UNDERTAKING

- I, Sharadkumar B. Chalikwar son of Shri. Baburao Chalikwar do hereby solemnly affirm and state that:
- a. I am a citizen of India.
- b. I will not undertake valuation of any assets in which I have a direct or indirect interest or become so interested at any time during a period of three years prior to my appointment as valuer or three years after the valuation of assets was conducted by me.
- c. The information furnished in my valuation report dated 26.04.2023 is true and correct to the best of my knowledge and belief and I have made an impartial and true valuation of the property.
- d. I/ my authorized representative have personally inspected the property on 19.04.2023. The work is not sub - contracted to any other valuer and carried out by myself.
- e. Valuation report is submitted in the format as prescribed by the bank.
- f. I have not been depanelled / delisted by any other bank and in case any such depanelment by other banks during my empanelment with you, I will inform you within 3 days of such depanelment.
- g. I have not been removed / dismissed from service / employment earlier.
- h. I have not been convicted of any offence and sentenced to a term of imprisonment
- i. I have not been found guilty of misconduct in my professional capacity.
- j. I have not been declared to be unsound mind
- k. I am not an undischarged bankrupt, or has not applied to be adjudicated as a bankrupt;
- I. I am not an undischarged insolvent.
- m. I have not been levied a penalty under section 271J of Income-tax Act, 1961 (43 of 1961) and time limit for filing appeal before Commissioner of Income-tax (Appeals) or Income-tax Appellate Tribunal, as the case may be has expired, or such penalty has been confirmed by Income-tax Appellate Tribunal, and five years have not elapsed after levy of such penalty





- n. I have not been convicted of an offence connected with any proceeding under the Income Tax Act 1961, Wealth Tax Act 1957 or Gift Tax Act 1958 and
- My PAN Card number as applicable is AEAPC0117Q.
- p. I undertake to keep you informed of any events or happenings which would make me ineligible for empanelment as a valuer
- q. I have not concealed or suppressed any material information, facts and records and I have made a complete and full disclosure
- r. I have read the Handbook on Policy, Standards and procedure for Real Estate Valuation, 2011 of the IBA and this report is in conformity to the "Standards" enshrined for valuation in the Part B of the above handbook to the best of my ability.
- s. I have read the International Valuation Standards (IVS) and the report submitted to the Bank for the respective asset class is in conformity to the "Standards" as enshrined for valuation in the IVS in "General Standards" and "Asset Standards" as applicable. The valuation report is submitted in the prescribed format of the bank.
- t. I abide by the Model Code of Conduct for empanelment of valuer in the Bank. (Annexure V A signed copy of same to be taken and kept along with this declaration)
- u. I am valuer registered with Insolvency & Bankruptcy Board of India (IBBI)
- v. My CIBIL Score and credit worthiness is as per Bank's guidelines.
- w. I am Chairman & Managing Director of the company, who is competent to sign this valuation report.
- x. I will undertake the valuation work on receipt of Letter of Engagement generated from the system (i.e. LLMS / LOS) only.
- y. Further, I hereby provide the following information.



Sr. No.	Particulars	Valuer comment
1.	background information of the asset being valued;	The property under consideration purchased by Mrs. Pramila Supada Wadhe from M/s. Jagdale Infrastructure Pvt. Ltd. vide Agreement for Sale dated 21.04.2023.
2.	purpose of valuation and appointing authority	As per the request from State Bank of India, Naupada Branch Thane, to assess value of the property for Bank Loan purpose
3.	identity of the valuer and any other experts involved in the valuation;	Sharadkumar B. Chalikwar – Regd. Valuer Suraj Zore – Valuation Engineer Vaishali Sarmalkar – Technical Manager Pratibha Shilvanta – Technical Officer
4.	disclosure of valuer interest or conflict, if any;	We have no interest, either direct or indirect, in the property valued. Further to state that we do not have relation or any connection with property owner / applicant directly or indirectly. Further to state that we are an independent Valuer and in no way related to property owner / applicant
5.	date of appointment, valuation date and date of report;	Date of Appointment – 19.04.2023 Valuation Date - 26.04.2023 Date of Report - 26.04.2023
6.	inspections and/or investigations undertaken;	Physical Inspection done on 19.04.2023
7.	nature and sources of the information used or relied upon;	 Market Survey at the time of site visit Ready Reckoner rates / Circle rates Online search for Registered Transactions Online Price Indicators on real estate portals Enquiries with Real estate consultants Existing data of Valuation assignments carried out by us
8.	procedures adopted in carrying out the valuation and valuation standards followed;	Sales Comparison Method
9.	restrictions on use of the report, if any; Think.Inno	This valuation is for the use of the party to whom it is addressed and for no other purpose. No responsibility is accepted to any third party who may use or rely on the whole or any part of this valuation. The valuer has no pecuniary interest that would conflict with the proper valuation of the property.
10.	major factors that were taken into account during the valuation;	
11.	Caveats, limitations and disclaimers to the extent they explain or elucidate the limitations faced by valuer, which shall not be for the purpose of limiting his responsibility for the valuation report.	Attached





Assumptions, Disclaimers, Limitations & Qualifications

Value Subject to Change

The subject appraisal exercise is based on prevailing market dynamics as on 26th April 2023 and does not take into account any unforeseeable developments which could impact the same in the future.

Our Investigations

We are not engaged to carry out all possible investigations in relation to the subject property. Where in our report we identify certain limitations to our investigations, this is to enable the reliant party to instruct further investigations where considered appropriate or where we recommend as necessary prior to reliance. Vastukala Consultants India Pvt. Ltd. (VCIPL) is not liable for any loss occasioned by a decision not to conduct further investigations

Assumptions

Assumptions are a necessary part of undertaking valuations. VCIPL adopts assumptions for the purpose of providing valuation advise because some matters are not capable of accurate calculations or fall outside the scope of our expertise, or out instructions. The reliant party accepts that the valuation contains certain specific assumptions and acknowledge and accept the risk of that if any of the assumptions adopted in the valuation are incorrect, then this may have an effect on the valuation.

Information Supplied by Others

The appraisal is based on the information provided by the client. The same has been assumed to be correct and has been used for appraisal exercise. Where it is stated in the report that another party has supplied information to VCIPL, this information is believed to be reliable but VCIPL can accept no responsibility if this should prove not to be so.

Future Matters

To the extent that the valuation includes any statement as to a future matter, that statement is provided as an estimate and/or opinion based on the information known to VCIPL at the date of this document. VCIPL does not warrant that such statements are accurate or correct.

Map and Plans

Any sketch, plan or map in this report is included to assist the reader while visualising the property and assume no responsibility in connection with such matters.

Site Details

Based on inputs received from Client and site visit conducted, we understand that the subject property is Residential Flat, admeasuring **RERA Carpet Area in Sq. Ft. = 448.00** in the name **Mrs. Pramila Supada Wadhe** Further, VCIPL has assumed that the subject property is free from any encroachment and is available as on the date of the appraisal.





Property Title

Based on our discussion with the Client, we understand that the subject property is owned by Mrs. Pramila Supada Wadhe For the purpose of this appraisal exercise, we have assumed that the subject property has a clear title and is free from any encumbrances, disputes and claims. VCIPL has made no further enquiries with the relevant local authorities in this regard and does not certify the property as having a clear and marketable title. Further, no legal advice regarding the title and ownership of the subject property has been obtained for the purpose of this appraisal exercise. It has been assumed that the title deeds are clear and marketable.

Environmental Conditions

We have assumed that the subject property is not contaminated and is not adversely affected by any existing or proposed environmental law and any processes which are carried out on the property are regulated by environmental legislation and are properly licensed by the appropriate authorities.

Area

Based on the information provided by the Client, we understand that the Residential Flat, admeasuring RERA Carpet Area in Sq. Ft. = 448.00.

Condition & Repair

In the absence of any information to the contrary, we have assumed that there are no abnormal ground conditions, nor archaeological remains present which might adversely affect the current or future occupation, development or value of the property. The property is free from rat, infestation, structural or latent defect. No currently known deleterious or hazardous materials or suspect techniques will be used in the construction of or subsequent alteration or additions to the property and comments made in the property details do not purport to express an opinion about, or advise upon, the condition of uninspected parts and should not be taken as making an implied representation or statement about such parts

Valuation Methodology

For the purpose of this valuation exercise, the valuation methodology used is Direct Comparison Approach Method and proposed Current use / Existing use premise is considered for this assignment.

The Direct Comparison Approach involves a comparison of the property being valued to similar properties that have actually been sold in arms - length transactions or are offered for sale. This approach demonstrates what buyers have historically been willing to pay (and sellers willing to accept) for similar properties in an open and competitive market and is particularly useful in estimating the value of the flat and properties that are typically traded on a unit basis.

In case of inadequate recent transaction activity in the subject micro-market, the appraiser would collate details of older transactions. Subsequently, the appraiser would analyse rental / capital value trends in the





subject micro-market in order to calculate the percentage increase / decrease in values since the date of the identified transactions. This percentage would then be adopted to project the current value of the same.

Where reliance has been placed upon external sources of information in applying the valuation methodologies, unless otherwise specifically instructed by Client and/or stated in the valuation, VCIPL has not independently verified that information and VCIPL does not advise nor accept it as reliable. The person or entity to whom the report is addressed acknowledges and accepts the risk that if any of the unverified information in the valuation is incorrect, then this may have an effect on the valuation.

Not a Structural Survey

We state that this is a valuation report and not a structural survey

Other

All measurements, areas and ages quoted in our report are approximate

Legal

We have not made any allowances with respect to any existing or proposed local legislation relating to taxation on realization of the sale value of the subject property. VCIPL is not required to give testimony or to appear in court by reason of this appraisal report, with reference to the property in question, unless arrangement has been made thereof. Further, no legal advice on any aspects has been obtained for the purpose of this appraisal exercise

Property specific assumptions

Based on inputs received from the client and site visit conducted, we understand that the subject property is Residential Flat, admeasuring **RERA Carpet Area in Sq. Ft. = 448.00.**

ASSUMPTIONS, CAVEATS, LIMITATION AND DISCLAIMERS

1. We assume no responsibility for matters of legal nature affecting the property appraised or the title thereto, nor do we render our opinion as to the title, which is assumed to be good and marketable.

hink.Innovate.Create

- 2. The property is valued as though under responsible ownership.
- 3. It is assumed that the property is free of liens and encumbrances.
- 4. It is assumed that there are no hidden or unapparent conditions of the subsoil or structure that would render it more or less valuable. No responsibility is assumed for such conditions or for engineering that might be required to discover such factors.
- 5. There is no direct/ indirect interest in the property valued.
- 6. The rates for valuation of the property are in accordance with the Govt. approved rates and prevailing market rates.





(Annexure – II)

MODEL CODE OF CONDUCT FOR VALUERS

Integrity and Fairness

- 1. A valuer shall, in the conduct of his/its business, follow high standards of integrity and fairness in all his/its dealings with his/its clients and other valuers.
- 2. A valuer shall maintain integrity by being honest, straightforward, and forthright in all professional relationships.
- 3. A valuer shall endeavour to ensure that he/it provides true and adequate information and shall not misrepresent any facts or situations.
- 4. A valuer shall refrain from being involved in any action that would bring disrepute to the profession.
- 5. A valuer shall keep public interest foremost while delivering his services.

Professional Competence and Due Care

- 6. A valuer shall render at all times high standards of service, exercise due diligence, ensure proper care and exercise independent professional judgment.
- 7. A valuer shall carry out professional services in accordance with the relevant technical and professional standards that may be specified from time to time.
- 8. A valuer shall continuously maintain professional knowledge and skill to provide competent professional service based on up-to-date developments in practice, prevailing regulations / guidelines and techniques.
- 9. In the preparation of a valuation report, the valuer shall not disclaim liability for his/its expertise or deny his/its duty of care, except to the extent that the assumptions are based on statements of fact provided by the company or its auditors or consultants or information available in public domain and not generated by the valuer.
- 10. A valuer shall not carry out any instruction of the client insofar as they are incompatible with the requirements of integrity, objectivity and independence.
- 11. A valuer shall clearly state to his client the services that he would be competent to provide and the services for which he would be relying on other valuers or professionals or for which the client can have a separate arrangement with other valuers.

Independence and Disclosure of Interest

- 12. A valuer shall act with objectivity in his/its professional dealings by ensuring that his/its decisions are made without the presence of any bias, conflict of interest, coercion, or undue influence of any party, whether directly connected to the valuation assignment or not.
- 13. A valuer shall not take up an assignment if he/it or any of his/its relatives or associates is not independent in terms of association to the company.
- 14. A valuer shall maintain complete independence in his/its professional relationships and shall conduct the valuation independent of external influences.





- 15. A valuer shall wherever necessary disclose to the clients, possible sources of conflicts of duties and interests, while providing unbiased services.
- 16. A valuer shall not deal in securities of any subject company after any time when he/it first becomes aware of the possibility of his / its association with the valuation, and in accordance with the Securities and Exchange Board of India (Prohibition of Insider Trading)Regulations,2015 or till the time the valuation report becomes public, whichever is earlier.
- 17. A valuer shall not indulge in "mandate snatching" or offering "convenience valuations" in order to cater to a company or client's needs.
- 18. As an independent valuer, the valuer shall not charge success fee.
- 19. In any fairness opinion or independent expert opinion submitted by a valuer, if there has been a prior engagement in an unconnected transaction, the valuer shall declare the association with the company during the last five years.

Confidentiality

20. A valuer shall not use or divulge to other clients or any other party any confidential information about the subject company, which has come to his / its knowledge without proper and specific authority or unless there is a legal or professional right or duty to disclose.

Information Management

- 21. A valuer shall ensure that he/ it maintains written contemporaneous records for any decision taken, the reasons for taking the decision, and the information and evidence in support of such decision. This shall be maintained so as to sufficiently enable a reasonable person to take a view on the appropriateness of his /its decisions and actions.
- 22. A valuer shall appear, co-operate and be available for inspections and investigations carried out by the authority, any person authorised by the authority, the registered valuers organisation with which he/it is registered or any other statutory regulatory body.
- 23. A valuer shall provide all information and records as may be required by the authority, the Tribunal, Appellate Tribunal, the registered valuers organisation with which he/it is registered, or any other statutory regulatory body.
- 24. A valuer while respecting the confidentiality of information acquired during the course of performing professional services, shall maintain proper working papers for a period of three years or such longer period as required in its contract for a specific valuation, for production before a regulatory authority or for a peer review. In the event of a pending case before the Tribunal or Appellate Tribunal, the record shall be maintained till the disposal of the case.

Gifts and hospitality:

- 25. A valuer or his / its relative shall not accept gifts or hospitality which undermines or affects his independence as a valuer.
 - Explanation: For the purposes of this code the term 'relative' shall have the same meaning as defined in clause (77) of Section 2 of the Companies Act, 2013 (18 of 2013).
- 26. A valuer shall not offer gifts or hospitality or a financial or any other advantage to a public servant or any other person with a view to obtain or retain work for himself / itself, or to obtain or retain an advantage in the conduct of profession for himself / itself.





Remuneration and Costs.

- 27. A valuer shall provide services for remuneration which is charged in a transparent manner, is a reasonable reflection of the work necessarily and properly undertaken, and is not inconsistent with the applicable rules.
- 28. A valuer shall not accept any fees or charges other than those which are disclosed in a written contract with the person to whom he would be rendering service.

Occupation, employability and restrictions.

- 29. A valuer shall refrain from accepting too many assignments, if he/it is unlikely to be able to devote adequate time to each of his/ its assignments.
- 30. A valuer shall not conduct business which in the opinion of the authority or the registered valuer organisation discredits the profession.

Miscellaneous

- 31. A valuer shall refrain from undertaking to review the work of another valuer of the same client except under written orders from the bank or housing finance institutions and with knowledge of the concerned valuer.
- 32. A valuer shall follow this code as amended or revised from time to time.

For VASTUKALA CONSULTANTS (I) PVT. LTD.

Director

Auth. Sign.

Sharadkumar B. Chalikwar

Govt. Reg. Valuer Chartered Engineer (India)

Reg. No. (N) CCIT/1-14/52/2008-09 IN LINIOVATE. Create SBI Empanelment No.: SME/TCC/2021-22/85/13



